

GDOT PM	Kesha Wynn		
PI No.	0014082 Walton Cour	nty	
Analysis Locatio	ons: Sardis Road Conne	ctor from SR 60 to Sardis Ro	ad near Chestatee Road
Date: 5/15/23			
Agenda: Tree R	Removal Discussion		
Coordination Ty	,ne ∙ □Email	⊠Telenhone/MS Teams	□Physical Meeting

Team Members coordinated with (preload this chart with project team members)

	Name	Office
\boxtimes	Kesha Wynn	OPD – PM
	Merishia Robinson Coleman	OPD – DPM
\boxtimes	Stephen Montgomery	RDWY Design
\boxtimes	Lily Hardman	RDWY Design
\boxtimes	Gregory (Trent) Smallwood	ROW
\boxtimes	Draper Suttles	NEPA
\boxtimes	Annie Williams	ENV HIST
\boxtimes	Felicity Davis	MAINT (Landscape Architect)
\boxtimes	Dorian Owens	MAINT (Landscape Architect)
\boxtimes	Mayor Mark Moore	Mayor City of Walnut Grove
\boxtimes	Linda Pilgrim	Council Member (City of
		Walnut Grove)
\boxtimes	Erica Miles	Council Member (City of
		Walnut Grove)
\boxtimes	Stephanie Moncrief	Council Member (City of
		Walnut Grove)
\boxtimes	Sonya Cox	City of Walnut Grove



Meeting Minutes

Introductions

Roadway Design (Stephen Montgomery) shared an image:

- to discuss construction impacts that are sufficient to warrant tree removal at 1760 Hwy
 138 and at 2521 Hwy 81
- to identify the critical root zone to indicate where the impacts are.

Maintenance (Felicity Davis / Dorian Owens): shared correspondence from State Arborist (Richard Littleton) stating that one tree is showing considerable dieback and the other tree is a water oak that has bark issues around the trunk. Since there will be significant soil disturbance and potential limb removal around the water oak, it should be removed. There is a high potential for sizeable dying limbs falling on targets below. In conclusion, there are no viable reasons to retain either of these trees. Arborist have determined that the impacts of disturbing the root zone can result in the long-term validity of the tree structure.

Maintenance (Felicity Davis & Doran Owens): Maintenance is aware of the potential local community concerns of tree removal. There is a potential for replacement tree(s).

- City of Walnut Grove (Mayor Mark Moore & Stephanie Moncrief): Would like to get property owner's opinion of the tree removal and/or preservation. Mayor Moore requested a copy of the arborist report from Maintenance (Landscape Architect).
- City of Walnut Grove (Stephanie Moncrief / Erica Miles) recommends putting up a couple of more trees somewhere to replace the trees that are going to be removed.
- Maintenance (Felicity Davis) inquired about the flexibility in the locations for tree
 placements- is there a place on GDOT ROW safe to plant trees without disturbing
 utilities. Maintenance (Dorian Owens) recommends not planting trees under the utility
 lines.
- Roadway Design (Stephen Montgomery) will know the potential locations once utility locations are received.

The following questions were asked during the meeting and the following answers were provided post-meeting to be included in meeting minutes:

- Can the oak tree replacements be in the roundabout's landscaped central island? If not, is there anywhere within ROW for two oak tree replacements? According to district traffic operations, only tree species listed on RA-1 will be allowed in the central island. Any deviation from this must be approved by the landscaping office. Deviations from RA-1 could be an issue because there is the potential for: 1) the tree to fall in clear zone, 2) difficulties regarding trimming and maintenance due to access limitations, and 3) the sightline to be blocked if the tree gets too big. Other potential replanting locations within right-of-way will be determined once utilities are relocated.
- What information is need for retaining sections of tree(s) after removal? A note will be added on the construction plans (13 series) flagging which tree(s) need to be cut down and given to the respective property owner(s). An additional general note will be



added in the 4 series clarifying that the associated costs should be included with the bid price for Grading Complete. This response was coordinated with district construction.

Mayor Moore asked if a "Welcome to Walnut Grove" welcome sign could be place within the roundabout's landscaped central island.

- City of Walnut Grove (Mayor Moore): The city would like to utilize a small 4ft high marquee and plate as a welcome sign within the roundabout's landscaped central island.
- City of Walnut Grove (Erica Miles) recommended that the sign is in area outside of the roundabout central island for safety purposes in cases where people are drawn to taking photos. Maintenance (Dorian Owens) concurs with welcome signage to be in a safer area outside of the roundabout central island.
- Maintenance (Felicity Davis) state that if allowed, the sign would have to be within GDOT guidelines, and the city will be responsible for maintaining that area. A maintenance agreement will need to be in place between GDOT and the City of Walnut Grove.

Roadway Design (Stephen Montgomery) stated that the Magnolia tree at 2501 Hwy 81 will be removed (Janet Byrd – property owner); other tree on property just outside of ROW – will be evaluated to confirm – City of Walnut Grove (Mayor Moore) suggested that the magnolia tree be replaced. Roadway Design (Stephen Montgomery) stated that right-of-way (ROW) may have considered the magnolia tree in the ROW negotiations.

Roadway Design (Stephen Montgomery) confirmed that trees will be removed at the Stillwater Group & Gregg Williams property.

City of Walnut Grove (Stephanie Moncrief) asked about lighting and types of options (wants to see if the lights will be cohesive with their own lights under their existing grant(s) used for lighting. Roadway Design (Stephen Montgomery) stated that coordination with EMC has been done to determine lighting for the roundabout and that he will coordinate with Walton EMC to confirm (see highlighted section below).

The following question was asked during the meeting and the following answer was provided post-meeting to be included in meeting minutes:

Can decorative lighting poles be accommodated on the project? Walton EMC has a single (1) standard lighting pole that they use. Therefore, decorative pole designs will not be accommodated on the project. The standard pole detail that Walton EMC provided in their response is attached to the meeting minutes.

City of Walnut Grove (Erica Miles & Stephanie Moncrief) asked about school routes and operational impacts — Roadway Design (Stephen Montgomery) will coordinate with Construction & Traffic Ops to see if there are additional measures that can be put into place. City of Walnut Grove (Stephanie Moncrief) will coordinate with School System about impacts to bus routes during construction. City of Walnut Grove (Erica Miles) asked about detours for



school system. Roadway Design (Stephen Montgomery) confirmed that there will not be any detours (see highlighted section below).

The following question was asked during the meeting and the following answer was provided post-meeting to be included in meeting minutes:

To accommodate local school traffic, will special detours or traffic control coordination be provided during construction? Based on input from district construction, SP150.6 will be modified to specify allowable hours for lane closures on days when school is in session and on UGA football (home game) weekends. Beyond that, there isn't much that can be done as the contractor must get the project built. No official, long-term detours are being proposed for the project as there are no feasible routes.

City of Walnut Grove

- Stephanie Moncrief requested right-of-way (Trent Smallwood) contact information. OPD PM (Kesha Wynn will provide).
- Stephanie Moncrief inquired about locations of demolished buildings. Roadway Design (Stephen Montgomery) shared the imagery information identifying the proposed demolished buildings.
- Mayor Moore inquired about the wall and steps for the historic property at 2399 Leone Avenue (Serendipity). Roadway Design (Stephen Montgomery) confirmed that the wall will be replaced with decorative details but, the steps will have to be removed (no sidewalk – but wider shoulders will be put in along the right side of SR 81 to allow for bicycles).

The City of Walnut Grove has requested draft plans for reference.

Action Items: (Person Responsible & Due Date)

- ❖ Maintenance (Dorian Owens): Will send email from Arborist, Richard Littleton to the OPD PM (Kesha Wynn - received 5/15/23) and to the City of Walnut Grove.
- OPD (Kesha Wynn):
 - Meeting minutes will be sent out by the close of business on 5/16/23.
 - Send ROW contact information for Trent Smallwood to the City of Walnut Grove (Stephanie Moncrief) by 5/16/23.
 - Confirm if draft plans can be provided to the City of Walnut Grove and provide the city with a response by 5/19/23.



Budget vs. Actuals: FY 2023 - FY23 P&L Classes

July 2022 - June 2023

	TOTAL							
	ACTUAL	BUDGET	OVER BUDGET	% OF BUDGET				
Income								
31.1000 Property Taxes	270,839.61	210,000.00	60,839.61	128.97 %				
31.1310 Title Ad Valorem - TAVT	37,900.88	35,000.00	2,900.88	108.29 %				
31.1315 Motor Vehicle Tax	2,243.44	2,500.00	-256.56	89.74 %				
31.1340 Intangible Tax	6,232.44	6,000.00	232.44	103.87 %				
31.1600 Real Estate Transfer Tax	2,898.51	1,250.00	1,648.51	231.88 %				
31.1710 Franchise Tax - Electric	71,611.98	60,000.00	11,611.98	119.35 %				
31.1730 Franchise Tax - Gas	0.00	3,000.00	-3,000.00	0.00 %				
31.1750 Franchise Tax - Cable	8,934.71	9,000.00	-65.29	99.27 %				
31.1760 Franchise Tax - Telephone	1,235.55	2,500.00	-1,264.45	49.42 %				
31.3100 Local Option Sales Tax	249,421.17	220,000.00	29,421.17	113.37 %				
31.4200 Alcohol Excise Tax	71,162.70	80,000.00	-8,837.30	88.95 %				
31.6200 Insurance Premium Tax	110,376.86	105,000.00	5,376.86	105.12 %				
31.8000 Other Taxes		500.00	-500.00					
31.9000 Penalties and Interest on Delinquent Taxes	232.28		232.28					
32.1110 Alcohol Licenses - Beer	1,000.00	1,250.00	-250.00	80.00 %				
32.1120 Alcohol Licenses - Wine	1,000.00	1,000.00	0.00	100.00 %				
32.1130 Alcohol Licenses - Liquor	1,700.00	3,400.00	-1,700.00	50.00 %				
32.1200 Business License	12,552.50	10,000.00	2,552.50	125.53 %				
32.2200 Building Permits and Inspections	10,056.62	50,000.00	-39,943.38	20.11 %				
32.2990 Other Permits	2,325.00	500.00	1,825.00	465.00 %				
32.4000 Late Fees	550.00		550.00					
33.1000 Intergovernmental Revenue - Federal	18,985.68		18,985.68					
34.1100 Court Services	1.00		1.00					
34.7000 Recreation Income	2,930.00	5,000.00	-2,070.00	58.60 %				
34.9999 Other Charges	577.19	850.00	-272.81	67.90 %				
35.1000 Fines and Forfeitures	36,818.00	35,000.00	1,818.00	105.19 %				
35.1010 Fines and Forfeitures - Other	4,345.00		4,345.00					
35.1020 Court Fees - Other	9,953.50	1,500.00	8,453.50	663.57 %				
36.1000 Interest Revenue	339.52	500.00	-160.48	67.90 %				
37.1000 Contribution	660.00		660.00					
38.9999 Miscellaneous Revenue	3,828.19	1,000.00	2,828.19	382.82 %				
39.1100 Transfers from General Fund	172.69		172.69					
Total Income	\$940,885.02	\$844,750.00	\$96,135.02	111.38 %				
GROSS PROFIT	\$940,885.02	\$844,750.00	\$96,135.02	111.38 %				
Expenses								
51.1100 Salaries and Wages	164,576.06	196,900.00	-32,323.94	83.58 %				
51.2100 Group Insurance	8,796.00	21,000.00	-12,204.00	41.89 %				
51.2200 Payroll Taxes - Social Security	15,182.90	11,500.00	3,682.90	132.03 %				
51.2210 Payroll Taxes - Medicare	1,350.29	3,150.00	-1,799.71	42.87 %				
	,,5550	2,.20.03	.,	12.0. 70				



Budget vs. Actuals: FY 2023 - FY23 P&L Classes

July 2022 - June 2023

		T	OTAL	
	ACTUAL	BUDGET	OVER BUDGET	% OF BUDGET
51.2215 Payroll Taxes - Federal Unemployment	201.55	300.00	-98.45	67.18 %
51.2220 Payroll Taxes - State Unemployment		4,250.00	-4,250.00	
52.1100 Court Software	1,667.94	3,000.00	-1,332.06	55.60 %
52.1300 IT Services	9,608.43	10,000.00	-391.57	96.08 %
52.2110 Solid Waste Collection	66,680.40	85,000.00	-18,319.60	78.45 %
52.2200 Repairs and Maintenance	7,653.14	15,000.00	-7,346.86	51.02 %
52.2210 Repairs and Maintenance - Vehicles	2,817.46	15,000.00	-12,182.54	18.78 %
Code Officer	225.00		225.00	
Total 52.2210 Repairs and Maintenance - Vehicles	3,042.46	15,000.00	-11,957.54	20.28 %
52.2220 Repairs and Maintenance - Streets, Roads and Bridges	2,200.92	10,000.00	-7,799.08	22.01 %
52.2240 Professional Services	1,000.00	15,500.00	-14,500.00	6.45 %
52.2241 Professional Services - Engineering		90,000.00	-90,000.00	
52.2241 - Code Enforcement	12,230.00		12,230.00	
52.2241 - Engineering Services	23,283.85		23,283.85	
52.2241 - Inspections	13,582.50		13,582.50	
52.2241 - Storm Water	18,678.75		18,678.75	
52.2241 - Zoning Administration	16,160.87		16,160.87	
Total 52.2241 Professional Services - Engineering	83,935.97	90,000.00	-6,064.03	93.26 %
52.2242 Professional Services - Accounting	17,582.47	35,000.00	-17,417.53	50.24 %
52.2243 Professional Services - Legal	42,483.84	51,000.00	-8,516.16	83.30 %
52.2244 Professional Services - Security	8,883.87	2,000.00	6,883.87	444.19 %
52.2250 Facility and Grounds Maintenance	5,580.05	15,000.00	-9,419.95	37.20 %
52.2260 Liability Insurance		25,000.00	-25,000.00	
52.3000 Cleaning Services	225.00		225.00	
52.3200 Communications - Wireless Telephone	7,476.65	1,000.00	6,476.65	747.67 %
52.3300 Advertising	4,066.00	2,500.00	1,566.00	162.64 %
52.3500 Travel	1,210.20	1,500.00	-289.80	80.68 %
52.3600 Dues and fees	2,929.03	3,000.00	-70.97	97.63 %
52.3610 Bank Charges	453.56	750.00	-296.44	60.47 %
52.3700 Training and Education	7,835.88	20,000.00	-12,164.12	39.18 %
52.3850 Contract Labor	1,575.00	5,000.00	-3,425.00	31.50 %
52.3900 Other Expenses	3,558.44	3,500.00	58.44	101.67 %
53.1100 Cleaning Supplies	71.98	500.00	-428.02	14.40 %
53.1110 Office Supplies	5,441.30	3,600.00	1,841.30	151.15 %
53.1115 Pavilion Rental Expenses		650.00	-650.00	
53.1120 Postage	834.00	1,000.00	-166.00	83.40 %
53.1130 General Supplies - Other	1,728.57	3,000.00	-1,271.43	57.62 %
53.1140 Community Support/Events	5,168.57	5,000.00	168.57	103.37 %
53.1210 Utilities - Water	2,742.32	1,500.00	1,242.32	182.82 %
53.1220 Utilities - Gas	1,053.79	1,000.00	53.79	105.38 %



Budget vs. Actuals: FY 2023 - FY23 P&L Classes

July 2022 - June 2023

		Т	OTAL	
	ACTUAL	BUDGET	OVER BUDGET	% OF BUDGET
53.1230 Utilities - Electricity	37,559.98	35,000.00	2,559.98	107.31 %
53.1240 Utilities - Cable	9,695.74	13,300.00	-3,604.26	72.90 %
53.1270 Gas, Oil, Diesel	6,428.18	10,000.00	-3,571.82	64.28 %
53.1700 Other Supplies	1,342.89		1,342.89	
53.9999 Miscellaneous Expenditures	767.93	2,500.00	-1,732.07	30.72 %
54.1400 Capital outlay - Roads Streets and Bridges		13,000.00	-13,000.00	
54.2500 Equipment	65.98	3,500.00	-3,434.02	1.89 %
54.2600 New Construction		70,000.00	-70,000.00	
57.1000 Other Business Expenses	29.23	500.00	-470.77	5.85 %
57.3000 Library	60,000.00	60,000.00	0.00	100.00 %
57.3300 Peace Officer Annuity/Benefit Fund	2,328.13	2,500.00	-171.87	93.13 %
57.3320 Crime Lab Fees		50.00	-50.00	
57.3340 Drivers Ed/Training Fund		50.00	-50.00	
57.3370 Drug Abuse Treatment and Education	372.38	1,750.00	-1,377.62	21.28 %
57.3375 County Jail Fund	1,226.12	2,000.00	-773.88	61.31 %
57.3380 Peace Officer - Prosecutor's Fund		1,500.00	-1,500.00	
57.3385 Local Victim Assist. Fund	1,054.65	1,500.00	-445.35	70.31 %
57.3390 GA Crime Victims Assist. Program		500.00	-500.00	
57.3391 Peace Officer - Prosecution Indigent Fund		3,500.00	-3,500.00	
57.3392 Sheriff's Retirement Fund of GA	189.75	500.00	-310.25	37.95 %
57.3393 GSCCCA Payouts	5,177.67	6,000.00	-822.33	86.29 %
57.4000 Walton County Board of Commissioners	6,762.40		6,762.40	
58.1000 Debt Service - Principal	32,940.71	36,000.00	-3,059.29	91.50 %
Reimbursements	11,316.03		11,316.03	
Total Expenses	\$664,054.35	\$925,750.00	\$ -261,695.65	71.73 %
NET OPERATING INCOME	\$276,830.67	\$ -81,000.00	\$357,830.67	-341.77 %
Other Expenses				
61.3121 Transfer Out	20,000.00		20,000.00	
Total Other Expenses	\$20,000.00	\$0.00	\$20,000.00	0.00%
NET OTHER INCOME	\$ -20,000.00	\$0.00	\$ -20,000.00	0.00%
NET INCOME	\$256,830.67	\$ -81,000.00	\$337,830.67	-317.07 %

City of Walnut Grove Budget vs. Actuals: FY 2023 - FY23 P&L Classes July 2022 - June 2023

													July 202	2 - June 2023																
	1100 - LEGISLAT ACTUAL BUDGET OVER BU		1500 - ADMINISTRA ACTUAL BUDGET OVER BI	ATION BUDGET % OF BUDGET	2013 SPLOST ACTUAL BUDGET OVER BUDGET %	% OF BUDGET ACTUAL BUDGE	2019 SPLOST ET OVER BUDGET % OF		NICIPAL COURT OVER BUDGET % OF	BUDGET ACTUAL	4200 - PUBLIC W	VORKS R BUDGET % OF BUDGET		STEWATER TREATMENT	DF BUDGET ACTUAL	4500 - SOLID WASTE BUDGET OVER BUDGET %		PARKS & RECREATION GET OVER BUDGET %	6 OF BUDGET ACT	6500 - LIBRA	ARY R BUDGET % OF BUDGET	7450 - CO ACTUAL BUDGE	DE ENFORCEMENT		ADMIN (DELETED) T OVER BUDGET % OF	BUDGET ACTUAL BUDGE	NOT SPECIFIED		TOTAL TOVER BUDGET % (OF BUDGET
Income 31.1000 Property Taxes		 		1,839.61 128.97 %			22-2-13-06	_ = = = = =														- 32 32				-32%		\$270,839.61 \$210,000.0		128.97 %
31.1310 Title Ad Valorem - TAVT 31.1315 Motor Vehicle Tax			37,900.88 35,000.00 2,	2,900.88 108.29 % -256.56 89.74 %																								\$37,900.88 \$35,000.0 \$2,243.44 \$2,500.0	90 \$2,900.88	108.29 %
31.1340 Intangible Tax 31.1600 Real Estate Transfer Tax			6,232.44 6,000.00	232.44 103.87 % ,648.51 231.88 %																								\$6,232.44 \$6,000.0 \$2,898.51 \$1,250.0	00 \$232.44	103.87 % 231.88 %
31.1710 Franchise Tax - Electric 31.1730 Franchise Tax - Gas			71,611.98 60,000.00 11,	,611.98 119.35 % ,000.00 0.00 %																								\$2,696.51 \$1,250.0 \$71,611.98 \$60,000.0 \$0.00 \$3,000.0	00 \$11,611.98	
31.1750 Franchise Tax - Cable			8,934.71 9,000.00	-65.29 99.27 %																								\$8,934.71 \$9,000.0	00 \$ -65.29	99.27 %
31.1760 Franchise Tax - Telephone 31.3100 Local Option Sales Tax	21,784.62 21,	1,784.62	227,636.55 220,000.00 7,	,264.45 49.42 % 7,636.55 103.47 %																								\$1,235.55 \$2,500.0 \$249,421.17 \$220,000.0	00 \$29,421.17	49.42 % 113.37 %
31.4200 Alcohol Excise Tax 31.6200 Insurance Premium Tax				8,837.30 88.95 % 5,376.86 105.12 %																								\$71,162.70 \$80,000.0 \$110,376.86 \$105,000.0	90 \$5,376.86	88.95 % 105.12 %
31.8000 Other Taxes 31.9000 Penalties and Interest on Delinquent Taxes				-500.00 232.28																								\$0.00 \$500.0 \$232.28 \$0.0		0.00% 0.00%
32.1110 Alcohol Licenses - Beer 32.1120 Alcohol Licenses - Wine			1,000.00 1,250.00 - 1,000.00 1,000.00	-250.00 80.00 % 0.00 100.00 %																								\$1,000.00 \$1,250.0 \$1,000.00 \$1,000.0		80.00 % 100.00 %
32.1130 Alcohol Licenses - Liquor 32.1200 Business License			1,700.00 3,400.00 -1,	,700.00 50.00 % 2,552.50 125.53 %																				0.00	0.00			\$1,700.00 \$3,400.0 \$12,552.50 \$10,000.0	00 \$ -1,700.00	50.00 % 125.53 %
32.2200 Building Permits and Inspections 32.2990 Other Permits			10,056.62 50,000.00 -39,	0,943.38 20.11 % 140.00 128.00 %													1,685.00	1,685.00										\$10,056.62 \$50,000.0 \$2,325.00 \$500.0	00 \$ -39,943.38	20.11 % 465.00 %
32.4000 Late Fees 33.1000 Intergovernmental Revenue - Federal	18,985.68 18,	3,985.68		550.00													,,,,,,,,,,,,,,,,,,,,,,,,,,,,,,,,,,,,,,,	.,										\$550.00 \$0.0 \$18,985.68 \$0.0	\$550.00	0.00% 0.00%
33.7100 SPLOST Revenue 34.1100 Court Services	10,	,,000.00				289,588.65	289,588.65	1.00	1.00																			\$289,588.65 \$0.0 \$1.00 \$0.0	90 \$289,588.65	0.00% 0.00%
34.4255 Sewerage Charges 34.7000 Recreation Income								1.00	1.00				46,907.91	46,907.91			2 020 00 5 000	.00 -2,070.00	EQ CO 9/									\$46,907.91 \$0.0 \$2,930.00 \$5,000.0	90 \$46,907.91	0.00% 58.60 %
34.9999 Other Charges				577.19				850.00		0.00		0.00					2,930.00 3,000	-2,070.00	30.00 %									\$577.19 \$850.0	00 \$ -272.81	67.90 %
35.1000 Fines and Forfeitures 35.1010 Fines and Forfeitures - Other			240.00	240.00				36,578.00 35,000.00 4,345.00	4,345.00	104.51 %																		\$36,818.00 \$35,000.0 \$4,345.00 \$0.0 \$0.053.50 \$1.500.0	90 \$4,345.00	105.19 % 0.00%
35.1020 Court Fees - Other 36.1000 Interest Revenue				339.52				9,953.50 1,500.00 500.00		663.57 %			152.77	152.77												211.15	211.15	\$9,953.50 \$1,500.0 \$703.44 \$500.0	90 \$203.44	663.57 % 140.69 %
37.1000 Contribution 38.9999 Miscellaneous Revenue			2,868.19 2,	660.00 2,868.19						500.00		500.00	00.000				460.00 1,000	.00 -540.00	46.00 %									\$660.00 \$0.0 \$3,828.19 \$1,000.0	90 \$2,828.19	0.00% 382.82 %
39.1100 Transfers from General Fund Total Income	¥10,110.00 ¥0.00 ¥1.0,	0.00%		172.69 2,762.22 105.34 %	\$0.00 \$0.00 \$0.00	0.00 0.00% \$289,588.65 \$0. 0	0.00 .00 \$289,588.65	0.00% \$50,877.50 \$37,850.00	\$13,027.50	134.42 % \$500.00	\$0.00	\$500.00 0.00%	20,000.00 \$67,060.68 \$ 0	20,000.00 \$67,060.68	0.00% \$0.00	\$0.00 \$0.00	0.00% \$5,075.00 \$6,000	0.00 \$ -925.00	84.58 % \$	\$0.00 \$0.00	\$0.00 0.00%	\$0.00 \$0.0	90.00	0.00% \$0.00 \$0.00	0 \$0.00	0.00% \$211.15 \$0.0	00 \$211.15	\$20,172.69 \$0.0 0.00% \$1,297,745.50 \$844,750. 0	+,	0.00% 153.62 %
GROSS PROFIT Expenses	\$40,770.30 \$0.00 \$40,	0,770.30 0.00%	\$843,662.22 \$800,900.00 \$42,	2,762.22 105.34 %	\$0.00 \$0.00 \$0.00	0.00% \$289,588.65 \$0.0	.00 \$289,588.65	0.00% \$50,877.50 \$37,850.00	\$13,027.50	134.42 % \$500.00	\$0.00	\$500.00 0.00%	\$67,060.68 \$0	0.00 \$67,060.68	0.00% \$0.00	\$0.00 \$0.00	0.00% \$5,075.00 \$6,000	0.00 \$ -925.00	84.58 %	\$0.00 \$0.00	\$0.00 0.00%	\$0.00 \$0.0	00 \$0.00	0.00% \$0.00 \$0.00	0 \$0.00	0.00% \$211.15 \$0.0	00 \$211.15	0.00% \$1,297,745.50 \$844,750.0	00 \$452,995.50	153.62 %
51.1100 Salaries and Wages 51.2100 Group Insurance	5,800.00 8,400.00 -2,	2,600.00 69.05 %	, ,	3,297.47 83.88 % 396.00 104.71 %				614.23	614.23	88,959.30		-17,040.70 83.92 % -12,600.00														0.00	0.00	\$164,576.06 \$196,900.0 \$8,796.00 \$21,000.0		
51.2200 Group insurance 51.2200 Payroll Taxes - Social Security 51.2210 Payroll Taxes - Medicare		241.82 148.36 % -150.00	6,312.04 5,000.00 1,	,312.04 126.24 % -149.71 90.02 %						8,129.04	6,000.00	2,129.04 135.48 % -1,500.00														-0.02	-0.02	\$15,182.88 \$11,500.0 \$1,350.29 \$3,150.0	90 \$3,682.88	132.03 % 42.87 %
51.2215 Payroll Taxes - Medicare 51.2215 Payroll Taxes - Federal Unemployment 51.2220 Payroll Taxes - State Unemployment	100.00 -	-100.00 -100.00 -250.00	201.55 100.00	101.55 201.55 % 2,000.00							100.00	-1,500.00 -100.00 -2,000.00																\$1,350.29 \$3,150.0 \$201.55 \$300.0 \$0.00 \$4,250.0	00 \$ -98.45	67.18 %
52.1100 Court Software 52.1300 IT Services	250.00	-230.00						1,667.94 3,000.00	-1,332.06	55.60 %																		\$1,667.94 \$3,000.0 \$9,608.43 \$10,000.0	00 \$ -1,332.06	55.60 % 96.08 %
52.2110 Solid Waste Collection										6 600 41		-3,000.00 -3,377.59 66.22 %	E10.75	E10.75	66,680.40	85,000.00 -18,319.60	78.45 %		2	30.73	30.73							\$66,680.40 \$85,000.0 \$8,171.89 \$15,000.0	00 \$ -18,319.60	78.45 % 54.48 %
52.2200 Repairs and Maintenance 52.2210 Repairs and Maintenance - Vehicles			1,000.00 5,000.00 -4,	,000.00 20.00 %								-12,182.54 18.78 %	518.75	518.75					3	30.73	30.73							\$2,817.46 \$15,000.0	00 \$ -12,182.54	18.78 %
Code Officer Total 52.2210 Repairs and Maintenance - Vehicles												225.00 -11,957.54 20.28 %																\$225.00 \$0.0 \$3,042.46 \$15,000. 0	00 \$ -11,957.54	0.00% 20.28 %
52.2220 Repairs and Maintenance - Streets, Roads and Brido 52.2240 Professional Services	ges		1,000.00 15,000.00 -14,	250.38 -,000.00 6.67 %		83,558.54	83,558.54	500.00	-500.00	1,950.54		-8,049.46 19.51 %														555.00	555.00	\$86,314.46 \$10,000.0 \$1,000.00 \$15,500.0	00 \$ -14,500.00	6.45 %
52.2241 Professional Services - Engineering52.2241 - Code Enforcement				0,000.00							25,000.00 -	-25,000.00	4,430.00	4,430.00			10,000	-10,000.00				35,000.0 12,230.00	-35,000.00 12,230.00					\$4,430.00 \$90,000.0 \$12,230.00 \$0.0		4.92 % 0.00%
52.2241 - Engineering Services52.2241 - Inspections			13,582.50 13,	3,283.85 3,582.50		1,286.25	1,286.25						15,062.85	15,062.85														\$39,632.95 \$0.0 \$13,582.50 \$0.0	,	0.00% 0.00%
52.2241 - Storm Water 52.2241 - Zoning Administration				5,678.75 5,160.87																								\$18,678.75 \$0.0 \$16,160.87 \$0.0		0.00% 0.00%
Total 52.2241 Professional Services - Engineering 52.2242 Professional Services - Accounting			,	,705.97 358.53 % 7,417.53 50.24 %		1,286.25	1,286.25				25,000.00 -	-25,000.00	19,492.85	19,492.85			10,000	-10,000.00				12,230.00 35,000.0	-22,770.00	34.94 %				\$104,715.07 \$90,000. 0 \$17,582.47 \$35,000.0	, ,	116.35 % 50.24 %
52.2243 Professional Services - Legal 52.2244 Professional Services - Security			32,269.34 40,000.00 -7,	7,730.66 80.67 % 7,180.00 578.67 %				10,214.50 11,000.00	-785.50	92.86 % 203.87	500.00	-296.13 40.77 %	115.50	115.50														\$42,599.34 \$51,000.0 \$8,883.87 \$2,000.0	90 \$ -8,400.66	83.53 % 444.19 %
52.2250 Facility and Grounds Maintenance 52.2260 Liability Insurance			1,600.00 1,000.00	600.00 160.00 % 5,000.00								-5,519.95 41.90 %					2,500	-2,500.00		2,000.00	-2,000.00							\$5,580.05 \$15,000.0 \$0.00 \$25,000.0	00 \$ -9,419.95	
52.3000 Cleaning Services 52.3200 Communications - Wireless Telephone			225.00	225.00 5,196.45 1,139.29 %						1.780.20	500.00	1,280.20 356.04 %	290.00	290.00														\$225.00 \$0.0 \$7,766.65 \$1,000.0	90 \$225.00	0.00%
52.3500 Advertising 52.3500 Travel	50.00 1,000.00 -	-950.00 5.00 %	4,066.00 2,500.00 1,	,566.00 162.64 % 660.20 232.04 %						1,7.00.20	333.33	.,		255.05														\$4,066.00 \$2,500.0 \$1,210.20 \$1,500.0	90 \$1,566.00	162.64 % 80.68 %
52.3600 Dues and fees 52.3610 Bank Charges		2,000.00	2,929.03 1,000.00 1,	,929.03 292.90 % -296.44 60.47 %	39.47 39.47	259.66	259.66						250.48	250.48												413.86	413.86	\$2,929.03 \$3,000.0 \$1,417.03 \$750.0	00 \$ -70.97	97.63 %
52.3700 Training and Education 52.3850 Contract Labor	4,974.80 15,500.00 -10,	0,525.20 32.10 %	2,336.08 3,000.00 -	-663.92 77.87 % 6,425.00 31.50 %	39.47	253.00	259.00	525.00	525.00		1,500.00	-1,500.00	9,540.00	9,540.00												+ 10.00	410.00	\$7,835.88 \$20,000.0 \$11,115.00 \$5,000.0	00 \$ -12,164.12	39.18 %
52.3900 Other Expenses			2,255.97 1,000.00 1,	,255.97 225.60 %				2,500.00	-2,500.00	682.47 3.20	50.00	682.47 -46.80 6.40 %		<i>ᢒ</i> ,ᲔᠲU.UU			620.00	620.00										\$3,558.44 \$3,500.0	90 \$58.44	101.67 %
53.1100 Cleaning Supplies 53.1110 Office Supplies 53.1115 Pavilian Bontal Expenses				-381.22 15.28 % ,719.93 147.78 %						3.20		-46.80 6.40 %					121.37	121.37										\$71.98 \$500.0 \$5,441.30 \$3,600.0 \$0.00 \$650.0	00 \$1,841.30	
53.1115 Pavilion Rental Expenses 53.1120 Postage				-166.00 83.40 % 508.20 60.12 %						^		-500.00	0.70	2 =-				.00 -150.00										\$0.00 \$650.0 \$834.00 \$1,000.0	00 \$ -166.00	83.40 %
53.1130 General Supplies - Other 53.1140 Community Support/Events			1,391.22 1,000.00	-598.20 60.12 % 391.22 139.12 %							1,000.00	-173.23 82.68 %		9.72			3,777.35 4,000		94.43 %									\$1,738.29 \$3,000.0 \$5,168.57 \$5,000.0	90 \$168.57	57.94 % 103.37 %
53.1210 Utilities - Water 53.1220 Utilities - Gas			1,053.79 1,000.00	,828.02 465.60 % 53.79 105.38 %									868.33	868.33				.00 -250.00										\$3,610.65 \$1,500.0 \$1,053.79 \$1,000.0	00 \$53.79	105.38 %
53.1230 Utilities - Electricity 53.1240 Utilities - Cable				0,248.38 136.99 % 895.74 110.18 %							1,500.00	-1,500.00	13,230.46	13,230.46			381.90 5,000 2,500		7.64 %			500.0	-500.00					\$50,790.44 \$35,000.0 \$9,695.74 \$13,300.0	00 \$ -3,604.26	72.90 %
53.1270 Gas, Oil, Diesel 53.1700 Other Supplies			79.59	79.59						6,428.18 1,263.30		-3,571.82 64.28 % 1,263.30	443.31	443.31														\$6,428.18 \$10,000.0 \$1,786.20 \$0.0	90 \$1,786.20	0.00%
53.9999 Miscellaneous Expenditures 54.1400 Capital outlay - Roads Streets and Bridges				-245.45 75.46 %							13,000.00 -	-1,500.00 -13,000.00					13.38	13.38										\$767.93 \$2,500.0 \$0.00 \$13,000.0	00 \$ -13,000.00	30.72 % 0.00%
54.2500 Equipment 54.2600 New Construction				-500.00						65.98	3,000.00 70,000.00 -	-2,934.02 2.20 % -70,000.00																\$65.98 \$3,500.0 \$0.00 \$70,000.0	00 \$ -70,000.00	
57.1000 Other Business Expenses 57.3000 Library			29.23 500.00 -	-470.77 5.85 %															60,00	00.00 60,000.00	0.00 100.00 %							\$29.23 \$500.0 \$60,000.00 \$60,000.0	00 \$0.00	5.85 % 100.00 %
57.3300 Peace Officer Annuity/Benefit Fund 57.3320 Crime Lab Fees								2,328.13 2,500.00 50.00	-50.00	93.13 %																		\$2,328.13 \$2,500.0 \$0.00 \$50.0	00 \$ -50.00	0.00%
57.3340 Drivers Ed/Training Fund 57.3370 Drug Abuse Treatment and Education								50.00 372.38 1,750.00	-1,377.62	21.28 %																		\$0.00 \$50.0 \$372.38 \$1,750.0		0.00% 21.28 %
57.3375 County Jail Fund 57.3380 Peace Officer - Prosecutor's Fund								1,226.12 2,000.00 1,500.00		61.31 %																		\$1,226.12 \$2,000.0 \$0.00 \$1,500.0	00 \$ -773.88	61.31 % 0.00%
57.3385 Local Victim Assist. Fund 57.3390 GA Crime Victims Assist. Program								1,054.65 1,500.00 500.00	-445.35	70.31 %																		\$1,054.65 \$1,500.0 \$0.00 \$500.0	00 \$ -445.35	70.31 % 0.00%
57.3391 Peace Officer - Prosecution Indigent Fund 57.3392 Sheriff's Retirement Fund of GA								3,500.00 189.75 500.00	-3,500.00	37.95 %																		\$0.00 \$3,500.0 \$189.75 \$500.0	00 \$ -3,500.00	0.00% 37.95 %
57.3393 GSCCCA Payouts 57.4000 Walton County Board of Commissioners			6,762.40 6,	5,762.40				5,177.67 6,000.00																				\$5,177.67 \$6,000.0 \$6,762.40 \$0.0	00 \$ -822.33	86.29 %
58.1000 Debt Service - Principal 58.2000 Debt Service - Interest			,		13,929.32 13,929.32								17,411.65 24,000	.00 -6,588.35	72.55 %				32,94	40.71 36,000.00	-3,059.29 91.50 %							\$64,281.68 \$60,000.0 \$0.00 \$0.0	90 \$4,281.68	107.14 % 0.00%
61.1320 Transfers to 2013 SPLOST Reimbursements			5,542.07 5,	5,542.07				2,350.00	2,350.00	3,423.96		3,423.96	3,559.50	3,559.50														\$3,559.50 \$0.0 \$11,316.03 \$0.0	90 \$3,559.50	0.00% 0.00%
Total Expenses	+		\$319,265.79 \$308,100.00 \$11,	,165.79 103.62 %	\$13,968.79 \$0.00 \$13,968.79 \$ 12,068.70 \$0.00 \$ 13,068.79	, , , , , , , , , , , , , , , , , , , ,	.00 \$85,104.45	0.00% \$25,720.37 \$36,850.00	\$ -11,129.63	69.80 % \$130,705.73	\$309,500.00 \$ -1	178,794.27 42.23 %	\$65,730.55 \$24,000 \$1,330.13 \$.34,000	. ,	273.88 % \$66,680.40		78.45 % \$4,914.00 \$24,900	¥ 10,000100		, 400,000.00		\$12,230.00 \$35,500.0 \$.13,230.00 \$.35,500.0		34.45 % \$0.00 \$0.00	0 \$0.00	0.00% \$968.84 \$0.0	***************************************	0.00% \$829,826.98 \$949,750.0	00 \$ -119,923.02	87.37 %
NET OPERATING INCOME Other Income	\$29,203.68 \$ -27,900.00 \$57,	7,103.68 -104.67 %	\$31,	,596.43 106.41 %	ক - । ব, এ চষ. / 9 \$0.00 \$ -13,968.79	0.00% \$204,484.20 \$0.0	.00 \$204,484.20	U.UU% \$25,157.13 \$1,000.00	\$24,157.13 2,	,515.71 % \$ -130,205.73	\$ -309,500.00 \$1	179,294.27 42.07 %	\$1,330.13 \$ -24,000	0.00 \$25,330.13	-5.54 % \$ -66,680.40 \$	-85,000.00 \$18,319.60	78.45 % \$161.00 \$ -18,900	0.00 \$19,061.00	-∪.85 % \$ -92,97	71.44 \$ -98,000.00 \$	\$5,028.56 94.87 %	ъ-12,230.00 \$-35,500. 0	90 \$23,270.00	34.45 % \$0.00 \$0.00	∪ \$0.00	0.00% \$ -757.69 \$0.0	00 \$ -757.69	0.00% \$467,918.52 \$ -105,000.0	, ,	-445.64 %
39.1322 Transfer from Wastewater Fund Total Other Income	\$0.00 \$0.00	\$0.00 0.00%	\$0.00 \$0.00	\$0.00 0.00%	3,559.50 3,559.50 \$3,559.50 \$0.00 \$3,559.50	0.00% \$0.00 \$0.0	.00 \$0.00	0.00% \$0.00 \$0.00	\$0.00	0.00% \$0.00	\$0.00	\$0.00 0.00%	\$0.00 \$0	0.00 \$0.00	0.00% \$0.00	\$0.00 \$0.00	0.00% \$0.00 \$0	0.00 \$0.00	0.00% \$	\$0.00 \$0.00	\$0.00 0.00%	\$0.00 \$0.0	00 \$0.00	0.00% \$0.00 \$0.00	0 \$0.00	0.00% \$0.00 \$0.0	00 \$0.00	\$3,559.50 \$0.0 0.00% \$3,559.50 \$0. 0	. ,	0.00% 0.00%
Other Expenses 61.3121 Transfer Out			20,000.00 20,	0,000.00		0.00	0.00																					\$20,000.00 \$0.0	90 \$20,000.00	0.00%
Total Other Expenses NET OTHER INCOME	\$0.00 \$0.00 \$0.00 \$0.00	\$0.00 0.00% \$0.00 0.00%	\$20,000.00 \$0.00 \$20,	0,000.00 0.00% 0,000.00 0.00%	\$0.00 \$0.00 \$0.00 \$3,559.50 \$0.00 \$3,559.50	0.00% \$0.00 \$0.0 0.00% \$0.00 \$0.0	.00 \$0.00 .00 \$0.00	0.00% \$0.00 \$0.00 0.00% \$0.00 \$0.00	\$0.00 \$0.00	0.00% \$0.00 0.00% \$0.00	\$0.00 \$0.00	\$0.00 0.00% \$0.00 0.00%	\$0.00 \$0 \$0.00 \$0	0.00 \$0.00 0.00 \$0.00	0.00% \$0.00 0.00% \$0.00	\$0.00 \$0.00 \$0.00 \$0.00	0.00% \$0.00 \$0 0.00% \$0.00 \$0	0.00 \$0.00 0.00 \$0.00		\$0.00 \$0.00 \$0.00 \$0.00	\$0.00 0.00% \$0.00 0.00%	\$0.00 \$0.0 \$0.00 \$0.0	\$0.00 \$0.00	0.00% \$0.00 \$0.00 0.00% \$0.00 \$0.00	0 \$0.00 0 \$0.00	0.00% \$0.00 \$0.0 0.00% \$0.00 \$0.0	•	0.00% \$20,000.00 \$0.0 0.00% \$-16,440.50 \$0.0	90 \$20,000.00	0.00% 0.00%
NET INCOME	\$29,203.68 \$ -27,900.00 \$57,	7,103.68 -104.67 %	\$504,396.43 \$492,800.00 \$11,	,596.43 102.35 %	\$ -10,409.29 \$0.00 \$ -10,409.29	0.00% \$204,484.20 \$0	.00 \$204,484.20	0.00% \$25,157.13 \$1,000.00	\$24,157.13 2,	,515.71 % \$ -130,205.73	\$ -309,500.00 \$1	179,294.27 42.07 %	\$1,330.13 \$ -24,000	0.00 \$25,330.13	-5.54 % \$ -66,680.40 \$	-85,000.00 \$18,319.60	78.45 % \$161.00 \$ -18,900	0.00 \$19,061.00	-0.85 % \$ -92,97	71.44 \$ -98,000.00	\$5,028.56 94.87 %	\$ -12,230.00 \$ -35,500.0	00 \$23,270.00	34.45 % \$0.00 \$0.00	0 \$0.00	0.00% \$-757.69 \$0.0	·	0.00% \$451,478.02 \$-105,000.0	<u> </u>	-429.98 %

Balance Sheet

As of June 2, 2023

	TOTAL
ASSETS	
Current Assets	
Bank Accounts	
11.1100 Cash in Bank - General Fund	519,437.70
11.1101 Money Market - General Fund	621,477.22
11.1102 Cash in Bank - 2013 SPLOST	0.00
11.1103 Cash in Bank - 2019 SPLOST	487,993.58
11.1104 Cash in Bank - Sewer Operating Account	4,261.34
11.1105 Money Market - Sewer	1,265,081.27
11.1111 Cash in Bank - DDA	91,458.21
Total Bank Accounts	\$2,989,709.32



P23-032 - Walnut Grove Zoning Administration Services

City of Walnut Grove, Georgia

Detailed Breakdown for May 2023 Invoicing Period

TASK	TITLE	HOURS	COST
Answering general permitting questions; coordination with City staff on zoning/variance processes	Principal Planner	8.5	\$1,062.50
Highlands Driveway Variance; review of applications and coordination with developer	Principal Planner	3.0	\$375.00
Answering zoning questions regarding zoning and uses of properties in the City	Principal Planner	4.0	\$500.00
Building permit and business license application review	Principal Planner	10.0	\$1,250.00
Attended May 11, 2023 Council Meeting, including preparation time	Principal Planner	4.5	\$562.50
Attended May 25, 2023 Work Session Including preparation time	Principal Planner	7.0	\$875.00
Attended May 18, 2023 Planning Commission Meeting, including preparation time	Principal Planner	4.0	\$500.00
Various Text Amendments to the Zoning Ordinance; preparation of amendments and coordination with the City	Principal Planner	5.0	\$625.00
General planning discussions and coordination with the Mayor	Principal Planner	3.0	\$375.00
Updates to Official Zoning Map of Walnut Grove – map markup	Principal Planner	1.0	\$125.00
Updates to Official Zoning Map of Walnut Grove	CADD Designer	4.0	\$240.00
Subtotal Labor Cost		54.0	\$6,490.00
Plats and Prints			\$30.23
Totals			\$6,520.23

G:\DOCUMENT\23\P23-032 WALNUT GROVE ZONING ADMIN\INVOICING\billing detail May 2023.docx



400 Pike Blvd Lawrenceville, GA 30046 (770) 338-8000

> City of Walnut Grove Mayor Mark Moore 2581 Leone Ave Walnut Grove, GA 30052

Invoice number

69628

Date

05/31/2023

Project P23032 Walnut Grove - Zoning Administration Services

Bill thru May 31, 2023

Professional Services

Description		Total Billed	Prior Billed	Current Billed
ZONING ADMINISTATION		20,851.25	14,361.25	6,490.00
DIRECT EXPENSES		30.23	0.00	30.23
	Total	20,881.48	14,361.25	6,520.23
Zoning Administation				
		Hours	Rate	Billed Amount
CADD Designer		4.00	60.00	240.00
Principal Planner		50.00	125.00	6,250.00
	Phase subtot	al		6,490.00
Direct Expenses				
				Billed Amount
Plats and Prints				30.23
	Phase subtot	al	_	30.23
		, vi	Invoice total	6,520.23

Approved by:

POST AGENDA - BUSINESS ITEMS

AGENDA CITY OF WALNUT GROVE PLANNING COMMISSION MAY 18, 2023 7:00 P.M.

MUNICIPAL BUILDING - 1021 PARK ST.

	Charles to a		A COLUMN TO A COLU	
	CALL	TO	ODI	JED.
1.	CALL	. 10	UNI	ノヒハ

- 11. INVOCATION
- PLEDGE OF ALLEGIANCE III.
- IV. APPROVAL OF AGENDA
- V. **PUBLIC HEARINGS -**

CASE #WGRZ-23-02

PUBLIC HEARING -- KIPPY CLARK C/O J. ALEXANDER BROCK, APPLICANT; WILLIAM PAUL JONES, JR AND TOBEY L. JONES, OWNERS

PARCELS #WG010024 AND WG010025 - 1071/0 WALNUT GROVE PARKWAY

REQUEST IS TO REZONE 9.4 ACRES FROM AG TO PUD FOR A MIXED-USE DEVELOPMENT

ADJOURN HEARING DISCUSSION/DECISION TABLED TO JUNE 15TH - TRAFFIC STUDY REQUESTED; ALSO PLANNING COMM TO CHECK WITH CITY ATTORNEY ON PUD LIMITATIONS RELATED TO THE CURRENT REQUEST.

CASE #WGV-23-02

PUBLIC HEARING - APPLICANT: RELIANT HOMES, LLC; OWNER 81 INVESTMENT COMPANY, LLC

ADDRESS: OAK LANE/CANNON FARM ROAD

PARCEL #WG010265A00

VARIANCE REQUEST: VARIANCE FROM SECTION 501.6. (C) (2) OF THE WALNUT GROVE

LAND DEVELOPMENT ORDINANCE (CONNECITON TO PUBLIC SEWER)

ADJOURN HEARING

RECOMMENDED APPROVAL WITH CONDITIONS AS LISTED ON DISCUSSION/DECISION | APPLICANT'S PRESENTATION (ATTACHED).

PROPOSED AMENDMENTS TO THE 2012 ZONING ORDIANCE FOR THE CITY OF WALNUT GROVE RELATED TO ARTICLE IX (TABLE OF USES) RECOMMENDED APPROVAL AS PRESENTED

TEXT AMENDMENT TO ARTICLE 5 OF THE LAND DEVELOPMENT ORDINANCE TO AMEND THE DEFINITION OF AN "EQUIVALENT RESIDENTIAL UNIT" FROM 250 GPD FOR THE PURPOSE OF DETERMING DEMAND. RECOMMENDED APPROVAL AS PRESENTED

CALL TO ORDER - REGULAR MEETING

- APPROVAL OF MINUTES MEETING MARCH 16, MAY 1, AND MAY 10, 2023. VI.
- VII. PUBLIC COMMENT
- ZONING ADMINISTRATOR'S REPORT JOE WALTER VIII.

IX. OLD BUSINESS:

- A. CITY MASTER PLAN PROPOSAL REVIEW
- B. VISIONING COMMITTEE INITIAL MEETING

X. NEW BUSINESS

CASE #RZ-18-03 ENCLAVE AT DIAL FARM PUD (COMMERCIAL)
REQUEST TO APPROVE EXTERIOR ARCHITECTURAL EXTERIOR ELEVATIONS FOR PROPOSED
GAS STATION (COMPLY WITH ZONING CONDITION #7)

1091 HWY 138
PRESENTATION OF ELEVATIONS
DISCUSSION/DECISION

RECOMMENDED APPROVAL - APPLICANT TO PRESENT UPDATED RENDERING WITH LARGER WINDOWS.

- XI. DISCUSSION ITEMS:
- XII. COMMISSIONER'S COMMENTS
- XIII. ADJOURN



5/18/23 - PLANNING COMMISSION RECOMMENDED APPROVAL WITH APPLICANT'S CONDITIONS - SEE ATTACHED

Variance Report Case #WGV-23-02

Report by: Joe Walter, Zoning Administrator

Date: April 18, 2023

Hearing Date

Walnut Grove Planning Commission: April 20, 2023

Walnut Grove City Council: May 11, 2023 (tentative)

New Hearing Date May 18, 2023

General Information

Applicant: Reliant Homes, LLC

Owner: 81 Investment Company, LLC

Size: 170.63 acres

Location: Oak Street/Cannon Farm Road

Tax Parcel #WG010265A00

Existing Zoning: R-1

Proposed Development: 92 single family residential uses on individual septic systems

Requested Variance: Relief from the requirements of <u>Section 501.6.B</u> of the *Walnut Grove Land*

Development Ordinance.

Background

In 2021, the City of Walnut Grove amended the *Land Development Ordinance* to include several new sections related to the sewer system (Ordinance #2021-09, <u>Sections 501.6 through 501.9</u>). <u>Section 501.6.A</u> requires that new residential, commercial, industrial or other structures for human habitation must connect to the sewer system unless they are exempted by one of the criteria in <u>Section 501.6.B.</u> The City may grant an exemption permit from the public sewer system if two conditions are met:

- 1. The applicant provides evidence of an Approved Alternative Method for treatment of sewage; and
- 2. The structures(s) to be built are located farther away from a sewer main or the sewer plant than the distances listed in the Table in <u>Section 501.6.B</u> (Table attached as an exhibit).

The subject property was reviewed and approved for a single family subdivision in 2006, but I do want to point out that any approvals would have been granted under the previous *subdivision ordinance* and *1997 Zoning Ordinance* and that the plans have not been reviewed under the current *2007 Land Development Ordinance* and the *2012 Zoning Ordinance*. The applicant cannot complete the design plans for the property until this variance has been addressed because the sewage disposal method must be accounted for in the arrangement of streets, lots and utilities. No approvals will be given for any development on the site until all of the plans have been approved and all fees paid to the various agencies.

Applicant's Intent

The applicant is representing an LLC that owns a 170.63 acre tract located in Walnut Grove that has frontage on two public streets (Oak Lane and Cannon Farm Road/Old Hwy 81) and abuts the Walnut Grove Wastewater Treatment Facility. The subject property was previously submitted and approved for permitting as the Diamond Creek Subdivision in 2007, but was never developed. The applicant has approached the City about resubmitting the project for review and approval. In the course of the discussions, the applicant was made aware of the changes to the City's Land Development Ordinance regarding connecting to the sewer system. The Applicant has submitted an application to request relief

Reliant Homes, LLC Sewer Variance 4/18/2023 Page 2

from the requirements of <u>Section 501.6.B.</u> The subject property abuts the Walnut Grove Wastewater Treatment Facility; and, therefore would be required to connect to the sewer system.

<u>Section 501.6.C</u> provides two avenues to request a <u>variance</u> from the connection requirement; one (1), subdivide a property into nine or fewer lots of five acres or more, as was the case with the Highland Properties lots on Forrester Cemetery Road; or two (2), claim a "Substantial Hardship" by presenting clear and convincing evidence of meeting one of three criteria regarding sewer availability and costs, which will be outlined in the following section.

Variance Criteria

From Section 501.6 C. Variance From the Sewer Connection Requirement.

This mandatory connection requirement may be waived by official action of the Mayor and City Council of the City of Walnut Grove by the granting of a variance provided the applicant is able to meet all the following conditions:

- 1. When a property is a single lot or a parcel subdivided into nine (9) or fewer lots, a variance may be granted if the following criteria are followed:
 - a. The requirement to connect to the city sewer systems creates a substantial hardship on the applicant;
 - b. The applicant agrees to build residential homes which have a minimum of 3,000 square feet of heated floor space;
 - c. The applicant for a variance agrees to develop the property with lots of at least 5 acres of land per lot; and
 - d. The owner demonstrates that an Approved Alternative Method of sanitary sewage disposal is effective.
- 2. A variance may also be granted by the Mayor and City Council if the applicant is able to demonstrate a "Substantial Hardship". To prove a Substantial Hardship, the owner must demonstrate that the owner's property will support an Approved Alternative Method of sanitary sewage disposal. In addition to supporting an approved alternate method of sanitary sewage disposal, the owner must demonstrate by clear and convincing evidence one of the following:
 - a. The cost of constructing the sanitary sewer connection exceeds the average cost of a connection by a factor of 10 times, or
 - b. the City has no available sewer treatment capacity in the Walnut Grove sewer system,
 - c. or no available sewer taps which have not been pledged to binding reserve capacity agreements with other third parties.

If no sewer taps are available, no variance shall be granted to any applicant until the applicant has exercised all rights in any reserve sewer capacity or reserve sewer tap agreements with the City of Walnut Grove, Georgia.

Analysis of Variance Request

The applicant has submitted evidence in the attached application to demonstrate that they are of the opinion that they meet one or more of the criteria listed in the "Substantial Hardship" category. The applicant has submitted information from the Walton County Environmental Health Department

Reliant Homes, LLC Sewer Variance 4/18/2023 Page 3

indicating that the Approved Alternative Method of sanitary sewage disposal has been approved on the subject property in the past AND that the City does not have available sewer capacity (Criteria #2b from above). The letter from Walton County EHD is dated December 2, 2005 gave preliminary approval for the development with a number of lots needing additional study. However, this is typical for this type of development. There are several sets of correspondence presented between the applicant and the City regarding sewer capacity and the timing of the City's expansion of the system. In the application package, the applicant also included some additional information about budgeting and scheduling regarding the sewer system expansion.

The applicant has also made the case that to wait until the city has developed sufficient capacity would cause a significant delay in the development cycle, with a corresponding increase in the costs. The more expensive the lot development cost, the more expense the final product will be for future buyers. The applicant has also indicated that it would be in the City's best interest to save the sewer capacity for commercial development in the town center areas. The applicant's letter of intent contains more detail about the costs of development and waiting to develop.

Finally, the applicant discussed the practical difficulties of installing sewer on the property due to a pump station and force main being need to lift the sewage to the City's treatment facility, combined with the likelihood of rock in the area making sewage line installation more difficult (and more expensive). The layout of the property, with a creek bisecting the land does make it impossible to gravity flow sewage to the city's pump station. Although not mentioned in the application, sewered lots are usually much smaller than 40,000 square feet in size. To make the cost of development work with sewer, the property would have to be rezoned to a zoning district that would permit much smaller lot sizes and a higher density, which would introduce many more lots into the area and would have a significant impact on the adjacent roadways, school system, utilities, etc.

Conclusion

The applicant has stated their intent to develop the subject property into a residential subdivision with approximately 92 lots. The plans were previously approved in 2006 with individual septic tanks to treat sewage. Any approvals given in 2006/2007 are null and void and any development on this property would have to be reviewed and approved under the current City ordinances. One of those new ordinances indicates that development must connect to their sewage system if certain conditions exist and the subject property abuts the wastewater treatment facility, which triggers the connection requirement. The applicant did not elaborate on why they did not pursue obtaining a permit prior to the adoption of the new sewage connection requirements.

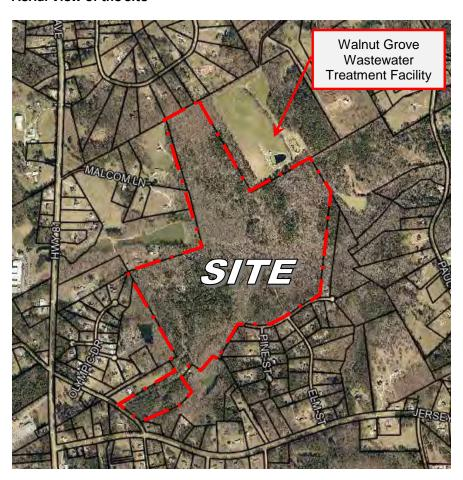
The City is in the process of expanding the sewer system and knows that more capacity is needed due to the anticipated demand in the Town Center area. There are plans being developed to expand beyond 0.1 MGD to 0.5 MGD, but time is needed to obtain permits and secure funding needed to construct the improvements. The applicant has submitted compelling information that a "Substantial Hardship" does exist, given the location of the property being below the elevation of the treatment facility and the length of time needed to wait upon sewer capacity.

Any variance approved on the subject property should include these conditions (Note - when Applicant is used, the term shall mean the current applicant or any successors in title):

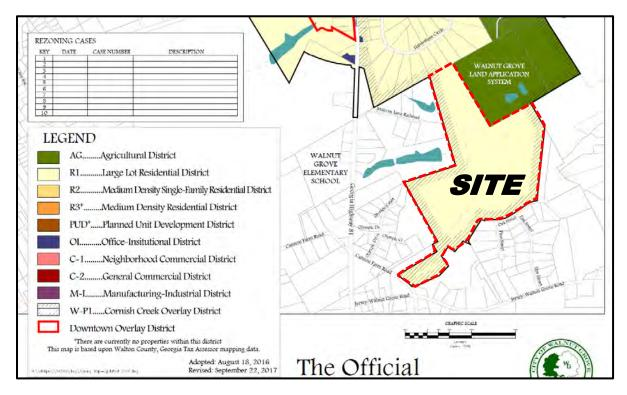
1. Applicant must submit all required subdivision development plans to the City of Walnut Grove and other agencies for approval within one (1) year of the date of approval of the variance.

- 2. Applicant's plans should include a transitional zoning buffer of 25 feet between any lots that abut the Walnut Grove Wastewater Treatment Facility. No land disturbance will be allowed in the 25 foot buffer except for perpendicular utility crossings as needed.
- 3. Any amenity area proposed for the subdivision must be built with the first phase of the development, if multiple phases are proposed.
- 4. Applicant must obtain approval from Walton County for access onto Cannon Farm Road/Old 81 and will fund any improvements required by the County to improve the roadway along the property frontage and to the intersection of Youth Jersey Road and/or Hwy 81.
- 5. Applicant shall dedicate a 25' wide utility easement to extend from the common property line with the Walnut Grove Wastewater Treatment Facility to the nearest public street within the development for future use. The location of the easement will be decided at the time of the submission of subdivision development (preliminary plans).
- 6. The submitted plans will include a 20' wide no access easement along all lots that abut Oak Lane.
- 7. Subdivision development plans must show compliance with the requirements of the Cornish Creek Watershed Protection Overlay District WP-1.

Aerial View of the Site



Excerpt from the Zoning Map



CASE #WGV-23-02 CONDITIONS AS RECOMMENDED BY PLANNING COMMISSION -SEE CASE REPORT FOR STAFF CONDITIONS.

CONDITIONS ACCEPTABLE TO APPLICANT

- Applicant agrees to Conditions 1, 2, 3, 6, and 7
- Applicant requests the following updates to Conditions 4 and 5
- Condition 4: clarify that the Applicant will fund, if necessary, the County ROW improvements (not GDOT improvements)
- mutually agreeable location. easement and the proposed location. Applicant is not opposed to granting an easement in a Condition 5: Applicant would like further clarification on the purpose of the 25-foot sewer



5/18/23 - PLANNING COMMISSION RECOMMENDED APPROVAL AS PRESENTED

April 17, 2023

Walnut Grove Planning Commission c/o Mr. Don Cannon, Chairman 2581 Leone Avenue Walnut Grove, Ga 30052

Re: Proposed Amendments to the 2012 Zoning Ordinance for the City of Walnut Grove related to Article IX (Table of Uses)

Commission Members:

At the last Planning Commission meeting, one of the action items for me to prepare was a text amendment to the Zoning Ordinance that addressed the Bed and Breakfast Use and the allowable zoning districts. The City has received a Business License application for a bed and breakfast use for a property in the AG district. Currently, Bed and Breakfast Uses are not permitted in the AG zoning district per Article IX (Table of Permitted and Conditional Uses). I have included a snippet from the Table of Permitted and Conditional Uses below:

Uses	Supl. Use Stds.	AG	쪼	R2	R3	0	ō	C-2	M-1
	C	omm	ercial	and R	etail U	Ises			
Automobile Brokerage	Y		1					C*	P*
Automobile Customization, Modification and Rebuilding								C*	P*
Automobile Parts Store (with Installation)			Щ	I				Р	Р
Automobile Parts Store (without Installation)								Р	Р
Automobile Repair Shop, Lubrication and Tire Store							C*	P*	P*
Automobile Sales and Related Service				I				P*	P*
Accessory Uses and Structures		Α	Α	Α	Α	Α	Α	Α	Α
Bed and Breakfast Inn	Y				C	С	C	P	
Bicycle Shop								Р	

Based upon the discussion at the previous meeting, and based upon a recent meeting with Chairman Cannon and Mayor Moore, I am presenting several changes to <u>Article IX</u> for your consideration:

Note: **Bold, highlighted** text indicates proposed additions to the text. Strikethrough text indicates proposed text to be deleted from the Ordinance.

1. Changes to the <u>Commercial and Retail Uses</u> portion of the <u>Table of Permitted and Conditional</u> Uses relating to Bed and Breakfast Inns:

Uses	Supl. Use Stds.	AG	R1	R2	R3	01	C-1	C-2	M-1	
Commercial and Retail Uses										
Bed and Breakfast Inn	Υ	P			C	С	С	Р		

This proposed change would permit Bed and Breakfast Inns as a use by right in the AG district if the use/parcel can meet the supplemental standards. The change would also remove Bed and Breakfast Inns as a Conditional Use from the R3 district, with the reasoning that the only R-3 zoned parcels in the City would not meet the supplemental.

2. Several Housekeeping changes to correct the terminology in <u>Article IX</u> relating to Conditional Uses (i.e., the term <u>Special Use</u> is used incorrectly; it should be <u>Conditional Use</u>).

Wherever the term "Special" is listed in relation to a use required and additional zoning review, the term shall be changed to "Conditional" to more accurately reflect the correct terms.

These amendments will be discussed in a public hearing setting and formally recommended to the City Council at your May 18, 2023 meeting. Please let me know if you have any questions. Sincerely,

Joe Walter

Zoning Administrator



5/18/23 - PLANNING COMMISSION RECOMMENDED APPROVAL AS PRESENTED

April 17, 2023

Walnut Grove Planning Commission c/o Mr. Don Cannon, Chairman 2581 Leone Avenue Walnut Grove, Ga 30052

Re: Proposed Amendments to the 2007 Comprehensive Land Development Ordinance for the City of Walnut Grove related to Section 501.8 (Sewer Use Ordinance).

Chairman Cannon and Commission Members:

The Mayor has requested that the City Council consider an amendment to <u>Section 501.8 (Sewer Use Ordinance) Section I Definitions</u> – Definition (T) "Equivalent Residential Unit (ERU)," contained in the *Land Development Ordinance for the City of Walnut Grove*. The proposed amendment is listed below:

Note: **Bold, highlighted** text indicates proposed additions to the text. Strikethrough text indicates proposed text to be deleted from the Ordinance.

(T) "Equivalent Residential Unit (ERU)" shall mean a volume of water equal to the average daily usage of a typical single family residence of 250 210 gallons.

The request to lower the ERU calculation would free up additional residential sewer connections and allow additional customers to be connected to the City's system. The proposed ERU of 210 gallons (per day) is greater than the average residential daily flow at the City's wastewater treatment facility. More information will be provided ahead of the meeting regarding the reasoning behind the request and other technical data.

This amendment will be discussed in a public hearing setting and formally recommended to the City Council at your May 18, 2023 meeting. Please let me know if you have any questions. Sincerely,

Joe Walter

Zoning Administrator



5/18/23 - PLANNING COMMISSION RECOMMENDED APPROVAL WITH UPDATED RENDERING SHOWING MORE GLASS.

April 20, 2023

Walnut Grove Planning Commission 1121 Park Street Loganville GA 30052

Re: Architectural Elevation of Commercial Exterior – Condition #7 of RZ-18-03

Members:

The attached information from Sawtooth Construction has been submitted for Planning Commission and Council review to satisfy Condition #7 of #RZ-18-03 (Enclave PUD Commercial Acreage).

Sincerely,

Joe Walter

Zoning Administrator

Attachments: Information from Sawtooth Construction

#RZ-18-03 Rezoning Conditions



EXTERIOR ELEVATION OF WALNUT GROVE GAS STATION - MAYOR AND COUNCIL APPROVAL NEEDED TO SATISFY CONDITION #7 OF ZONING #RZ-18-03

Variance Application Pursuant to Ordinance 2021-09, Section 501.6 (C) (2)

Applicant: Reliant Homes GA, LLC

Table of Contents:

1. Forms

- o Variance Application Form with supplemental information
- Conflict of Interest Cert/Campaign Contribution Forms
- Verification of Paid Property Tax Form
- 2. Legal Description
- 3. Boundary Survey
- 4. Site Plan
- 5. Letter of Intent with Exhibits
 - o A: Approved Site Plan
 - o B: EPD Permit list
 - o C: November 16, 2022 Email from Mark Moore to Ned Butler
 - o D: January 17, 2023 Email from Mark Moore to Ned Butler
 - o E: 2023 City Budget
 - o F: 2005 and 2022 Soil Reports
 - G: December 2, 2005 Preliminary Approval letter from Walton County Enviro Health Dept
 - o H: Representative Septic Lot Plan

1. Forms

- a. Variance Application
- b. Conflict of Interest/Campaign Contribution Form
- c. Verification of Property Tax Payment Form

[x] CONTRACT PURCHASER

VARIANCE APPLICATION

(USE THIS APPLICATION.) A VARIANCE APPLICATION FROM A CONDITION OF ZONING CANNOT BE ACCEPTED.

APPLICANT INFORMATION	PROPERTY OWNER INFORMATION				
NAME: Reliant Homes GA, LLC	NAME: 81 Investment Company, LLC				
ADDRESS: PO Box 2655	ADDRESS: PO Box 2655				
CTTY: Loganville	CTTY: Loganville				
STATE: GA ZIP: 30052	STATE: GA ZIP: 30052				
PHONE: 678-373-0536	PHONE: 678-373-0536				
CONTACT PERSON: Ned Butler	PHONE: 678-373-0536				
APPLICANT'S E-MAIL: nbutler@relianthome	s.com				

APPLICANT IS THE:

BUILDING OR DEVELOPMENT PERMIT NO .:

[] PROPERTY OWNER

[] OWNER'S AGENT

ZONING DISTRICT(S): R1

PARCEL ID NUMBER: WG010	0265A00 -	ACREAGE: 170.63
ADDRESS OF PROPERTY:	Dak Lane	
SUBDIVISION OR PROJECT NAME:	Diamond Creek	200 & 201, LOT & BLOCK: 4th District
PROPOSED DEVELOPMENT: 9	2 Lot residential sin	ngle family residential
VARIANCE REQUESTED We are	e requesting a variance	ce to not tie into the Walnut
		not haveing sewer capcity to
service the proposed s	subdivision. See attach	ned supplemental information.
		SCHOOL STATE
SALUE E BERN SALAN E RENNOLLES		
PLEASE ATTACH A LETTER OF INT THIS VARIANCE.	ENT EXPLAINING THE PROPOSI	ED USE AND JUSTIFICATION OR HARDSHIP FO
CASE:		
DATE RE	CEIVED:	<i>(§</i>

VARIANCE APPLICANT'S DEMONSTRATION STANDARDS GOVERNING THE MAYOR AND COUNCIL'S POWERS & DUTIES

PURSUANT TO SECTION 1501 OF THE CITY OF WALNUT GROVE ZONING ORDINANCE, IN ORDER TO AUTHORIZE AN APPEAL OF THE ZONING ORDINANCE, THE CIY COUNCIL FINDS THAT A VARIANCE SHALL NOT BE CONTRARY TO THE PUBLIC INTEREST WHERE, OWING TO SPECIAL CONDITIONS, A LITERAL ENFORCEMENT OF THE PROVISIONS OF THIS ORDINANCE WOULD RESULT IN SUBSTANIAL AND UNNECESSARY HARDSHIP. A VARIANCE FROM THE TERMS OF THE ZONING ORDINANCE SHALL NOT BE GRANTED BY THE ZONING BOARD OF APPEALS UNLESS A WRITTEN APPLICATION FOR A VARIANCE IS SUBMITTED DEMONSTRATING THE FOLLOWING:

(PLEASE RESPOND TO THE FOLLOWING STANDARDS IN THE SPACE PROVIDED OR USE AN ATTACHMENT AS NECESSARY.)

(A) THERE ARE EXTRAORDINARY AND EXCEPTIONAL CONDITIONS OF THE PROPERTY IN QUESTION BECAUSE OF ITS SIZE, SHAPE OR TOPOGRAPHY:

The property is a large tract that can provide a large number of lots but the city does not have existing sewer capacity to service a development of this size. See attached supplemental information

1	B	SUCH	CONDITIONS	ARE	PECULIAR	TO	THIS	PROP	ERTY:
٩						-			

The property adjoins the city.s property that contains the sewer treatment plant and spray fields. See attached supplemental information

(C) THE APPLICATION OF THE ORDINANCE TO THIS PROPERTY WOULD CREATE AN UNNECESSARY HARDSHIP

The city of Walnut Grove does not currently have enough residential sewer taps to provide sewer service for the project See attached supplemental information

(D) SUCH CONDITIONS ARE NOT THE RESULT OF ANY ACTIONS OF THE PROPERTY OWNER:

The city of Walnut Grove controls sewer capacity and does not have enough capacity to service the proposed development. See attached supplemental information

(E) A VARIANCE, IF GRANTED, WOULD NOT CAUSE SUBSTANTIAL DETRIMENT TO THE PUBLIC GOOD NOR IMPAIR THE PURPOSES OR INTENT OF THIS ORDINANCE:

A variance would not cause a detriment as it would not require the sewer system to be expanded, and also require builder to have larger lot sizes

(F) THE ZONING PROPOSAL IS CONSISTENT WITH CONSTRUCTION AND DESIGN STANDARDS AND CRITERIA ADOPTED BY CITY:

The zoning of the property is zoned residential which meets the future land use map adopted by the City of Walnut Grove.

(G) THE VARIANCE IS NOT A REQUEST TO PERMIT A USE OF LAND, BUILDINGS, OR STRUCTURES WHICH IS NOT PERMITTED BY RIGHT OR BY CONDITIONAL USE IN THE DISTRICT:

ıl

This variance is to allow the			
by riggt in the district withou	ut waiting o	on a sewer expans	sion. See attached supplementa
W Story	V	PENA PENA	information
Signature of Owner	-u	CHAPENA "	2
81 Investment Company, LLC Ned Butler VP	Notary		SININI
Owner W Steve		S S STARY S	5
Signature of Applicant	Date	7275/2009	
Reliant Homes GA, LLC Ned Butler VP		CTOBER	. III
Owner	Seal	COUN IN	The to the
Date		"Illimination	

Supplemental responses for Variance Application Form

Page 5 if Variance Application

Variance Requested: Specifically, Applicant is requesting that the City grant it a variance pursuant to City of Walnut Grove Comprehensive Land Development Ordinance (the "Ordinance"), Section 501.6 (c) to allow it to use individual septic systems on a 92-large lot development which was previously approved by the City in 2006. The detailed justification for this request is in the Letter of Intent included with this application.

Page 6 of Variance Application

- A: The proposed development has lot sizes ranging from 1 acre to 3.6 acres which meets the State and Walton County Department of Health's requirements for a septic lot. The development was approved by the City in 2006 as proposed. The City does not have adequate sewer capacity to support the development. While the planning, funding, permitting and construction of a sewer plant expansion is prophesized by the City, the timeline is uncertain and is completely outside of Applicant's control. This variance is necessary for Applicant to use its property as it is zoned. Please see the Letter of Intent for additional information.
- B: The property is also at a higher elevation than the sewer plant which would require pump stations if sewer were available. The condition which is peculiar to this property is that sewer capacity is not available to service the 92-lots Applicant has planned for the development. This large-lot subdivision meets the requirements for septic systems under the State, County and City requirements. Please see the Letter of Intent for additional information.
- C: Applicant cannot use its property as zoned despite meeting the State, County and City requirements for per lot septic systems which prohibition on the use of its property as zoned is an unnecessary hardship which could be alleviated by granting this variance. The City does not have adequate sewer capacity to serve the 92-acre lot development. The timing of a sewer expansion is uncertain at best and Applicant has absolutely no control of if or when the expansion occurs. Please see the Letter of Intent for additional information.
- D: Applicant has no control over the City's permitting, planning, funding or construction of sewer capacity. Applicant does not have any reserved sewer taps. Applicant's development plans for a large-lot subdivision meet the State, County and City requirements for a per lot septic system. Please see the Letter of Intent for additional information.

- E: Additionally, the development will generate tax revenues for the City and the residents will help increase the demand for commercial development within the downtown area which will attract new businesses and help meet the City's goals for developing the downtown. The City will also not have to expend funds and time to plan, permit, design, fund and construct additional sewer capacity. Please see the Letter of Intent for additional information.
- F: The property is already properly zoned for a residential development and will be consistent with construction and design standards and criteria adopted by the City as of the date hereof. Please see the Letter of Intent for additional information.
- G: The variance does not relate to the use of the property. The property is zoned residential which is consistent with the proposed use. The variance request is to allow Applicant to proceed with its development with per lot septic systems given the City's inability to provide sewer capacity to service 92-lots. Please see the Letter of Intent for additional information.

Rezoning Application Date: March 13, 2018 Page 13

CONFLICT OF INTEREST CERTIFICATION FOR REZONINGS

THE UNDERSIGNED BELOW, MAKING APPLICATION FOR REZONING, HAS COMPLIED WITH THE OFFICIAL CODE OF GEORGIA SECTION 36-67A-1, ET. SEQ. CONFLICT OF INTEREST IN ZONING ACTIONS. AND HAS SUBMITTED OR ATTACHED THE REQUIRED INFORMATION ON THE FORMS PROVIDED.

100	2-14-23	Ned But	ler,	Vice Presi	ldent
SIGNATURE OF APPLICANT	DATE	TYPE OR PRINT	NAME A	ND TITLE	
CX NB	2-14-23	Andrea	Gray,	Attorney	at Law
SIGNATURE OF APPLICANT'S ATTORNEY OR REPRESENTATIVE	DATE 2/14/23	TYPE OR PRINT			LANORUM
HAVE YOU, WITHIN THE TWO YEAR CAMPAIGN CONTRIBUTIONS AGGRE	GATING \$250.00 (PRECEDING TO	HE FILING		
AND/OR PLANNING COMMISSION ME	No	Y OF WALNUT (GROVE?	D)	
IF THE ANSWER IS YES, PLEASE COMP		R NAME			
NAME AND OFFICAL POSITION OF GOVERNMENT OFFICAL	(LIST ALL WHICE	BUTIONS H AGGREGATE T R MORE)	O DA	ATE CONTRIBUTI (WITHIN LAST)	
ATTACH ADDITIONAL SHEETS IF NECES	SSARY TO DISCLOSI	OR DESCRIBE	ALL CONTR	RIBUTIONS.	
CASE:					
DATE RECEIVED:					

City of Walnut Grove Rezoning Application Date: March 13, 2018 Page 14

VERIFICATION OF CURRENT PAID PROPERTY TAXES FOR REZONING

THE UNDERSIGNED BELOW IS AUTHORIZED TO MAKE THIS APPICATION. THE UNDERSIGNED CERTIFIES THAT ALL WALNUT GROVE CITY AND COUNTY PROPERTY TAXES BILLED TO DATE FOR THE PARCEL LISTED BELOW HAVE BEEN PAID IN FULL TO THE TAX COMMISSIONER OF WALTON COUNTY, GEORGIA. IN NO CASE SHALL AN APPLICATION OR REAPPLICATION FOR REZONING BE PROCESSED WITHOUT SUCH PROPERTY VERIFICATION.

NOTE: A SEPARATE VERIFICATION FORM MUST BE COMPLETED FOR EACH TAX PARCEL INCLUDED IN THE REZONING REQUEST.

PARCEL ID. NUMBER:			
(MAP REFERENCE NUMBER)	DISTRICT	LAND LOT	PARCEL
MISA		2-14-20	123
SIGNATURE OF APPLICANT		DATE	
Ned Butler, Vice Pr	resident		
TYPE OR PRINT NAME AND TITLE			
	TAX COMMISSIONERS	USE ONLY	
PAYMENT OF ALL PROPERTY TAXES B PAID CURRENT AND CONFIRMED BY	HILLED TO DATE FOR THE AB THE SIGNATURE BELOW.	OVE REFERENCED PARCEL	HAVE BEEN VERIFIED AS
Name Brigh		TAX COMMISS	rocker
,		THE	
2/14/2023 DATE			
A.			
CASE:			
DATE RECEIVED:			

2022 Property Tax Statement

Tax Commissioner 303 South Hammond Drive STE 100 Walton County Government Building Monroe, Georgia 30655

Ph: 770-266-1736, Fax: 770-267-1416

81 INVESTMENT COMPANY LL P O B OX 2655 LOGANVILLE, GA 30052

RETURN THIS PORTION WITH PAYMENT

(Interest will be added per month if not paid by due date)

Bill No.	Due Date	Current Due	Prior Payment	Back Taxes	*Total Due*
2022-251	11/15/2022	\$0.00	\$17698.19	\$0.00	Paid 11/07/2022

Map: WG010-00000-265-A00

Location: OAK LN Account No: 003765 010

The Tax Commissioner is the tax collector and is not responsible for values nor for rates. If you feel the assessed fair market value of your property is incorrect, please contact the Tax Assessors office at 770-267-1352.

Payments made after the due date are subject to interest and penalties governed by Georgia Code. State law requires all tax bills to be mailed to owner of record on January 1st. If property has been sold, please contact our office.

Tax Commissioner 303 South Hammond Drive STE 100 Walton County Government Building Monroe, Georgia 30655

Ph: 770-266-1736, Fax: 770-267-1416



Tax Payer: 81 INVESTMENT COMPANY LL Map Code: WG010-00000-265-A00 Real

Description: 170.63AC Location: OAK LN Bill No: 2022-251

Bullding Value	Land Value	Acres	Fair Mar	ket Value	Due Date	Billing Da	170	ent Good rough	Exemptions
0.00	0.00	170.630	\$1,201	,800.00	11/15/202	2 09/07/202	2		
Entity	,	djusted FMV A	Net Assessment	Exemption	Taxabl Value	e Millage Rate	Gross Tax	Credit	Net Tax
CITY TAX		\$0	\$480,720		0 \$480,72	0 0.005197	\$2,498.30	\$0.00	\$2,498.30
COUNTY		\$0	\$480,720		0 \$480,72	0 0.010413	\$6,445.50	-\$1,439.76	\$5,005.74
FIRE DIST		\$0	\$480,720		0 \$480,72	0 0.001335	\$641.76	\$0.00	\$641.76
SCH BOND		\$0	\$480,720		0 \$480,72	0 0.002134	\$1,025.86	\$0.00	\$1,025.86
SCHOOL		\$0	\$480,720		0 \$480,72	0 0.017737	\$8,526.53	\$0.00	\$8,526.53
STR LGHT		\$0	\$0		0 \$	0 60.000000	\$0.00	\$0.00	\$0.00
TOTALS						0.036816	\$19,137.95	-\$1,439.76	\$17,698.19

State law requires all tax bills to be mailed to the owner of record on January 1st. If property has been sold, please contact our office.

This bill is not sent to your mortgage company. If you have an escrow account, please forward a copy of this bill to your mortgage company. We encourage you to pay by mail or on our website at www.waltoncountypay.com

Certain persons are eligible for certain homestead exemptions from ad valorem taxation. In addition, certain elderly persons are entitled to additional homestead exemptions. Applications must be filed by April 1st.

For eligibility requirements regarding exemptions or questions about your value, contact the Tax Assessors office at 770-267-1352.

Current Due	\$17,698.19
Penalty	\$0.00
Interest	\$0.00
Other Fees	\$0.00
Previous Payments	\$17,698.19
Back Taxes	\$0.00
Total Due	\$0.00
Paid Date	11/07/2022

Printed: 02/14/2023 14:46:24 PM



Official Tax Receipt Walton County, GA 303 S. Hammond Dr, Suite 100 Monroe, 30655 —Online Receipt--

Phone: 770-266-1736

Trans No	Map Code	Property ID & District Description	Original Due	Interest & Penalty	Amount Due	Amount Paid	Transaction Balance
2022-251	WG010- 00000-265- A00	170.63AC	\$17,698.19	\$0.00 Fees: \$0.00	\$0.00	\$17,698.19	\$0.00
		Totals:	\$17,698.19	\$0.00	\$0.00	\$17,698.19	\$0.00

Paid Date: 11/07/2022

Charge Amount: \$17,698.19

81 INVESTMENT COMPANY LL P O B OX 2655 LOGANVILLE, GA 30052



Scan this code with your mobile phone to view this bill

2. Legal Description

Exhibit "A"

Lenal Description

TRACT ONB (Gerald B. Smith Tract)

All that tracts percel of land tying and being in Land Lots 200 and 201 and Georgia Military District Broken Arrow 416 of Walton County, Georgia, being 115,403 acres, as shown according to the plat of survey prepared for BOMAC INVESTMENTS, LLC. by Apalechec Land Surveying, Inc. on May 17,

TO FIND THE TRUE PLACE OR POINT OF DEGINNING, begin at a point common to Land Lots 172, 173, 200 & 201; run thence slong the land for line common to Lend Lots 173 and 200 North 30 degrees 27 minutes 09 seconds West a distance of 926,29 feet to a point marked by an iron pin set. WHICH POINT IS THE TRUE PLACE OR POINT OF BEGINNING.

FROM SAID TRUE PLACE OR POINT OF REGINNING, run dienoe South 03 degrees 12 minutes 35 seconds West a distance of 1,693.39 feet to a point marked by a 1/2 inch rebar on the northerly right of way of Oak Street (60' RVW); continue along said right of way, following the curveture thereof an arc distance 119.59 feet to a point, said are having a radius of 636.62 feet and being subtended by a chord bearing and distance of South 79 dogrees 23 minutes 42 seconds West a distance of 119.42 feet to a point marked by a 1/2 inch rebar found; continue thence along said right of way, following the curvature thereof an are distance of 220.29 feet to a polut, said are having a radius of 636.62 feet and being subtended by a chord bearing and distance of South 62 degrees 44 minutes 59 seconds West a distance of 219.19 feet to a point; run thence South 54 degrees 35 minutes 44 seconds West a distance of 334.92 feet to a point point; run marco south 34 degrees 35 infinites we account west a distance of 354.74 feet to a point marked by an iron pin set; leaving said right of way run thence North 36 degrees 39 minutes 16 accounts West a distance of 87.85 feet to a point marked by an iron pin set; run thence North 14 degrees 36 winutes 16 accounts West a distance of 1,947.40 feet to a point marked by a 3/4 inch poen top pipe; run thence 15 accounts West a distance of 1,947.40 feet to a point marked by a 3/4 inch poen top pipe; run thence North 60 degrees 66 minutes 45 seconds Best a distance of 992.39 feet to a point marked by a 35 inch rober found on the line common to Land Lots 173 & 200; run thence along and line South 30 degrees 27 minutes 09 accords Bust a distance of \$73,06 feet to a point marked by an iron pla set, WHICH POINT IS THE TRUE PLACE OR POINT OF REGINNING,

TO FIND THE TRUE PLACE OR POINT OF BEUINNING, begin at a point common to Laud Lois 172, 173, 200 & 201; run thence along the land let line common to Land Lots 173 and 200 North 30 degrees 27 minutes 09 seconds West a distance of 926.29 feet to a point marked by an iron pin set; run Ibance 27 minutes up seconds West a cintaine of MACA feet to a point marked by an iron pin set; non induce South 03 degrees 12 minutes 35 seconds West a distance of 1,693,39 feet to a point marked by a M inch rebar can the northerly right of way of Oak Street (60° R/W); continue along said right of way, following the curvature fleered an are distance of 119,59 feet to a point, said are having a radius of 636,62 feet and being subtended by a chord bearing and distance of South 79 degrees 23 minutes 42 seconds West a distance of 119,42 feet to a point marked by a Nucle reber fluent; continue thence along said right of the Milloude the contents the second way. only, following the curvature thereof an are distance of 220.29 feet to a point, said are having a radius of 636.62 feet and being subtended by a chord bearing and distance of South 62 degrees 44 minutes 59 Seconda West a distance of 219.19 feet to a point; rue thence South 34 degrees 35 minutes 44 accounts. West a distance of 334.92 feet to a point marked by an fron plu act; conduce fection along said right of way in a southwesterly direction a distance of 63.81 feet to a point. WHICH POINT IS THE TRUE

GAWerdParfer DecumentAlleM102.orpd

PLACE OR POINT OF BEGINNING.

PROM SAID POINT OF BEGINNINO AS THUS ESTABLISHED, continue facuce along said right of way, fellowing the curvature thereof on are distance of 557.90 feet, said are having a radius of 716.20 feet and being subtemeded by a cleard hearing and distance of South 81 degrees 37 minutes 35 seconds West a distance of 635.01 feet to a point; run thence North 68 degrees 33 minutes 55 seconds a distance of 92.36 feet to a point marked by an iron pin set (Point A); run thance along the centerline of a creek in a generally southwesterly direction, (bilowing the meanderings thereof, a distance of 844 +/- feet to a point (Point B)(% inch rebar found 12.03 feet from centerline of creek); from Point B and leaving the centerline of said oreck, run thence North 31 degrees 18 minutes 26 seconds West a distance of 351.28 feet to a point marked by a ½ inch rebar found on the line common to Land Lots 200 & 201; run thence along said line South 60 degrees 88 minutes 17 seconds West a distance of 384.28 feet to a point marked by a ½ inch rebar found; leaving said Land Lot line run thence North 29 degrees 48 minutes 45 seconds West a distance of 131.88 feet to a point marked by a ½ inch rebar found; run thonce South 60 degrees 11 mirates 07 seconds West a distance of 165.10 feet to a point marked by an iron pin with cap; run thence North 65 degrees 45 minutes 48 seconds Bast a distance of 1,258.96 feet to a point marked by a rock found; run thence North 65 degrees 45 minutes 48 seconds Bast a distance of 1,258.96 feet to a point marked by a rock found; run thence North 65 degrees 45 minutes 48 seconds Bast a distance of 1,258.96 feet to a point marked by a rock found; run thence North 65 degrees 45 minutes 48 seconds Bast a distance of 1,258.96 feet to a point marked by a rock found; run thence South 14 degrees 29 minutes 25 seconds Bast a distance of 1,2570.60 feet to a point marked by an iron pin act; run thence South 14 degrees 29 minutes 25 seconds Bast a distance of 13.57 feet to a point marked by an iron pin act; run thence South 1

TRACT TWO (Norman Colhert Traci)

All truct or parcel of land lying and being in Land Lots 200 and 201 and Georgia Military District Broken Amow 416 of Walton County, Georgia, being 42.325 acres, as shown according to the plat of survey prepared for BOMAC INVESTMENTS, LLC by Apelachee Land Surveying, Inc. on May 17, 2004.

TO FIND THE TRUE PLACE OR POINT OF BEGINNING, begin at a point common to Land Lots 173, 200 & 201; rue thence along the land lot line common to Land Lots 173 and 200 North 30 degrees 27 minutes 09 seconds West a distance of 926.29 first to a point marked by an iron plu set run thence North 30 degrees 27 minutes 09 seconds East a distance of 573.06 feet to a point marked by a % inch rebar found; leaving said land lot line, run thence South 60 degrees 06 minutes 45 seconds West a distance of 992.39 feet to a point marked by a % inch open top pipe, WHICH POINT IS THE TRUE PLACE OR POINT OF BEGINNING.

FROM SAID TRUB PLACE OF POINT OF BEGINNING, on theree South 14 degrees 36 minutes 16 seconds Best a distance of 1,947.40 feet to a point marked by an iron pin set; run thence South 36 degrees 39 minutes 16 seconds Best a distance of \$7.85 feet to a point marked by so from pin set along the northerly right of way of Oak Street (60° R/W); continue along said right of way in a generally southwesterly direction a distance of 63.81 feet to a point; leaving sold right of way run thence North 14 degrees 29 minutes 25 seconds West a distance of 1,570.60 feet to a point marked by an iron pin set; run thence South 65 degrees 31 minutes 35 seconds West a distance of 965.70 feet to a point marked by a rock found; run thence North 16 degrees 05 minutes 25 seconds West a distance of 1,979.25 feet to a point marked by a rock found along the land lot line common to Land Lots 199 & 200; run thence along sald line North 60 degrees 48 minutes 57 seconds Best a distance of 632.70 feet to a point marked by a ½ inch reber found 1.12 feet Northwest of property line); run thence South 30 degrees 33 minutes 16 seconds East a distance of 1,650.73 feet to a point marked by a ½ inch open top pips, WHICH POINT IS THE TRUE PLACE OR POINT OF BEGINNING.

OnWentPerfect Desumentalitet\$102.upd

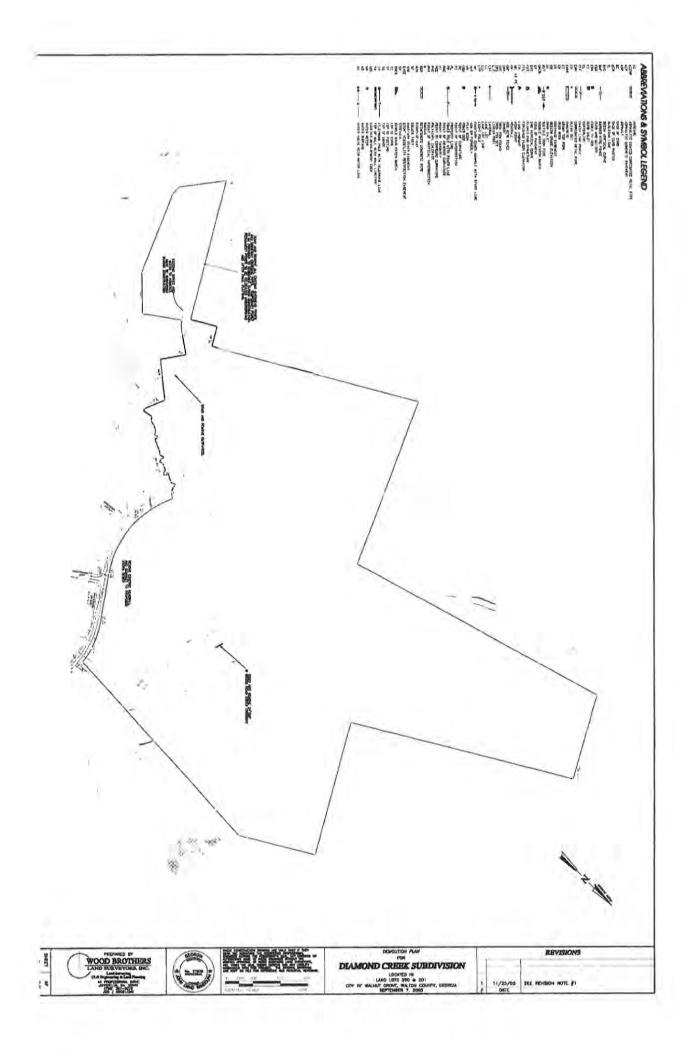
TRACT THREE (Rends Rafis Tract)

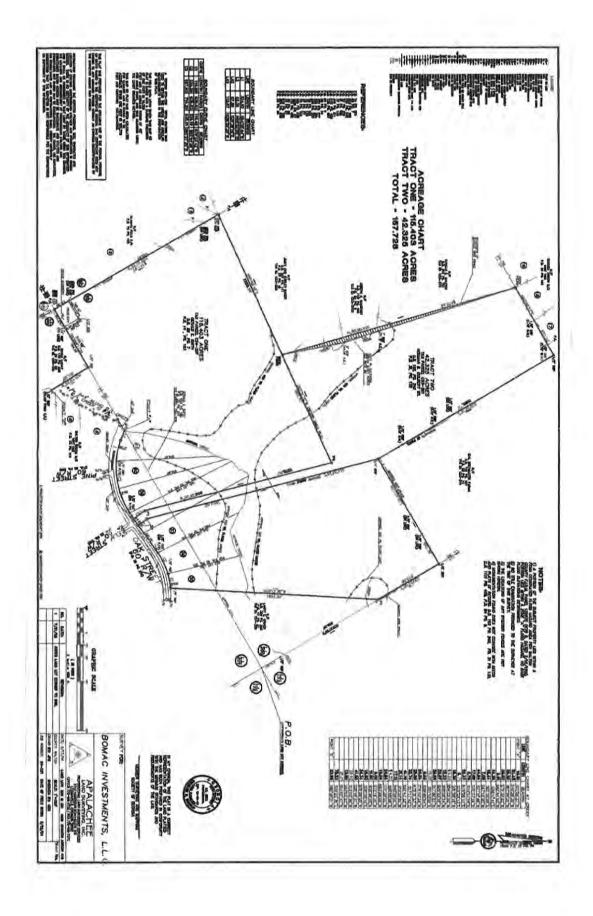
ALL THAT TRACT OR PARCEL OF LAND lying and being in Land Lote 201 and 202 of the 4th Land District, Walton County, Georgie, being known as Tract One containing 12.905 serve, as per plat of survey prepared for Bornac Investments, LLC, dated January 7, 2005, by Applicate Land Surveying, law, certified by Charles D. Norton, G.R.L.S. #2872, and being described according to add survey as follows:

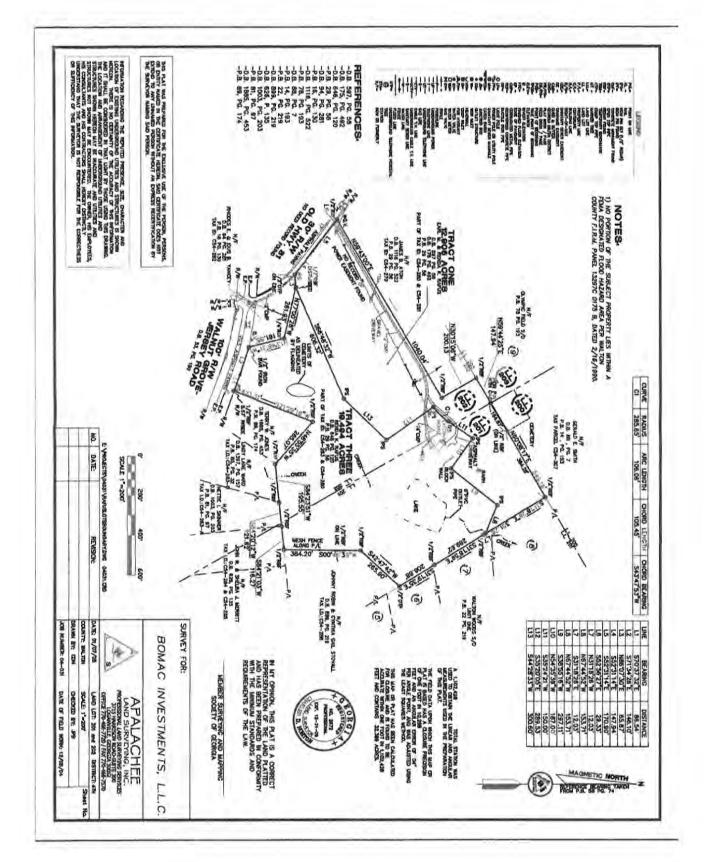
SEGIN at a point marked by an fron pin with cap located on land for corner common to Land Late 200, 201, 202 and 203 of the 4th Land District, and run along land lot line common to Land Lots 200 and 201, North 50 degrees 08 minutes 17 seconds East a distance of 164.87 fact to a point marked by a 14-lach North 50 degrees 08 minutes 17 seconds East a distance of 164,57 libet to a point marked by a 77-minute repair found; run there along eard common land let lines. North 60 degrees 08 industes 17 seconds East a distance of 384.28 feet to a point marked by a 25-inch repair found; thence having said land let line, mn South 31 degrees 18 minutes 26 seconds East a distance of 351.28 feet to a point marked by a 25-inch rebar found; rus those North 67 degrees 44 minutes 52 accounts West a distance of 153.71 feet to a point starked by an iron pin set; run theree South 38 degrees 55 minutes 16 seconds West a distance of 297.11 feet to a point marked by an iron pin set; run thence North 54 degrees 35 minutes 39 seconds West a distance of 187.00 feet to a point marked by an iron plates; run thence South 35 degrees 24 minutes 21 seconds West a distance of 150,00 feet to a point marked by an iron plates; run thence along the arc of a curve and following the curvature thereof an are distance of 106.06 feet to a point marked by an Iron pin sot, said are having a radius of 285.65 foot and being subtended by a client bearing and distance of South 501, and are having a running of accords West 105.45 feet; run thence South 35 degrees 20 minutes 05 seconds West 105.45 feet; run thence South 35 degrees 20 minutes 05 seconds 43 degrees 47 himses 53 accords west 103.43 seet rus tience South 35 degrees 20 minutes 03 accords East a distance of 289,53 feet to a point marked by an fron pin.set; run thence South 44 degrees 28 influetes 33 accords West a distance of 300.60 feet to a point marked by an fron pin.set; run thence South 66 degrees 48 minutes 32 accords West a distance of 606.32 feet to a point marked by a M-inoh robar found (disturbed); run thence South 86 degrees 07 minutes 30 accords West a distance of 65.87 feet to a point marked by an iron pin set on the right of way of Old Highway 81 (30 foot right of way); run thence along said right of way North 52 degrees 31 minutes 14 seconds West 147.94 feet to a point; continue thence along said right of way North 52 degrees 31 minutes 14 severals West a distance of 170,90 feet to a point; continue thance along said right of way, North 52 degrees 56 minutes 27 seconds West a distance of 29.33 feet to a point marked by a 7-inch rebar found; thence leaving the right of way of Old Highway 81, run North 59 degrees 43 minutes 00 accords Bast a distance of 1040,04 feet to a point marked by a M-inch rebar found; run thence North 30 degrees 15 minutes 06 accords West a distance of 200.13 feet to a point marked by a M-loch rober found on lend lot line common to Lend Lots 203 and 202; run thence along said common land lot line, North 59 degrees 44 minutes 25 seconds East a distance of 147.94 feet to a point marked by an iron pin with one located at land lot corner common to Land Lots 200, 201, 202 and 203, and the POINT OF BEGINNING.

CollwordPortors DocumentsUteA0102, wpd

3. Boundary Survey







4. Site Plan

SNOISTARK 3 0/0 ARREVATIONS & SAMBOL LEGBOO

The state of th

5. Letter of Intent

VIA HAND DELIVERY

Mayor Mark Moore and City Council Members 2581 Leone Avenue Loganville, GA 30052

Re: Variance Applicant Reliant Homes GA, LLC, as Owner of:

81 Investment Company, LLC 170.63+/- acres located on Old Hwy 81 and Oak Lane

Variance pursuant to Ordinance 2021-09, Section 501.6 (C) (2)

Dear Mayor Moore and City Council Members:

Reliant Homes GA, LLC as applicant and 81 Investment Company, LLC as owner of the property (collectively referred to herein as "Applicant") respectfully requests that the City grant it a variance pursuant to City of Walnut Grove Comprehensive Land Development Ordinance (the "Ordinance"), Section 501.6 (c) to allow it to use individual septic systems on the above-referenced development. Applicant meets the criteria for the variance and will face a substantial hardship if it is not granted as described in more detail below:

Background:

Applicant plans to construct a 92-large lot subdivision on approximately 170.63 acres zoned R1 on Old Highway 81 and Oak Lane in Walnut Grove, Georgia. The development, named "Diamond Creek", will have lots that range from 1 to 3.6 acres with homes which are between 2,000 and 2,700 square feet. This subdivision was approved by City Council in 2006 but due to the Great Recession, it was not developed. A copy of the approved site plan is attached hereto as Exhibit "A". Applicant purchased the property in 2020 and began planning and preparing to commence development. Applicant intends to start design and construction immediately, but it requires a variance from the City to allow it to utilize septic tanks as an approved alternative method of sanitary sewer disposal.

Support for Variance:

1. Inadequate Sewer Capacity

The City does not have adequate sewer capacity as of the date hereof to serve a 92-lot subdivision. Ordinance No. 2021-09, Section 501.6 (c) (2) states that a variance may be granted if the owner can demonstrate by clear and convincing evidence that the City has no available sewer treatment capacity in the Walnut Grove sewer system, or no available sewer taps which have not been pledged to binding reserve capacity agreements with other third parties. Pursuant to the permitting records published by the Georgia Environmental Protection Division, the City holds a sanitary sewer permit allowing a total capacity of 0.05 mgd (see attached Exhibit "B"). On October 5, 2022, Applicant sent an email to the City requesting clarification on the number of sewer taps/capacity available for its development and a number of other details necessary to evaluate waste disposal options. In an email dated November 16, 2022, Mayor Mark Moore stated, "the City of Walnut Grove has enough capacity to accommodate up to 35 homes." (See attached Exhibit "C"). This is not sufficient capacity to accommodate the 92 homes planned for Applicant's development. By email dated January 17, 2023, Mayor Mark Moore stated that the available capacity is currently 10,500 gpd. (See attached Exhibit "D"). According to Section 501.8 of the Ordinance, the Equivalent Residential Unit ("ERU") or the volume of water equal to the average daily usage of a typical single-family residence is 250 gallons. Using the Ordinance ERU, a sewer capacity of 10,500 gpd equates to 42 residential taps available, which is 50 less than the taps needed to accommodate the development. Applicant does not possess any reserved taps. The City stated that there are currently 50 reserved taps that it could potentially repurchase but provided no plan or timeline for doing so. Applicant must design the site in its entirety for one type of sewer system- it is not financially feasible to have part septic and part sewer due to the required installation of a pump station for this site. It must have a guarantee of sewer capacity to accommodate 92 homes prior to starting development. The correspondence from the City is clear and convincing evidence that as of the date hereof, there is not adequate sewer capacity to serve Applicant's development.

2. Indefinite Timing of Future Sewer Capacity

The City asserts that it plans to expand its sewer capacity in the future, but the timeframe for such expansion is uncertain and outside Applicant's control. Some of the factors that contribute to the uncertainty include:

 Permit modification: Expanding its sewer services would require government approvals including, at a minimum, a permit modification from the Georgia Environmental Protection Division to increase the permitted sewer treatment capacity. There is no set timeline for obtaining this approval and it is unclear as to if or when an application was submitted given that the City did not respond to Applicant's request for this information.

- Design, Bid, Build: An expansion also requires time to design, bid and construction the sewer project. According to the City's engineers, this process has not commenced.
- Funding: Funding is required to design and construct a sewer plant expansion.
 A review of the City's 2023 budget shows no line item for capital expenditures for the sewer plant. (See Attached Exhibit E).
- City Approvals/Ordinance Amendments: Increasing the sewer plant capacity would require City Council approval and updates to the City Ordinances which requires time.

Applicant's ability to use its property as zoned and approved by the City in 2006 should not be thwarted by the City's hope to increase sewer capacity in the future, especially when there is no evidence of a definitive timeline.

3. Approved Alternate Method

Applicant proposes to install a septic system for each lot. Each lot will be a minimum of 1 acre which conforms to both the Ordinance, the guidelines of the Health Department of the State of Georgia, and the Walton County Health Department requirements which require that lots be a minimum of 0.92 acres. A soil study was conducted in 2005 and updated in 2022 to ensure the review incorporates any changes to the regulatory guidelines for percolation rates. Both reports conclude that the soils are usable for a per-lot septic system. The reports are attached hereto as Exhibit F. On December 2, 2005, the Walton County Environmental Health Department issued a preliminary approval letter which is attached hereto as Exhibit G. Applicant will submit the 2022 updated study to obtain a permit from the Walton County Health Department for the proposed onsite septic system prior to development. Each lot will be designed to have a primary and secondary drain field that meets all standards required by the Georgia Department of Public Health's Manual for On-Site Sewage Management Systems. These designs will reviewed, approved, and septic permits issued by the Walton County Health Department prior to the Builder applying for building permits to the City of Walnut Grove. A representative septic lot plan is attached hereto as Exhibit "H".

4. Substantial Hardship

Applicant will face a substantial hardship if this variance is not granted due to the indefinite delay in constructing its project which will drive up the cost of the project and put its ultimate success at risk. Without a variance, Applicant will be forced to wait for the City to plan, fund, permit and construct a sewer expansion. This timeline is completely out of Applicant's control, and to some extent, outside the City's control. Given the current rate of inflation, raising labor and materials costs, and supply chain shortages, delaying Applicant's project will significantly increase the cost to Applicant. Over the past year, Applicant experienced the cost to development increase by 30-35%. For the proposed development, if this trend continues, Applicant expects to see the cost to develop each lot increase by \$15-20K per lot per year. That equates to \$1.38 mill to \$1.84 mill per year for this development. These costs will either force the Applicant to abandon

the project or increase the cost of the homes to the point they are likely to sit on the market for an extended time. This is an unnecessary hardship for the Applicant to bear given that there is an approved alternate method for managing waste that allows it to start its project immediately with no harm to the City.

Additionally, there is substantial practical difficulty which supports the variance. The property is at a higher elevation than the sewer plant and would require pump stations. Given the geographic location of the project and the fact that there are rock outcroppings, the property may have subsurface rock that would make running the sewer lines challenging. These site-based challenges result in further delay and uncertainty. Failure to grant the variance would severely limit Applicant's ability to use its property as zoned and approved by the City in 2006.

5. Other Considerations for the City

In addition to the grounds stated above, Applicant's variance should be granted as it will further the City's long-term goals of expanding its sewer capacity and short-term goal of utilizing sewer to attract commercial growth to the City. The 92-homes in the development will generate tax revenues that the City could allocate toward planning, permitting and constructing the expansion of its sewer capacity. These homes and new citizens will also help drive the demand for additional commercial growth which furthers the City's stated vision of creating a successful downtown area. In addition to creating demand for commercial growth, allowing Applicant to use a per-lot septic system rather than sewer frees up sewer capacity for the City to attract commercial developments. It also frees up the City funds which would have been used to expand the sewer system to be used on other expenses. Thus, granting this variance furthers the City's short and long-term goals and supports the general welfare of the community.

General constitutional objections

Georgia law requires that Applicant include in the variance application record a statement of constitutional objections to put the deciding board on notice of the Applicant's assertion of its constitutional and legal rights to the requested variance. In accordance with this requirement, Applicant asserts the following:

The current Ordinance requirement that Applicant utilize sewer for its development restricts said property in an unreasonable manner, is unconstitutional, null and void in that the restriction to the current sewer requirement affords the Applicant no reasonable use of the property and is the equivalent of a taking of the Applicant's property rights without payment of just and adequate compensation and without due process in violation of the Fifth Amendment and Fourteenth Amendments to the Constitution of the United States, and Article I, Section II, Paragraph I, and Article I, Section III, Paragraph 1 of the Constitution of the State of Georgia.

A refusal by the Council to approve the variance requested by the Applicant to permit a reasonable economic return on the Applicant's investment and a reasonable use of the property would therefore be unconstitutional, null and void and would be arbitrary, capricious and without a rational basis, thus constituting an abuse of discretion. Further, a refusal by the board would discriminate in an arbitrary, capricious, and unreasonable manner between the Applicant and owners of similarly situated properties in violation of the Equal Protection Clause of the Fourteenth Amendment to the Constitution of the United States, and Article I, Section I, Paragraph II of the Georgia Constitution.

The continued application of the current sewer requirement to the property results in little or no gain to the public in general and fails to promote the health, safety, morals or general welfare of the public and does not bear a substantial relation to the objectives of the City of Walnut Grove, Georgia Zoning Ordinance, and would constitute a substantial reduction of the property value of the Applicant and is therefore confiscatory and void.

By filing this Statement of Constitutional Rights, the Applicant reserve all rights and remedies available to them under the United States Constitution, the Georgia Constitution, all applicable federal state and local laws and ordinances, and in equity.

Conclusion

Applicant respectfully requests that the City grant its request for a variance and allow it to move forward with per-lot septic systems consistent with the development's approval in 2006, the City's long and short-term goals, and the City's Ordinance. Forcing Applicant to wait for a possible future sewer expansion, which timeline is completely outside of its control, creates a substantial hardship and impedes Applicant from using its property as allowed under the current zoning.

Thank you for your time and consideration in this matter.

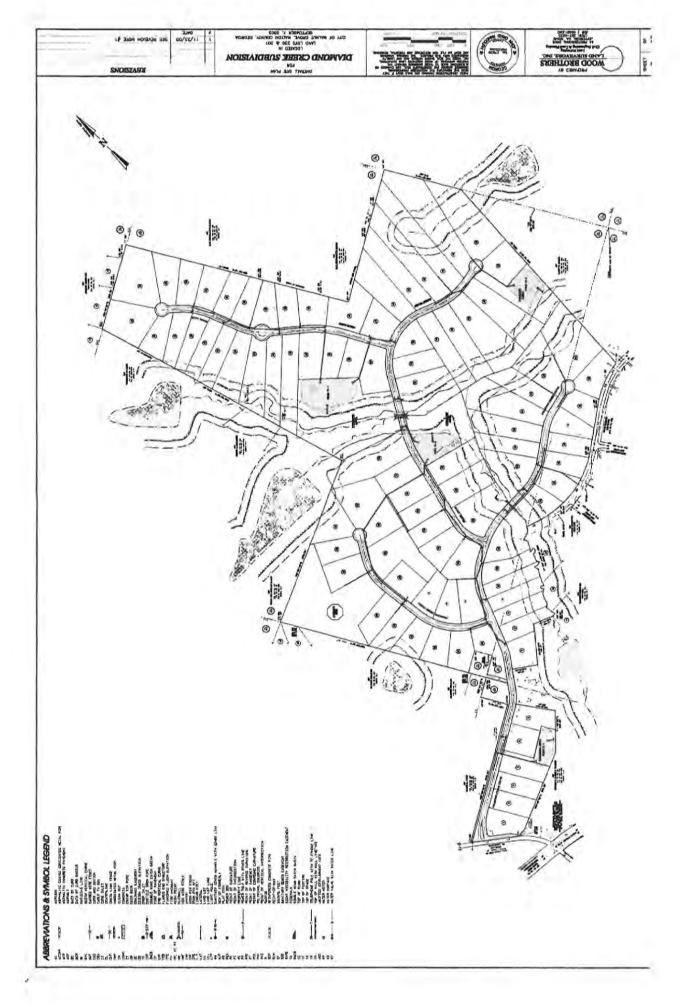
Kind Regards,

Ned Butler Vice President Reliant Homes

Exhibit List:

- A: Approved Site Plan
- B: EPD Permit list
- C: November 16, 2022 Email from Mark Moore to Ned Butler
- D: January 17, 2023 Email from Mark Moore to Ned Butler
- E: 2023 City Budget
- F: 2005 and 2022 Soil Reports
- G: December 2, 2005 Preliminary Approval letter from Walton County Enviro Health Dept
- H: Representative Septic Lot Plan

Letter of Intent Exhibit "A" Approved Site Plan



Letter of Intent Exhibit "B" EPD Permit list

*** Included as Electronic Copy Only Due to File Size

PERMIT_NAME Junction City Mining, LLC (Heath Quarry) Portal, Town of (Portal WRCP)	PERMIT_NO GAG300017	CITY Junction City	COUNTY	GEORGE CONTROLL CONTROL CONTROLL CONTROL	PERMIT_CATEGORY PERMIT_TYPE PERMIT_SUBTYPE General Permit Covered Facility. Mining and Processing Facilities Industrial	OWNERSHIP_TYPE PERMIT ACTION S Corporation In Effect Municipal or Water District In Effect	TATUS TYP ISSUE_DATE 2021-07-21 2029-01-17	EFFECTIVE_DATE 2021-08-01	EXPIRATION_DATE 2006-07-31	SIC_CODE_PRIMARY 1423	SIC_CODE_LIST 1423	FLOW	LATITUDE 32.642281	LONGTUDE -84.506316 -81.934133	Medical Agent State (CATA) CATALOG (CATALOG CATALOG CA
Front, Teach Park (FVC) Comp Section of America Researce (No America et al. Lain Backelor (NVC)) Comp Section of America Researce (No America et al. Lain Backelor (NVC)) Comp Section of America (Lain Backelor (NVC)) America (Lain Backelor (Lain Backelor (Lain Backelor (MVC))) America (Lain Backelor (Lain Backelor (Lain Backelor (MVC))) America (Lain Backelor (L	GA3220041 GA3220298	Portal Condele	Bulloch Crisp	Coastal District - Brunswick Ogrechee Southwest District - Albany Rint		Municipal or Water District in Effect State Government in Effect	2019-01-17 2019-04-11		2024-01-31	4952 4952	4952	0.1 0.015		-81.934133 -83.917479	207 Pecan Grove Rd. Portal. Ge. Land Application System 2459 US Hahway 280 W. Cords: Land Application System
Edge Septic Tank, Inc. Brown Brothers Sand, LLC	GAGG20004 GAG100034 GAG00001	East Dublin Junction City	Laurens Talbot	East Central District - Augusta Oconee West Central District - Macon Flint	Individual Scale Issued Permit I Land Aggication System Municipal Individual Scale Issued Permit I Land Aggication System Municipal Individual Scale Issued Permit I Land Aggication System Municipal Individual Scale Issued Permit I Land Aggication System Individual Scale Issued Permit I Land Aggication System Municipal Individual Scale Issued Permit I Land Aggication System Municipal Individual Issued Individual Issued	State Government in Effect in Effect in Effect in Front Privately Counsed Scalilly in Effect in	2019-08-11 2019-08-01 2002-07-34 2002-03-18 2019-02-11 2018-07-65 2017-12-34 2018-08-07 2019-05-08	2029-05-01 2029-07-01 2029-07-01 2029-09-01 2021-09-20 2021-09-20 2028-01-01 2028-01-01 2028-04-01 2028-06-01	2023-08-31 2024-06-30 2025-08-31	7699 1442	4952 7699 1442	4.61 1.13	21.953172 22.500214 32.502181 32.362166 31.288417 30.88469 34.880930 32.962850 34.377855	-82.860314 -84.451077	Buckeye RoadBast Dublin , GA 3 Domestic Septage 400 GA-90Sunction City , GA 318tBereral Sand and Gravel
Unadila, City of (Unadila WPCP) Glass Enterprises, Inc. Alligator Farm	GAI010011 GAG920095	Unadilla Camilla	Dooly Mitchell	West Central District - Macon Ocmulgee Southwest District - Albany Flint	Individual State Issued Permit II Land Application System Municipal General Permit Covered Facility General LAS AFO (300 to 1000) Industrial	Municipal or Water District in Effect Corporation in Effect	2021-03-18 2019-02-11	2021-04-01 2021-09-28	2026-03-31 2026-03-31 2023-07-31	0279 3562	0279,5159,2092	1.13	32.246166 31.288417	-83.718776 -84.240417	Clemons Road, Linadilla, GA 111 POTW, Land Application System 6628 Martin Lusher King ir RdC: Animal Feeding Operations, (NPOES), General LAS AFO (> 1000 AU), General LAS AFO (300 to 1000 AU), NPOES
Koyo Bearings USA LLC Waterfall Property Owners Association (Waterfall at Lake Burton WRF)	GAP050028 GA030794	Cairo Clayton	Grady Rabun	Wastewater Resulatory Proerai Ochlockonee Mountain District - Cartenyille Savannah	Individual IU Permit (Non-NPDI Pretreatment Industrial Individual State Issued Permit II Land Application System Municipal	Industrial in Effect Private Institutional Developme in Effect	2018-07-05 2017-12-14	2018-08-01 2018-01-01	2022-12-31	6552	3562 6552,7997	0.075	30.884459 34.880930	-84.176405 -83.541582	2525 Tomination Dr., Cairo, Geo Pretreatment 939 Vickers Rd. Clavton, GA. 30 Land Application System
Price industries of Winder Lanier Cold Storage, LLC	GA030794 GA9050326 GA0050224	Winder Lule	Barrow Hall	Wastewater Resulatory Proera: Oconee Northeast District - Athens Chattahoochee	Georgia Marchia Carrello (1984). Berein Alle (1982). 1989. 1	Private Institutional Developmen in Street Privately Owned Facility in Effect Animal Feeding Operation in Effect Private Institutional Developme in Effect	2019-05-08	2019-09-01 2019-06-01	2023-08-31 2024-05-31	2585 4222	3585 4222	0.075 0.025 7	33.962950 34.377955	-83.937972 -83.726951	1390 Barrow Industrial Parkwar Pretreatment 2801 Connella HwyLula . GA 201 NYOES
Beautey Farm Harper Farms	GAG920007 GAG920004 GA930087	Eroxton	Hart Coffee	Northeast District - Athens Savannah Coastal District - Brunswick Satilla	General Permit Covered Facility General LAS AFO (300 to 1000) Industrial General Permit Covered Facility General LAS AFO (300 to 1000) Industrial	Animal Feeding Operation in Effect	2009-02-11 2019-02-11 2019-12-14 2021-07-29 2022-07-29 2020-07-34 2021-07-29 2008-12-47 2020-07-21 2020-07-21 2020-07-21 2020-07-21 2020-07-21 2020-07-21		2024-03-31 2024-03-31 2023-12-31	0291 0291 7011	0291 0291 7011		34.456000 31.679750 34.639790	-83.072300 -82.956280	SSG Beautinv Rd. Lavonia. Geore Animal Feeding Operations (NFDIS), General LAS AFO (100 to 1000 AU) 1259 Roses Creek Rd. Broston. Animal Feeding Operations (NFDIS), General LAS AFO (100 to 1000 AU)
Orange Lake Resorts (Apple Mountain Resort (2) WYCP) MARTIN MARIETTA MATERIALS - RED DAK QLIARRY	GAG30004	Clarkewille RED DAK	Habenham Fulton	Mountain District - Cartenville Chattahoochee Mountain District - Atlanta Flint	Individual State Issued Permit II Land Application System Municipal General Permit Covered Facility Mining and Processing Facilities Industrial	Corporation in Errect	2019-12-14 2021-07-29	2019-06-01 2019-01-01 2021-08-01		7011 1423	7011 1423	0.096 1.05 1.0 1.8 6.94 2.35 0.32 1.47		-83.453440 -84.489700	1250 Rosen Cheek Rid Broston. Animal Feeding Operations (WFDIS) General LAS AFO (100 to 1000 AU) 200 Andersend CC. Childrowille I. Land Application System 5414 BUEFFACTOR MACHISTIC Ording and Processing Systellites 15414 BUEFFACTOR MACHISTIC Ording and Processing Systellites
Standard Sand and Silica Company (Ivey Mine)	GAG300004 GAU320185 GAG300027 GAG300007 GAU320036 GAU320076 GAG300032	Gordon Doddon	Baldwin Marana	Northeast District - Athens Oconee	General Permit Covered Facility General Sand and Gravel Industrial	Comparation with the control of the	2022-05-25 2020-07-14	2022-06-01 2002-08-01 2021-08-01 2021-08-01 2021-08-01 2021-08-01 2022-08-01 2021-08-01	2026-06-20 2025-08-21 2026-07-21 2023-12-21 2023-06-30 2026-07-21	1423 4952 1442 1423 4952 4952 1422	1423 4952 1442 1423 4952 4952	18	22.285383 22.385385 23.540549 23.228645 24.541722 24.546791 23.494380 23.304563	-82.328400 -83.328400	Section and resident flowering control and produced and section an
Griffin, City of (Shoal Creek - Blanton Mill WPCP) Morano City of Morano WDCS	GA1220036 GA1220036	Griffin	Spalding Calbour	Wastewater Resultatory Program Flint Southward District - Albana	Individual State Issued Permit II. Land Application System Municipal Individual State Issued Permit II. I and Application System Municipal Individual State Issued Permit II. I and Identify Nation.	Municipal or Water District In Effect	2018-12-17 2019-04-18	2019-01-01	2023-12-31	4952 4957	4952 4957	2.25 0.32	33.228645 31.541773	-84.433990 -84.637539	1600 Blanton Mill Rd. GetTin. G. Georgia kildrawa Affikaran, Ga BYTW I and denliration Settem
Imerys Carbonates USA, Inc. (Whitestone)	GAG300032 GAG300032	TALKING ROCK White States	Pickers Taliaform	Mountain District - Carterrolle Coosa Northeast District - Athens Occores	General Permit Covered Facility Mining and Processing Facilities Industrial General Permit Covered Facility General LAS ACC (200 to 1000), Industrial	Privately Owned Facility In Effect	2021-07-21	2021-08-01	2026-07-31	1422			34.546791 33.494380	-84.506017 -87.987650	2214 Whitestone Road/SAXING Mining and Processing Sacilities 2445 Crossfords Broad-Shitte, Animal Executor Operations (MEDIS) Sensoral 45 450 (200 to 1000 AU)
Ashland Doraville The Wastewater Group, LLC (Willbrook at Tyrone WPCP)	GAG020078 GA0050278 GA030844	Atlanta Tyrone	DeKalb Favette	Mountain District - Atlanta Oconee Mountain District - Atlanta Flint	NPDES Individual Permit NPDES Industrial Individual State Issued Permit II Land Application System Municipal	Corporation in Effect Privately Owned Facility in Effect	3021-09-34 3021-11-34		2024-03-31 2026-09-30 2026-11-30	0241 4959	0241 4959	0.078 0.02 1.09 0.00030	33.904563 33.488222	-84.241579 -84.579646	4550B Northeast Expyldiants / NPOES Clid Serola Road and Swanson I Land Application System
Paulding County Water System (Richland Creek WTP) Cartwright Industries, Inc., (d.b.a. D&B Custom Powder Coating & Hydrographics, Inc.) Recovered Materials CO., LLC	GAGG60158 GAP050298	Dallas Trenton	Paulding Dade	Mountain District - Carteroville Coosa Wastewater Regulatory Progra Tennessee	Indicated at lates insued Formet & Lates Applications Systems Assistant Phenoi Concern (Barte Contested West Presented Present Managed Managed Managed Presented Present & Managed Presented Present & Managed Managed Present & Managed Present & Managed Managed Present & Managed Managed Present & Manage	County Government in Effect Privately Owned Facility in Effect	2020-12-21 2020-12-17	2021-01-01 2021-01-01 2029-07-01	2025-12-31 2025-12-31	4941 3479	4941 3479	1.09	34.072690 34.879800	-84.836170 -85.496000	11479 Cartervalle Nieheussüuli. General Water Treatment Plant 457 North Industrial Wast Trens Proteostiment 455 on Europe Allowland C. Land Application System
Recovered Materials CO., LLC ICB Inc.	GA3210576 GAP050228	Cleveland Pooler	White Chatham	Mountain District - Cartersville Chattahoochee Coastal District - Brusswick Sassanah	Individual State Issued Permit II. Land Application System Industrial Individual IIU Permit (Non-NPDI Pretreatment Industrial	Corporation In Effect Privately Owned Facility In Effect	2019-05-25 2019-05-28	2019-07-01 2019-06-01						-83.747300 -81.233817	425 ion Turner RdClaveland. G. Land Application System 2000 Barnford Blvd. Pooler, Ger Pretreatment
River Sand, Inc. (Apalachee River Site) Martin Marietta Materials, Inc. (Lithonia Quanty)	GAP050228 GAG100038 GAG300005 GA030799 GAP050238 GAG900020	Morroe Lithonia	Walton DeKalb	Northeast District - Athens Oconee Mountain District - Atlanta Ocmulgee	General Permit Covered Facility General Sand and Gravel Industrial General Permit Covered Facility Mining and Processing Facilities Industrial	Privately Owned Facility In Effect Corporation In Effect	2020-07-14 2021-07-29	2020-09-01 2021-08-01	2024-05-21 2025-08-21 2025-07-21 2022-03-21 2025-08-21 2024-03-21	3531 1662 1623 9621 5164 0241 4959 2015 1623	3531 1442 1423 9621 5144 0241	0.288	22.118058 23.879885 23.752581 23.207402 21.302295 30.834080	-83.593642 -84.072426	S1 Highway 78Monroe , GA 306 General Sand and Gravel 7G21 Rock Mountain RdLithoni: Mining and Processing Sacilities
Pilot Travel Centers, LLC (Flying J Travel Plaza) Cal Maine Foods	GA9230799 GAP250228	Jackson Blackshear	Butts Pierce	Northeast District - Athens Ocmulgee Coastal District - Brunswick Satilla	Individual State Issued Permit II. Land Application System Municipal Individual III Permit (Non-NPO) Pretreatment Industrial	Corporation In Effect Privately Owned Facility In Effect	2017-03-14 2020-07-31	2017-06-01 2020-09-01	2022-03-31 2025-08-31	9621 5144	9621 5146	0.025	33.207402 31.302295	-84.063950 -82.238075	1125 Buckmort Rd. Jackson. Ge Land Application System 180 Church St. Blackshear. Geo. Pretreatment
Green Hill Dairy LLC The Landing Association		Quitman Savannah	Brooks Chatham	Southwest District - Albany Suwannee Wastewater Resulatory Proets Savannah	General Permit Covered Facility General LAG AFO (1000 to 1000) Industrial General Permit Covered Facility General Pesticides Municipal	Animal Feeding Operation In Effect Corporation In Effect	2019-02-11 2021-07-20	2029-04-01 2021-08-01	2024-03-31 2026-07-31	0241 4959	0241 4959		30.834080 31.929640	-83.599680 -81.051141	160 Jersev Dr. Cultman. Ga. 116 Animal Feeding Operations (NPDIS), General LAS AFO (100 to 1000 AU) 600 Landines Way South-Savans General Pesticides
Recipioned Materian Co. (Li. C. Marcia Court of the Control Court of the Court of t	GAP050237 GAG300054	Blackshear Juliette	Pierce Monroe	Coastal District - Brunswick Satilla West Central District - Macon Ocmulgee	Individual III Permit INon-NPDI Pretreatment Industrial General Permit Covered Facility Mining and Processing Facilities Industrial	Corporation in Street Privately Owend Facility in STReet Privately Owend Sacility in STReet Corporation in STReet Privately Owend Facility in STReet Privately Owend Facility in STReet Adminal Feeding Operation in STReet Corporation Co	2000-12-31 2000-12-17 2000-06-25 2000-06-25 2000-07-34 2021-07-29 2017-08-34 2000-07-31 2000-07-31 2000-07-31 2000-07-31 2000-07-31 2000-07-31 2000-07-31 2000-07-31 2000-07-31	2019-06-01 2021-09-01 2021-09-01 2021-08-01 2021-08-01 2021-08-01 2021-08-01 2021-08-01 2021-08-01	2026-07-31 2024-09-30 2026-07-31	2015 1423	4959 2015 1423 4222	0.142 0.018 0.007	31.929640 31.304050 32.987738	-82.232631 -83.740446	Gillo San Francis Education E. Last Anglesiste Species S. La Singapor Species S. La Singapor Species S. La Singapor Species S. La Singapor Species S. La Goranzi San Angles Species Species S. La Singapor Species S. La Singapor Species S. La Singapor S. La Singap
Americold Logistics, LLC (Gainesville Facility) Kia Georgia Inc.	GA0039217 GAP050268	Gaineraille West Point	Hall Troup	Northeast District - Athens Oconee Wastewater Resulatory Proera: Chattahoochee	N PDES Individual Permit NPDES Industrial Individual IU Permit (Non-NPDE Pretreatment Industrial	Corporation in Effect Privately Owned Facility in Effect	2020-02-06 2021-06-16	2020-03-01 2021-07-01	2025-02-28 2022-06-30 2028-03-31	4222 3711	4222 3711	0.007	34.246671 32.918999 32.334100 31.322979	-83.804325 -85.119378	1680 Candler RdGainesville . GJ NPCCS 7777 Kia Pior. West Point. Geon Pretreatment
BBB Dairy Inc Wilacochee, City of (Wilacochee WPCP)	GA9050268 GAG020066 GA3020164	Bluckhead Willacoochee	Morgan Atkinson	Northeast District - Athens Oconee Coastal District - Brunswick Suwannee	General Permit Covered Facility General LAS AFO (100 to 1000) industrial Individual State Issued Permit II Land Application System Municipal	Animal Feeding Operation in Effect Municipality in Effect	2021-06-16 2019-02-11 2022-08-31	2029-06-01 2022-09-01		3711 0241 4952	3711 0241 4952	0.355	33.334100 31.322979	-83.214360 -83.010539	2231 Seven Islands Road Buckh Animal Feeding Operations (NPOIS), General LAS AFO (300 to 1000 AU) Scrimhead RoadWillacoochee Land Application System
Thiele Kaolin Co. (Dukes Mine) Ready Mix USA (Lafayette)	GAG300092	Sandersville Lafayette	Washington Walker	Wastewaster Resulatory Proera: Oconee Mountain District - Carteny/lile Coosa	Individual State Issued Permit II. Land Application System Industrial General Permit Covered Facility. Mining and Processing Facilities. Industrial	Privately Owned Facility in Effect Privately Owned Facility in Effect	2021-01-20 2021-07-21	2021-02-01 2021-08-01	2026-07-31 2026-07-31	3273 4952	3273	0.355 0.172 0.24 1.0	32.941609 34.712985	-82.945617 -85.329915	Lamorn Creek Road and Smith F Land Application System 22920 Hev-193Lsfayette, GA 30908ing and Processing Facilities
Grand Date:	GAI300039 GAG300092 GAI320299 GAG920055 GAG300094	Waynesboro Waynesboro	Burke	East Central District - Augusta Savannah	General Permit Covered Facility General LAG APD (100 to 1000) Industrial	Privately Owned Facility In Effect	2009-03-11 2009-02-11	2019-04-01	2006-05-21 2006-07-21 2003-06-30 2004-03-21 2006-07-21 2006-07-31		3273 4952 0241 1423	1.0	32.941609 34.712985 33.340178 33.055530 33.512721	-81.756961 -81.756961	1127 Hamman V R. Waschtone Lind Application System 1193 Seven Oaks Road/Mannet Animal Feeding Operations (WPDIS), General LAS AFO (\$00 to 1000 AU) Constitution Williams Animal Seven Animal Feeding Operation (WPDIS), General LAS AFO (\$00 to 1000 AU)
Ocrasigne Daily, Inc.	GAG920022	Bonsire	Houston	West Central District - Macon Ocrasigne	General Permit Covered Facility General LAG AFO (100 to 1000) Industrial	Animal Feeding Operation In Effect	2019-02-11	2021-08-01 2021-07-01 2021-07-01 2021-07-01 2022-08-01 2021-08-01 2021-08-01 2021-08-01 2021-08-01 2021-08-01 2021-08-01 2021-08-01 2021-08-01	2024-03-31	1423 0241	0241	0.028	32.556680	-83.572030 er orseer	203 Cullen Rd Bonains, Ga. 210 Animal Feeding Operations (NPDIS), General LAS AFO (200 to 1000 AU)
Amenicatic against L. L. (Calcinosed Scaling) Amenicatic Against L. Calcinosed Scaling) And Alloyse's Williamschiller, C. J. of Williamschiller WIVC?) Respl. (Marc. L. Against) Franch C. M. Calcinosed Franch C. M. Calcinos	GAG278104 GAG300012 GAG660106	Ramesville Don	Lamar	Martin Dillett - Martin - Mart	Genomic Privat Courted Earth. Molecular Secular Secula		202-03-30 2021-07-31 2009-07-30 2009-02-31 2009-02-31 2009-02-31 2009-02-31 2009-02-31 2009-02-32 2020-12-33		2025-01-31 2026-07-31 2025-12-31	6514 1423 4941 0241 0291 1423 1423 4941	6514 1423 4941	2.0	32.673906 33.165732 34.822786	-84.122721 -84.765764	MINIC CAMP INCOMENDATION AND WIND THE CAMP INCOMENDATION AND AND AND AND AND AND AND AND AND AN
Youngs Dairy Rogers State Prison Swine Unit Midsouth Pavine. Inc. "dba Midsouth Avenesates" and Oldcastle Company Rinseold Ro	GAG920031 GAG990010	Temille Reidville	Washington Tattrall	Westerland Residents Prizes Control Co	General Permit Covered Facility, General LAS AFO (300 to 1000 x Industrial General Permit Covered Facility, General LAS AFO (> 3000 AU) industrial General Permit Covered Facility, Minine and Processine Facilities industrial	Animal Feeding Operation in Effect Animal Feeding Operation in Effect Privately Owned Facility in Effect	2019-02-11 2019-02-11 2021-07-21	2019-06-01 2019-06-01 2021-08-01	2024-03-31 2024-03-31	0241 0291	4941 0241 0291		32.931940	-82.968130 -82.175020	1123 Sexulons Rd. Terrollie. Ga. 1 Animal Feeding Operations (NFDIS), General LAS AFO (200 to 1000 AU) 2642 Hwy 147Reidsville, Ga. 30 Animal Feeding Operations (NFDIS), General LAS AFO (> 1000 AU)
Midsouth Pavins, Inc. "dbs Midsouth Assessates" and Oldcastle Company Rinseold Ro Valcan Construction Materials, LLC Stockbridge Quarry	ck Oua GAG300077 GAG300021	Ringgold Stockbridge	Catoosa	Mountain District - Cartersville Tennessee Mountain District - Atlanta Usper Occusiere	General Permit Covered Facility Mining and Processing Facilities Industrial General Permit Covered Facility Mining and Processing Facilities Industrial	Privately Owned Facility In Effect Corporation In Effect	2021-07-21 2021-08-01	2021-08-01 2021-08-01		1423 1423	1423	0.146895	34.939882 33.533453	-85.115686 -84.215339	67 Lovinseood Rd. Rinseold. Ge. Mining and Processing Facilities 3925 North Henry Bladitackbris Mining and Processing Facilities
Cornelia, City of (Cornelia WTP) North Georgia Church of God (Lessoy Retreat Center WPCP)	GAGG40107 GAU330613	Comella Lawrenceville	Habersham Banks	Wastewater Regulatory Progra: Chattahoochee Northeast District - Athens Sayannah	General Permit Covered Facility, General Water Treatment Plan: Municipal Individual State Issued Permit II. Land Application System Municipal	Municipality in Effect Privately Owned Facility in Effect	2020-12-31 2020-07-23	2021-01-01 2020-08-01	2025-12-31 2025-02-28		1423 4941	1.7 0.0358	34.534493 34.308229	-83.512325 -83.425945	5439 Camp Creek Rd, Cornella , General Water Treatment Plant 962 Parkside Walk LamsLawnen Land Application System
Waters Combustion Makeralin, LLC Discribinging Quanty Commiss, Clay of [Commiss Will"] North Georgia Church of Good Jugger y Retrieval Center WPCP) Herly Advanced Makerisidis Verophyment Center Carrolli County Schools (10% Nics Middle School WPCP) Heard County Schools (10% Nics Middle School WPCP) Heard County Water Authority (10% Nics Middle School WPCP) Heard County Water Authority (10% Nics Middle School WPCP)	GAG300021 GAGG0027 GA030013 GA030002 GA030061 GAG640020	Savannah Temple	Chatham	Wastewater Resulatory Proera: Saxannah Mountain District - Atlanta Tallapoosa	Georal Fermit Coursel Facilité, Michael and Processor le celleire industrial Georal Fermit Course (Early, Section 1997), and the control fermit Course (Early Coursel Fermit Coursel Fermit Coursel Fermit Coursel Fermit Coursel politiques (Fermit Fermit F	Animal Feeding Operation in Inflect Animal Feeding Operation in Office Plovately Owned Sacility in Inflect Marcipal or Marcipal in Inflect Privately Owned Sacility in Inflect Privately Owned Sacility in Inflect Marcipal or Water Datest Marcipal or Inflect Marcipal or Water Datest Marcipal or Inflect In	2020-04-16 2019-03-11	JULY-08-01 2021-08-01 2021-01-01 2023-08-01 2023-08-01 2023-08-01 2021-01-01 2020-09-01 2028-03-01 2028-11-01	2005-07-31 2005-12-31 2005-02-38 2005-08-30 2004-03-31 2005-12-31	2621 8211 4941	2621 8211 4941	1.7 0.0258 0.3 0.0114 1.0 432 0.50 0.49 0.00	24,930682 23,533452 24,534462 34,506229 22,110318 23,700744 22,279825 23,669419 23,666422 23,201682	-81.143590 -84.969442	240 Day (Orlinomino, Ca. 20 Annual Rending Operations (SPICE), General LM 40(1) 2000A(1) Wit Insurament El Familia Can Alexa and Promising SPICE(Spiceral LM 40(1) 2000A(1) El Star Coperation (Can Alexa Common Annual Common A
Heard County Water Authority (Steve Lipford Creek WTP) Mill Shoals Hydro Company		Franklin Conyers	Heard Rockdale	Wastewater Resulatory Proera: Chartshoochee Wastewater Resulatory Proera: Octrulgee	General Permit Covered Facility General Water Treatment Plant Municipal General Permit Covered Facility General Cooling Water Industrial	Municipality in Effect Privately Owned Facility in Effect	2020-12-21 2020-07-14	2021-01-01 2020-09-01				1.0 432	33.279825 33.689419	-85.097768 -83.990438	200 Waterworks RdFrankin . G. General Water Treatment Plant 1755 Main St NEConvers . GA 3: General Cooling Water
Mill Shoulk Hydro Company Douglavdille-Oosglax (County Water & Sewer Authority (South Central Reuse WRF) Senoia, City of (Senoia WPCP)	GA0220057 GA0220135	Douglawille Senola	Douglas Cowets	Wastewater Resulatory Proera Chattahoochee Mountain District - Atlanta Flint	Individual State Issued Permit II Land Application System Municipal Individual State Issued Permit II Land Application System Municipal	Municipal or Water District in Effect Municipal or Water District in Effect	2018-02-01 2018-10-09	2018-03-01 2018-11-01	2023-02-28 2023-10-31	4952 4952 1422	4952 4952 1422	0.50 0.49	33.646472 33.301082	-84.753055 -84.564544	SGSG Fouts MII Rd. Douglasville POTW 74 Andrews Riv. Senois. Georal Land Application System
Service, Cay of Execute WEVC? Valued Mathematic Ca, Life Deepard Clearing Valued Mathematic Ca, Life Deepard Clearing Valued Mathematic Cay Life Deepard Clearing Valued Cay of Commissioner (Valued Cay of Carried Carried Cay of Carried	GAG300034 GAJ020176	Aragon Watkinsville	Polk Oconee	Mountain District - Carteroville Coosa Northeast District - Athens Oconee	General Primert Courted Facility Month and Processing Facilities Indicated I	Carporation Markingular Water Datatet Animal Freeding Operation In Office Animal Freeding Operation In Office Carporation Markingular Water Datatet In Office Parvasky Overal Scality Freeding F	2021-07-21 2019-06-19	2021-08-01 2019-07-01	2026-07-31 2024-06-30		1422	0.00		-85.057899 -83.497979	327 To an instruction, C. S. M. Morage of Procuring Estimate 327 To an instruction, C. S. M. Morage of Procuring Carlina 327 Construction State Carl, A state of an instruction of Carlina State Carli
Harrison Dairy AmeriPride Services, Inc. (Watkinsville Facility)	GAI020176 GAG920041 GAP050114	Crandall Watkinsville	Murray Oconee	Mountain District - Carteroville Coosa Wastewater Resulatory Proets Oconee	General Permit Covered Facility General LAG AFO (300 to 1000) Industrial Industrial Industrial Industrial	Animal Feeding Operation In Effect Privately Owned Facility In Effect	2019-02-11 2018-04-20	2012-09-01 2013-04-01 2013-04-01 2013-05-01 2013-05-01 2013-06-01 2013-06-01 2013-08-01 2013-08-01 2013-08-01	2024-06-20 2024-03-21 2022-04-30	0241 7213 2048 4952 1455 4941	0241 7213,7218 2048,2077 4952 1455 4941		33.900041 34.955100 33.865640	-84.779500 -83.413564	327 Green MII RoadCrandell. Animal Feeding Operations (NPOIS), General LAS AFO (200 to 1000 AU) 1081 Experiment Station Rd. W. Pretreatment.
Tyson Poultry, Inc., River Valley Ingredients Henry County Water Authority (Walnut Creek WRF)	GA010572 GA020137 GA0201321 GAGG40112 GA0310917	Cumming McDenough	Forsyth Henry	Wastewater Resulatory Proera: Chattahoochee Wastewater Resulatory Proera: Octuigee	Individual State Issued Permit II Land Application System Industrial Individual State Issued Permit II Land Application System Municipal	Corporation in Effect Municipal or Water District in Effect	2019-05-23 2018-12-14	2029-06-01 2019-01-01	2034-05-31 2022-12-31 2022-09-30 2025-12-31 2034-07-31	2048 4952	2048,2077 4952	8.0	21.00560 22.482092 23.482093 23.022488 23.250869 24.241228 23.781639 23.067550 20.879430	-84.053129 -84.037616	4990 Leland Dr. Cummins. Geo: Land Application System 1692 N Ola Rd. McDonoueh. Ge: Land Application System
Thiele Kaolin Company - ICI Jefferson County Mines Griffin, City of (Harry Simmons WTP)	GA0050321 GAGG40112	Deepstep Griffin	Jefferson Spalding	Wastewater Resulatory Proetal Savannah Wastewater Resulatory Proetal Flint	NPDES Individual Permit NPDES Industrial General Permit Covered Facility General Waster Treatment Plant Municipal	Privately Owned Facility in Effect Municipal or Water District in Effect	2022-04-01 2020-12-21	2022-06-01 2021-01-01	2023-09-30 2025-12-31	1455 4941	1455 4941		33.032438 33.250869	-82.959332 -84.288211	95G Veal Road, Depoting, Geor NPDES 229 North Expressivas: Griffin, - General Water Treatment Plant
	GAP050265	Gaineraille Dawson	Forsyth Terrell	Mountain District - Carteroville Chattahoochee Wastewater Resulatory Proera: Flint	Individual State Issued Permit () Land Application System Municipal Individual III Permit (Non-NPDI Pretreatment Industrial	Privately Owned Facility In Effect Corporation In Effect	2019-07-12 2022-04-22	2029-08-01 2022-05-01	2027-04-30	2076	2076-2079-0723	0.0315	34.241228 31.781639	-83.980735 -84.448032	Vanne Savern RdGainesville , GA Land Application System 715 Martin Luther King Jr Crclav Pretreatment
Walters Farms Messer Dairy Inc.	GAG940007 GAG920024	Ramesville Boston	Lamar Thomas	West Central District - Macon Flint Southwest District - Albany Suwannee	General Permit Covered Facility General LAG AFO (> 2000 AU) Industrial General Permit Covered Facility General LAG AFO (300 to 2000) Industrial	Animal Feeding Operation in Effect Privately Owned Facility in Effect	2019-02-11 2019-02-11	2019-06-01 2019-06-01 2010-02-01	2024-03-31 2024-03-31	2076 0291 0241 4953 2262 4231	0291 0241		33.067550 30.879430	-84.077370 -83.749440	17G Walters Rd. Stamesville. Go.: Animal Feeding Operations: (NPDIS). General LAS APO b: 1000 AUI 7187 State Rd. 33, Boston, Geo. Animal Feeding Operations (NPDIS). General LAS APO (100 to 1000 AU)
Stillwater Coves Community Association LLC (Stillwater Coves WPCP) Yates Bleachery Company	GAG278067 GAG200018	Graball FLINTSTONE	Lincoln Walker	Northeast District - Athens Savannah Mountain District - Cartenyille Tennessee	General Permit Covered Facility General Subsurface Municipal General Permit Covered Facility General Cooling Water Industrial	Corporation In Effect Privately Owned Facility In Effect	2020-01-15 2020-07-14	2020-02-01 2020-09-01	2025-01-31 2025-08-31	4953 2262	4953 2262 4231	0.116 .018 0.1	31.935000 34.942300	-82.558889 -85.351800	Southside of Graball Road and I General Subsurface SQ3 FLINTSTONE ROADRUNTST General Cooling Water
Yates Bleachery Company Howard Sheppard, Inc. Fieldale Farms Corporation	GAG200018 GA9050252 GA3020080	Garden City Murrayville	Chatham Hall	Containment annual	General Permit Covered Facility General Cooling Water Industrial Individual IU Permit (Non-NPOI Pretreatment Industrial Individual State Issued Permit II Land Application System Industrial	Carpension in Effect Ploutely Count Scality in Office Manicipality in Office Ploutely Count Scality In Office Carpension Admit Scality in Office Admit Scality in Office Admit Scality in Office Ploutely Count Scality Ploutely Count Scality Ploutely Count Scality In Office In	2018-08-22 2019-05-28	2005-02-01 2018-03-01 2018-03-01 2018-03-01 2018-03-01 2018-03-01 2018-03-01 2018-03-01 2018-03-01 2018-03-01 2018-03-01 2018-03-01 2018-03-01 2018-03-01	2023-09-30 2024-05-31				32.122231 34.417909	-81.172845 -83.925357	SOJ FLINTSTONE ROADSLINTST. General Cooling Water SSJ7 Export BMC, Garden CRp. Protreatment SLGT Temport BMC, Garden CRp. Protreatment SLGT Thempoon Briden RM. Mar. Land Application System
Washington, City of (Skall Shoals WTP) Davisbono, City of (Davisboro WPCP)	GAGGA0111 GA0000291 GAGG20007 GAGG20007 GAPEG0334 GA0010457 GA0019420	Washington Davisboro	Wilkes Washington	Wastewater wastancov protest Christmoorne Wastewater Raudatov Protest Sawannah East Central District - Augusta Openche Coastal District - Rausweck Satilia Mountain District - Carterville Chattahoochee Coastal District - Rausweck Satilia Wastewater Rauswack Sawannah Wastewater Rauswack	General Permit Covered Facility General Water Treatment Plant Municipal NPDES Individual Permit NPDES Municipal	Municipality In Effect Municipality In Effect	2020-12-31 2020-06-25	2021-01-01 2020-07-01	2025-12-31 2025-03-31 2026-03-31 2025-03-31 2026-05-31 2026-05-31 2026-02-29	4941 4952 0291	4941 4952 0291 4952 2015 0254	2 0.5	23.755943 22.975109 21.468670 34.658232 22.769206 22.289700 23.340746 23.321787 23.460419	-82.785188 -82.597034	SECT Transmiss blank file. As Land Application System 1 201 Day 100 Biology 1
Anderson Farms UHS Of Delaware, Inc (Black Bear Lodge WPCP)	GAG920047 GAG278097	Nicholis Sautee Nacoochee	Ware White	Coastal District - Brunswick Satilla Mountain District - Cartersville Chattahoochee	General Permit Covered Facility General LAS AFO (300 to 3000) Industrial General Permit Covered Facility General Subsurface Municipal	Animal Feeding Operation in Effect Privately Owned Facility in Effect	2019-02-01 2020-01-15	2029-06-01 2020-02-01	2025-01-31		0291 4952	0.0299	31.468670 34.658333	-83.721250	7149 Nails Road Nicholls, Geon Animal Feeding Operations (NPOISS), General LAS AFO (300 to 1000 AU) 310 Black Bear RiderSautee Na General Subsurface
N.W.Fries (Sylvania Debone) Tyson Farms, Inc. (Oglethorpe Hatchery)	GA9050334 GA9010457	Sylvania Oglethorpe	Screven Macon	Coastal District - Brunswick Savannah Wastewater Resulatory Proera: First	Individual III Permit (Non-NPDI Pretreatment Industrial Individual State Issued Permit II Land Application System Industrial	Privately Owned Facility In Effect Industrial In Effect	2023-06-23	2019-06-01 2022-07-01	2024-02-29 2026-02-29	2015 0254	2015 0254	e	32.769306 32.289700	-81.670138 -84.093200	S75 Industrial Park Rd. Saksnia. PGTW, Pretreatment 1040 Jake Smith Rd. Celethoros Land Application System
Vogtle Electric Generating Plant, Units 3 & 4 T & W Farms Inc. #1	G4G920033	Waynesboro Extonton	Burke Putnam	Wastewater Resulatory Proera: Savannah Northeast District - Athens Oconee	NPDES Individual Permit NPDES Industrial General Permit Covered Facility General LAS AFO (200 to 1000) Industrial	Corporation in Effect Animal Feeding Operation in Effect	2019-02-11	2021-12-01 2029-06-01 2020-06-01	2026-01-30 2026-03-31 2025-05-31	4911 0241	4911 0241 4952		33.140766 33.321787	-81.769929 -83.731091	7821 River Road/Blannesboro , I NYOES 384 Lower Harmony Rd. Eatonth Animal Feeding Operations (NYOES), General LAS AFO (200 to 1000 AU)
Foshall Investors, LLC (Foshall Resort & Sporting Club WPCP)	GAG278065	Douglavville	Douglas	Mountain District - Adjusts Operchee Mountain District - Atlanta Chattahoochee	General Permit Covered Facility General Subsurface Municipal	Privately Owned Facility In Effect	2020-01-15		2025-01-31	7997		0.025	23.579341	-84.814495	SUL NOVINGO CAMAR REMODELLE POLITICATION SYSTEM 8000 Casos Ferry Road Doubles General Substrace
Intelexación Company (Myrick) Milledgreille, City of (armes A. Saugh WTP)	GAGGGGGA GAGGGGGA	Miledgruille	Baldwin	Wastewater Resulators Occure	General Permit Covered Facility General Waster Treatment Plant Municipal	Municipality in Effect Municipality in Effect	2020-02-01 2020-12-21	2021-01-01	2025-08-31 2025-12-31 2026-02-28	4941	4941 4941	0.05 0.025 0.58 34.5 30.7	32.10444 33.30330	-83.212778 -83.212778	Unmanderidate Levi Centrole Indus. 218 Barrows Ferry RoadMilled General Water Treatment Plant School Charles State (1997)
Handle from Competion Washington, Conf. July Alline, MRT 1 Address from Competion Advance from Competion (Competion of Competion of Com	GADZIOLES GADZIOZES GADZIOZES GADZIOZES GADZIOZES GADZIOZES GADZIOZES GADZIOZES GAZZIOZES GAZZIOZES GAZZIOZES	Gaineraille	Hall	Castal Detect - Secured Castal Detect - Secured Castal Detect - Secured Castal	Indicated Control Cont	Privately Owned Sacility Privately Owned Sacility Marcipality Privately Owned Sacility In Effect Occupation In Effect Marcipality Privately Owned Sacility In Effect Marcipality In Office In Interest Occupation In Effect Occupation In Effect Occupation In Effect Occupation In Effect Occupation In Interest Occupation In Interest Occupation Interest I	2020-01-15 2018-02-13	2002-04-01 2002-04-01 2003-04-01 2003-02-01 2003-02-01 2003-03-01 2003-03-01 2003-03-01 2003-08-01 2003-08-01	2005-01-31 2003-02-28 2004-02-31 2006-07-31 2002-01-30 2002-02-31	3015 0254 4911 0241 4952 7997 1455 4941 1455 6552 6552 6552 2368 1423	1855 4941 1855 6552,6952 6552 2048 1423 2241 4952	0.01023	23.579341 23.319444 27.303781 34.276513 25.603879 34.500613 21.447105 21.066215 21.066215 21.066215 21.066215 21.066215 21.066215 21.066215	-83.811458 -83.643478	BBCO come invest settliculum Comerci Standarde Alla Standarde Standarde Al
Pilgrim's Pride Corporation (Ranger Feed Mill) Martin Marietta Materials Inc. (Torona Custral)	GA0050282 GAG300008	Ranger	Gordon Excette	Mountain District - Carteroville Coosa Mountain District - Atlanta Dise	NPDES Individual Permit NPDES Industrial General Dermit Counsed Section Minimum and Encounter Sections Industrial	Corporation in Effect	2019-10-07 2021-07-29	2019-11-01	2024-10-31	2048	2048 1473	0.0070	34.500613 33.447105	-84.710129 -84.614935	877 US Hahluan 411 SERamer - NOCES 345 Devision of Ref. Tunner, Gen. Militims and Devision Services
Harmony Grove Daily Farm, LLC	GAG930067 GAV720348	Waynesboro Mr.Rae	Burke Telfair	East Central District - Augusta Savannah Southaust District - Albana Ormolesa	General Permit Covered Facility Animal Feeding Operations (NF Industrial Institute at Season Institute and Season Institute and Season Institute at Season Institute at Season Institute at Season Institute at Season Ins	Corporation in Effect	2021-09-01	2021-09-01	2022-11-20		0241 4957	0.01023 2.0 0.0070 0.22 0.092 1.75	33.096330 32.095815	-82.166020 -82.966307	4097 GA 80 WWW.prebono, GA Arinal Feeding Operation (NPDIS), General LAS AFO (> 1000 AU), General LAS AFO (300 to 1000 AU), NPDIS 50 AU (1000 AU), NPDIS 50 AU (
N G Purvis Farms - Mossland Farms PPG Architectural Coatines. LLC r/o PPG Architectural Coatines. LLC	GAG920092 GAJ010362	Stephens Oakwood	Oglethorpe Hall	Coastal District - Brunswick Savannah Wastewater Resulatory Proets Chattahoochee	General Permit Covered Facility General LAS AFO (200 to 1000.) Industrial Individual State Issued Permit II. Land Application System Industrial	Privately Owned Facility in Effect industrial in Effect	2019-02-11 2019-10-21	2019-08-01 2019-11-01 2010-08-01	2024-02-31 2024-10-31	4952 0291 2851	0291 2851		33.764740 34.211700	-83.078640 -83.896500	S41 Sims Cross Road Stephens. General LAS AFO (300 to 1000 AU) 4351 West White Road. Calevo Land Application System
TenCate Protective Fabrics (Southern Mills, Inc.) Gwton, City of (Gwton WPCP)	GA3210578	Molena Guston	Upson Efforham	Care Direct - Security	Individual State Issued Permit II. Land Application System Industrial Individual State Issued Permit II. Land Application System Municipal	Corporation in Effect Municipal or Water District in Effect	2020-07-10 2021-10-20	2020-08-01 2021-11-01	2025-07-31 2026-10-31			0.4 0.51 0.146 0.01		-84.490800 -81.474812	1663 Lawrence RdVolens . GA. Land Application System Riverside DriveGuston . GA 313 Land Application System
Gayton, City of (Gayton WPCP) Foreigh County Department of Water and Sewer (Parkstone at the Bridges WPCP) Dalton Utilities - Riverbend Land Application Site	GA1040010 GA1030936 GA1020056	Cumming Dalton	Forsyth Whitfield	Mountain District - Cartenville Coosa Mountain District - Cartenville Coosa	indicidudal false insued Ferrent S. Land Agaltzarion Sperren Municipal Indicidudal false insued Ferrent S. Land Agaltzarion Sperren Municipal Indicidudal false insued Ferrent S. Land Agaltzarion Sperren Municipal Indicidudal false insued Ferrent S. Land Agaltzarion Sperren Municipal Indicidudal false insued Ferrent S. MONES Municipal Indicidudal false insued Ferrent S. Land Agaltzarion Sperren Municipal Indicidudal false insued Ferrent S. Land Agaltzarion Sperrent Municipal Indicidudal false insued Ferrent S. Land Agaltzarion Sperrent Municipal Control Ferrent Covered Cacifus Covered Protection Sperrent Secretarion Sperrent Secretario Spe	Maricipal or Water Dates: Causing Coursement in Effect Maricipality in Effect Maricipality in Effect Maricipality in Effect Privately Counced Facility in Effect Maricipality Counced Facility in Effect Maricipality Counced Facility in Effect Maricipality Owned Facility in Effect Causing Councement in Effect Causing Counced Facility in Effect Privately Owned Facilit	2019-08-21 2015-10-13	2001-1-0-01 2001-0	2024-08-31	6552 6552 6552 6552 6552 6552 6552 1423 7033 2879 2015 6552 6552 1422 2013 6552 6552 6552 6552 6552 5552	4952 4952 4952		32.266271 34.200204 34.725664 31.227665 32.200500 32.600600 34.618897 31.866676 34.006181 32.5773110 34.128152 33.847085 31.537782	-84.174268 -84.924789	SIGI Laware Medicine C. C. Lawf polylation System State Control Contr
Dalson Utilities - Workshend Land Application Cities Brantley Courty Seader of Excision (Waynewill Sel Elementary School WPEPS) Service, City of Reg. Creek WPEPS Service, City of Sea, Creek WPEPS Service, Courter's Association, Inc., 199-Ranch in the Mountains WPCPS Herselfler, City of Fightin's Noise Cerporation	GAC278095 GA0300298 GAC300037 GA0300072 GAG300005 GA9000073 GA3200074 GA3200186 GAG300075	Waynesville Senola	Brantley Cowets	Coastal District - Brunswick Satilla Mountain District - Atlanta Flint	indukada Esta huma Fermil Lu Aus Appticas System Manipul Manip	School District in Effect Municipality in Effect	2020-01-15 2022-05-18	2020-02-01 2022-06-01	2005-01-31 2005-05-31 2005-05-31 2005-07-31 2005-07-31 2006-07-31 2006-03-31 2006-03-31 2006-07-31	4952 4952	4952 4952	0.0122	31.227565 33.299920	-81.790835 -84.538701	5726 Old Wavnersille RdWavne General Subrurface 3363 GA-76Serola , GA 20276 POTW/NPDES
Columbus Quarry, LLC Ranch Owner's Association, Inc. (R-Ranch in the Mountains WPCP)	GAG300037 GA030972	Columbus Dahlonega	Muscogee Lumplin	West Central District - Macon Chattahoochee Mountain District - Cartenville Chattahoochee	General Permit Covered Facility Minine and Processine Facilities Industrial Individual State Issued Permit II Land Application System Municipal	Privately Owned Facility in Effect Private Institutional Developme in Effect	2021-07-21 2018-07-31	2021-08-01 2018-09-01	2026-07-31 2023-08-31	1423 7033	4952 4952 1423 7033 2879 2015 4952 4952 1422 2013	4.32 0.1	32.600690 34.618897	-84.944393 -83.968018	2001 Smith RdColumbus . GA 21 Mining and Processing Facilities 65 R Ranch Rd. Dahloness. Geo
Hinesalle, City of Pilgrim's Pride Corporation	GAG820005 GAP050073	Hinesulle Elberton	Liberty Elbert	Coastal District - Brunswick Savannah Northeast District - Athens Savannah	General Permit Covered Facility General Pesticides Municipal Individual III Permit (Non-NPDI Pretreatment Industrial	Municipality in Effect Privately Owned Facility in Effect	2021-07-20 2021-12-17	2021-08-01 2022-01-01	2026-07-31 2026-12-31	2879 2015	2879 2015	0.48 0.630	31.946676 34.098181	-81.595459 -82.838512	115 East MLK.ir Drivelinesville General Pesticides 1129 Old Middleton REElberton Pretreatment
Pagnets visual Corporation Butler, City of (Butler WPCP) Forsyth County (Braker WRF & James Creek WRF) Martin Marietta Materials, Inc. (Paulding Quarry)	GAJ020074 GAJ020186	Butler Suwanee	Taylor Forsyth	Wastewater Resulatory Proeral Flint Mountain District - Carteny/lile Chattahoochee	Individual State Issued Permit II Land Application System Municipal Individual State Issued Permit II Land Application System Municipal General Permit Covered Facility Mining and Processing Facilities Industrial	Municipal or Water District In Effect County Government In Effect	2021-03-23 2017-01-05	2021-04-01 2017-02-01	2026-03-31	4952 4952	4952 4952		32.573110 34.128152	-84.221423 -84.123769	195 Roberts Havilistier - GA 23: POTW,Land Application System 1224 Swallowtail Dr.Savanne - I. Land Application System
	GAG300075 GAP050130	Dallas Alma	Paulding Bacon	Mountain District - Carteroville Coosa Coastal District - Brunswick Satilla	General Permit Covered Facility Minine and Processine Facilities Industrial Industrial Industrial Industrial	Privately Owned Facility In Effect Privately Owned Facility In Effect	2021-07-21 2022-01-21	2021-08-01 2022-02-01	2026-07-31 2026-05-31	1422 2013	1422 2013	7.75 0.225 1.5 2.0 0.04	22.847085 21.537782	-84.927628 -82.440577	112 Cuarry Cr. Dallas, Georeia. Mining and Processing Facilities 927 GA Hishway 22 Ekima . GA. Pretreatment
Hogansville, City of (Hogansville WPCP) Hinesville, City of (UV Road WRF)	GA0050218 GA0050301	Hogansville Hinesville	Troup Liberty	Wastewater Resulatory Proera: Chattahoochee Wastewater Resulatory Proera: Savannah	NPDES Individual Permit NPDES Municipal NPDES Individual Permit NPDES Municipal	Municipality In Effect Municipality In Effect	2020-07-21 2021-05-28	2020-08-01 2021-06-01	2025-07-31 2026-05-31	4952 4952	4952 4952 5282	1.5 2.0	33.174622 31.849139	-84.928881 -81.637564	Hehtower Road-kosanoville - G. POTW,NPDES 623 IV Road, Hinsoville - Georeis NPDES
Jinsung Georgia, LLC Burktown, LLC (Burktown WPCP)	GAP050291 GAG278206	Flowery Branch Statesboro	Hall Bulloch	Wastewater Resulatory Proera: Chattahoochee Wastewater Resulatory Proera: Ogsechee	Individual III Permit (Non-NPDI Pretreatment Industrial General Permit Covered Facility General Subsurface Municipal	Corporation in Effect Privately Owned Facility in Effect	2020-04-27 2020-01-15	2020-05-01 2021-09-22	2025-04-30 2025-01-31			0.04	34.212184 32.145405	-83.919297 -81.715833	SIBS Rafe Banks CriseFlower Pretreatment 119 Savannah Avenue. Statesbc General Subsurface
Normalis, Cay of DY Mass (WS) Internal Consolous, Line on MICP) Five Right Faires. Construct, Cay of Circulative WOCP) Rickly Setters. Construct, Cay of Circulative WOCP) Rickly Setters. Life Exercit Constry Quarry) Rickly Setters. Life Exercit Constry Quarry) Couls Neidigic Consolous, Life Exercit Construction Couls Neidigic Consolous, Life Consolous, Cay Setters (Setters Consolous, Cay Setters) Southern Septic Solutions, Life Consolous, Life Setter Cons	GA0300130 GA030018 GA030001 GA030001 GA030001 GA030008 GA030008 GA030001 GAG00001 GAG00001	Crawford	Oglethorpe	Northeast District - Athens Oconee	Indicated and Pervet New WORD Presentance MOSCs Vehicular Present New York Moscs Vehicular Present New York Moscs Vehicular Present New York Moscs Vehicular Presentance Indicated and Present New York Moscs Vehicular Presentance Moscs Vehicular Vehicular Vehicular Moscs	Privately Owned Sacility Advicepanty In Office Advicepanty In Office Corporation In Office Corporation In Office In Office In Office Privately Owned Sacility Privately Owned Sacility In Office Corporation In Office	2019-04-20	2018-05-01	2006-05-31 2006-05-31 2006-05-31 2006-06-31 2005-06-31 2006-07-31 2006-07-31 2006-07-31 2006-07-31 2006-07-31 2006-07-31	0291 4952 1423 1459 1446 7699	0291 4952 1423 1459 1446 7699 1423	0.175	31.537902 31.174622 31.860139 34.212184 32.145465 31.502559 33.881103 32.521241 30.716600 22.556825 34.865419 31.532800	-83.166802	SET Gettleman to Zilom, G. A. Prostructure SET Gettleman to Zilom, G. A. Prostructure SET Friend, Settleman to Settleman t
Rocky Bottom, LLC (Carroll County Quarry) Viola Farms Mine	GAG300091 GAG300039 GAG100032	ATTAPULGUS	Carroll Decatur	Mountain District - Atlanta Chattahoochee Southwest District - Albany Ochlockonee	General Permit Covered Facility Mining and Processing Facilities Industrial General Permit Covered Facility Mining and Processing Facilities Industrial	Corporation in Effect Corporation in Effect	2021-07-21 2021-07-21	2021-08-01 2021-08-01	2026-07-31 2026-07-31	1459	1423 1459	0.175 0.5 2.4 10	33.521241 30.716600	-84.550000	Black Drt RoadWhitersbure. CA Mining and Processing Sacilities DONALSON FARMS ROADATTA! Mining and Processing Facilities
Southern Septic Component LLC Common LLC Com	GAGG20014 GAGG20031	Lavonia	Hart Former	Northeast District - Athens Savannah	General Permit Covered Facility Domestic Septage Municipal Covered Facility Domestic Septage Municipal	Privately Owned Facility In Effect	2019-05-03	2019-07-01 2019-07-01	2024-06-30	7699	7699 1433	10	34.456419	-83.062953 -83.062953	951 Shidey Road Lavonia - GA-30 Domestic Septage 951 Shidey Road Lavonia - GA-30 Domestic Septage 100 Debber Charles Road Lavonia - GA-30 Domestic Septage
Coleman Environmental, LLC (Village at Mountain Ridge WPCP)	GA3030769	Cumming	Forsyth	Mountain District - Carterville Chattahoochee	Individual State Issued Permit II Land Application System Municipal Individual State Issued Permit II Land Application System Municipal Individual State Issued Permit II. Land Application System Municipal Individual State Issued Permit II. Land Application System Municipal General Permit Covered Facility. General LAS AFO (1800 to 1800) Indiustrial	Privately Owned Facility In Effect	2022-01-20	2022-02-01	2027-01-31 2025-11-30	6552	6552	0.035 0.64 0.090		-84.053039	6889 Cross Roads Rd. Curreina Land Application System
Effingham County Board of Commissioners (Industrial Park WRF)	GA030722 GA020032 GAG920052	Meldrim	Effingham	Coastal District Ogeochee	Individual State Issued Permit () Land Application System Municipal General Permit Counted Pacific General (46 ACC) 200 to 1000 i Industrial	Privately Owned Facility in Effect Municipality in Effect Animal Feeding Operation in Effect	2019-07-23	2019-08-01		6552 4952 4952 0241 2048	4952 4952 0241		33.771623 32.139698 33.949650	-81.384709 -87.302800	Bay Road, Meldrim, Georgia 31: POTW, Land Application System 5244 Eden Charch Broad Invited Application Coversions (MSDCS) General LAS ASD (2001) 1000 ALL
Harrison Poultry, Inc. (Crawfordville Feed Mill) Southbrook Dairy, LLC	GA1010038 GAG920063	Crawfordville Quitman	Tallaferro Brooks	Northeast District - Athens Savannah Southwest District - Albany Ochlockonee	Individual State Issued Permit II. Land Application System Industrial General Permit Covered Facility. Animal Feeding Operations. (NI: Industrial	Privately Owned Facility In Effect Corporation In Effect	2021-09-24 2017-12-01	2021-10-01 2021-07-01	2026-09-30 2022-11-30		2048,4212 0241	0.04	33.571180 30.715396	-82.913280 -83.679815	BA3 Lesinaton Rd NWCrawford: Land Application System 1961 Monument Church Road? Animal Feeding Operations (NPDES), General LAS AFO (> 1000 AU), General LAS AFO (100 to 1000 AU), NPDES
Volan-Medinini, Carpeni, ILL, Cissen Gaurri, agric vol. 1 The Nami Wester Group (L. Cissen Caper), agric vol. 1 The Nami Wester Group (L. Cissen Caper), agric vol. 1 The Nami Wester Group (L. Cissen Case Leadenbern West) (Strippen Cours) Based of Connectioners) Johnston West VIII (Strippen Cours) Based of Connectioners (L. Cissen Caper) (Strippen Cours) (Stripp	GASMODIB GAGGIDDGI GAGGIDDGI GAGGIDDGI GAGGIDGIG GAPOSO146	Comment of the commen	Control of	Northean Editori - Albama Mourant District - Carlennia Brail Enthulance Mourant District - Albama Mourant District - Carlennia Good Mourant District	demonstrations Coursed Facility, General Life 400 Dills to 2000 included demonstrations Coursed Facility, General Life 400 Dills to 2000 included General Facility Coursed Facility, General Resident General Facilities (Facilities Resident General Facilities Coursed Facilities Coursed Water Facilities Musicipal General Facilities Coursed Facilities (Facilities Resident Facilities F	Gegenhammen stemmen in der	200-01 20	2003-12-01 2013-08-01 2013-08-01 2013-15-01 2013-07-01 2013-08-01 2013-08-01 2013-08-01 2013-08-01 2013-08-01 2013-08-01 2013-08-01 2013-08-01 2013-08-01 2013-08-01	2004-03-31 2006-09-30 2002-11-30 2005-12-31 2006-07-31 2004-03-31 2005-02-28 2005-12-31	4941 1472 1224 2284 4941 9711 4852 4941 8211 1298 1409 4852 5552	2048,4212 0241 4941 1422 0241 2286	0.04 0.124 0.22 0.70	21.198650 23.571180 20.712366 22.517959 24.458221 24.379650 23.741539 24.4627261 20.915120 24.627261 20.915120 23.102367	44.1077 44.1077 45.1077 46.107	BBIT Common Land Mc Carrons Land Application System All you have been present to the second system of the second
Martin Dairy LLP Venus Thread, Inc.	GAG920050 GAP050146	Bowersville Tallapoosa	Hart Haralton	Northeast District - Athens Savannah Mountain District - Carteroville Tallapoosa	General Permit Covered Facility General LAS AFO (200 to 2000) industrial individual IU Permit (Non-NPO) Pretreatment industrial	Animal Feeding Operation In Effect Corporation In Effect	2019-02-11 2020-02-06	2029-06-01 2020-03-01	2024-03-31 2025-02-28	0241 2294	0241 2286	70000	34.375650 33.741539	-83.038400 -85.297108	16OH Anlantch Road Bowersville Animal Feeding Operations (NPDES), General LAS APO (100 to 1000 AU) 191 W Atlanta StTallacoosa . G. Pretreatment
Big Canoe Utilizies Company Inc. (Blackwell Creek WTF) Camp Frank D. Mertill Staker Utilizies, LIC Optamizon Point/Neather Woods Subdivision WPCP)	GAGG00141 GA0010727 GA0020030	Marble Hill Dahlonega	Pickens Lumplén	Wastewater Resulatory Proeta Coosa Mountain District - Cartersyllie Coosa	General Permit Covered Facility General Water Treatment Plant Municipal Individual State Issued Permit II Land Application System Industrial	Privately Owned Facility in Effect Federal Facility (U.S. Governme in Effect	2020-12-31 2019-10-21	2021-01-01 2029-11-01	2025-12-31 2024-10-31 2027-01-31	4941 9711	4941	0.035	34.434082 34.627201	-84.289893 -84.104301	257 Whitiev RoadMarble HII . 6 General Water Treatment Plant Camp Wahsess Road Dahlone: Land Application System
		Valdosta Zebulon	Lowndes Pike	Southwest District - Albany Suwannee West Central District - Macon Rint	Individual State Issued Permit II. Land Application System Municipal General Permit Covered Facility. General Waster Treatment Plant. Municipal	Privately Owned Facility in Effect County Government in Effect	2022-01-21 2020-12-21	2022-02-01 2021-01-01		4952 4941	9711 4952 4941 8211 3281 1499 4952 6552		30.915130 23.103307	-83.255560 -84.346681	Guest Road and Mullians Road! Land Application System Midwav RoadZebulon . GA 3021 General Water Treatment Plant
Pile Courty Water & Exempty Authority (Midway Read WTF) Whiten Courty Shared of Execution (Midway Read WTF) Whiten Courty Shared of Execution (Midway) Interest Madrids, Inc., Marchael Int Generations) Research, Corp. Research, Corp. Research, Corp. Research William (Annual Marchael	GAG300053 GAG300070	Loganville Fortson	Walton Muscogee	Wind Central District - Misson - Rist Numbers of District - Allesin - Contralge - Wind Central District - Mens - Contralge - Wind Central District - Mens - Contralge - Canada District - Summerick - Saltal Numbers - District - Allesin - Coronage - Numbers - District - Allesin - Coronage - Mourhand District - Allesin - Coronage - Mourhand District - Allesin - Coronage - Coronage - Mourhand District - Canada - Coronage - Coronage - Mourhand District - Canada - Coronage -	General Private Coursel Each, General Water Features Bear Mackage Institutional Section Section 12 and applicate Section	Municipal or Water District in Effect Privately Owned Facility in Effect Privately Owned Facility in Effect	2019-01-17 2021-07-21	3031-01-01 2033-02-01 3021-08-01 2021-08-01 2036-12-01 2037-04-01 2037-03-01 2037-03-01 2021-01-01 2021-01-01 2021-01-01	2024-01-31 2026-07-31 2026-07-31	8211 3281	8211 3281	0.03 0.04 3.77 0.162 0.15 0.0137	13.103367 13.1852660 12.587217 24.410085 21.612276 23.424010 23.4260129 23.179260 24.627940 23.065651 20.000562 24.626554	-83.864960 -84.951300	Makes Anachamis CA 325 General Winter Presented Basel Mill Statumb Li Marcham General Marcham General Marcham San Charles San Marcham General Marcham San Charles San
Imerys Marble, Inc. (Marble HIII Operations) Broaton, City of	GAG300070 GA3220124	Marble Hill Broxton	Pickers Coffee	Mountain District - Cartenville Coosa Coastal District - Brunswick Satilla	General Permit Covered Facility Minine and Processine Facilities Industrial Individual State Issued Permit II Land Application System Municipal	Privately Owned Facility In Effect Municipal or Water District In Effect	2021-07-21 2006-11-16	2021-08-01 2016-12-01	2026-07-31 2021-11-30	1499 4952	1499 4952	3.77 0.162	34.430085 31.613276	-84.337758 -82.885396	9986 Hahway S3Marble Hill. G. Mining and Processing Facilities South Church Street. Broxton. 6 Land Application System
Pledmont Water Company (Reynolds Plantation WRF) Atlanta Area Council Boy Scouts of America (Bert Adams Cub Adventure Camp WPCP)	GAG278083	Greensboro Covington	Greene Newton	Northeast District - Athens Oconee Northeast District - Athens Ocmulgee	Individual State Issued Permit II. Land Application System Municipal General Permit Covered Facility. General Subsurface Municipal	Municipal or Water Chariet In Effect Privately Owned Facility In Effect Privately Owned Facility In Effect Municipality In Effect Privately Owned Facility In Effect Privately Owned Facility In Effect	2017-02-24 2020-01-15	2017-04-01 2020-02-01	2021-11-30 2022-03-31 2025-01-31 2022-02-28 2023-12-31	6552	6552	0.15	33.424910 33.469129	-83.211305 -83.864097	100 Lineer Loneer RdGreensbor Land Application System 218 Scout RoadCovinston . GA: General Subsurface
Newman Utilities (Mineral Springs WPCP - LAS) URI Camp Coleman WPCP	GA3020020 GA3030721	Newman Cleveland	Cowets White	Mountain District - Atlanta Chattahoochee Mountain District - Cartersville Chattahoochee	Individual State Issued Permit II Land Application System Municipal Individual State Issued Permit II Land Application System Municipal	Municipality In Effect Privately Owned Facility In Effect	2017-02-08 2018-12-14	2017-03-01 2029-01-01	2022-02-28 2023-12-31 2025-12-31	7032 4941	7032 4941	0.025	33.379260 34.657940	-84.855091 -83.863851	Pete Davis RoadNewran - GA 3: Land Application System 201 Camp Coleman Dr. Clevelas Land Application System
Lagrange, City of (Walter D. Williams, JR. WTP) Water Littley Management (Pine Banner WPCP) Orange Lake Resorts (Apple Mountain Resort (1) WPCP)	GAGG00113 GA020285 GA030772	LaGrange Savannah	Troup Chatham	Wastewater Resulatory Proera: Chattahoochee Coastal District - Brumwick Savannah	General Permit Covered Facility General Water Treatment Plant Municipal Individual State Issued Permit II Land Application System Municipal	Municipality in Effect Privately Owned Facility in Effect Privately Owned Facility in Effect Private Institutional Developme in Effect	2020-12-21 2020-11-19	2021-01-01 2020-12-01	2025-12-31 2025-11-30 2023-11-30			0.075 0.030 0.3	33.065051 32.080503	-85.091771 -81.250946	880 Cameron MB Bobusicaree. General Water Treatment Plant Near Intersection of 1-95 and I-80TW/Land Application System 200 Applement Ct, Clarkowsky. 1
M.F. & H. Textiles, Inc.	GAP050011 GAP050285	Butler	Taylor	Wastewater Resulatory Proera Flint	Individual Suffernit (Non-NPDE Pretreatment Individual IU Permit (Non-NPDE Pretreatment Indiustrial Indiustrial III Permit (Non-NPDE Pretreatment Indiustrial III Permit (Non-NPDE Pretreatment Indiustrial III Permit IN	Privately Owned Facility in Effect Privately Owned Facility in Effect Privately Owned Facility in Effect Carporation in Effect	2018-09-28		2023-09-30 2023-03-31	7011 2261	7011 2261	0.3		-84.259363	25 Billy Blut. Butler. Georgia. 31 Pretreatment
Benson's Bakery Aggregates USA, LLC - August Quarry Waco, City of Misco WPCP	GAG300088	Biogart Grovetown	Columbia	Wastewater Resulatory Proera Oconee East Central District - Augusta Savannah	General Permit Covered Facility Mining and Processing Facilities Industrial		2020-03-19 2021-07-21	2020-04-01 2021-08-01	2026-07-31	2053 1423	2053 1423	75000 5.75	33.949143 33.519779	-83.532115 -82.263131	134 Elder Stilosan , GA 20022 Protreatment SBGB Columbia RdGrovetown , Mining and Processing Facilities
Was, C.C. of Mann Wild Charles (That Canning Plant) Winner, C.C. of Morte WICF) Advanced Cray (Morte WICF) Advanced Cray (Morte WICF) Advanced Cray (Morte WICF) Advanced Cray (Morte WICF) Liberty County November Control Liberty County November Control Liberty County November Control Liberty County Winner & Gener Authority (Grant & Mort Stream WTF) Flory County Flore County (Mort Authority (Grant & Mort Stream WTF) Flory County Flore County (Mort Authority (Grant & Mort Stream WTF) Flory County Flore County (Mort Authority (Grant & Mort Stream WTF) Flory County Flore County (Mort Authority (Grant & Mort Stream WTF) Flory County Flore County (Mort & Gener Authority (Grant & Mort Stream WTF) Flory County (Morte County Count	GA01062 GA02067	Lyons Vienna	Toombs Dooly	Married District - Centre of Physics of Centre of Physics of Centre of Physics of Centre of Physics	Individual State Issued Fermit SL and splate Soft-Spettern Socialad State Issued Fermit SL and splate Soft-Spettern Socialad State Issued Fermit SL and splate Soft-Spettern Socialad State Issued Fermit SL and splate Spettern General State State Spe	Municipal or Water District In Effect Privately Owned Facility In Effect Municipality In Effect	2019-08-21 2017-06-26 2016-08-19	2017-07-01 2016-09-01	2024-08-31 2022-06-30 2021-08-31	4952 2092	4952 2092	0.1 0.42 1.6	33.707437 32.240704 32.099223	-85.215899 -82.327352 -83.777026	South West School Back See Of Oliveral Registerin Spens See The See Office Se
Anderson Pumping Service Alterioum Elizabine II C	GA1210612 GA1210	Dewy Rose	Hart	Northeast District - Athens Unknown	General Permit Covered Facility Domestic Septage Municipal	Privately Danad Facility in Diffect Manicipal Control Facility in Diffect Privately Danad Facility in Diffect Privately Danad Facility in Diffect Causey Government in Diffect Privately Owned Facility in Diffect Privately Owned Facility in Diffect Aminal Feeding Operation in Diffect Aminal Feeding Operation in Diffect	2019-06-03 2022-01-14	2017-07-01 2018-09-01 2018-09-01 2012-07-01 2012-08-01 2012-08-01 2018-08-01 2018-08-01 2018-08-01 2018-08-01	2022-06-20 2021-08-31 2024-06-20 2027-01-31 2026-07-31 2025-01-31	1711	1711	0.05	22 MODO 4 23 MODO 23 24 200023 24 MODE 24 24 MODE 24 24 MODE 24 24 MODE 24 25 MODE 24 26 MODE 24 26 MODE 24 27 MODE 24 27 MODE 24 28	-82.936422 -83.427000	1881 Shioh Church Roadbway Domestic Septage 214 W Marda Guldel Git 21420 Bastrastrant
Liberty County Miceguito Control Hishland Gates, LLC Hishland Gates Subdivision WPCP)	GAG820027 GAG278072	Midway Gaineraille	Liberty Hall	Coastal District - Brunswick Savannah Northeast District - Athens Ocones	General Permit Covered Facility General Pesticides Municipal General Permit Covered Facility General Suburface Municipal	County Government in Effect Privately Owned Facility in Effect	2021-07-20 2020-01-15	2021-08-01 2020-02-01	2026-07-31 2025-01-31	1711 3471 7342 4952 0241 4941 4941 2092 2297	7342 4952	0.02	31.942351 34.407500	-81.411050 -83.790000	836 Limerick Road-Vidway - GA General Pesticides 1000 Nicoone Road-Gainesville - General Suburface
Jumping Gally Dairy LLC Butts County Water & Sewer Authorite (General Bank Comment WITD)	GAGG20021 GAGGANNOS	Pauc Jackson	Brooks Butts	Southwest District - Albany Suwannee Wastewater Regulatory Program Complesse	General Permit Covered Facility General LAG AFO (200 to 2000) industrial General Permit Covered Facility General Water Treatment Bland Music'—	Animal Feeding Operation In Effect Municipality In Effect	2019-02-11 2020-17-31	2029-04-01 2021-01-01	2024-03-31	0241 4941	0241 4941		30.969120 23.311501	-83.721760 -83.86175	1114 Mamolia Church Rd Pavo Animal Feeding Operations (NPDIS) General LAS APO (100 to 1000 AU) 138 Water works Roadfackson. General Water Treatment Plant
Floyd County (Fulton Road WITP) King and Prince Seafood Corporation	GAGG60143 GA0039268	Kingston Brunswick	Floyd Glynn	Wastewater Resulatory Proma Coosa Coastal District - Brunswick Satilla	General Permit Covered Facility General Water Treatment Plant Municipal NPDES Individual Permit NPDES Industrial	Municipality In Effect County Government In Effect Privately Owned Facility In Effect	2020-12-31 2020-05-30	2021-01-01 2020-06-01	2025-12-31 2025-05-31	4941 2092	0241 4941 4941 2092 2297	0.820	34.266853 31.130852	-85.034048 -81.484362	215 Subser road Milliamon, G. General Water Treatment Plant 1 Kins and Prince Blvd. Bransel NPDCS
Sandler Nonwoven Corporation Colonial Pipeline Company (Atlanta Junction Facility)	GAP050344 GA3040028	Perry Austell	Houston Cobb	Wastewater Resulatory Proerai Ocrosligee Mountain District - Cartersville Chattahoochee	Genome Primet Courted Facility. Genome Water Franchischer Reits Moderplan MOSC stehende Franchischer Mosc Schriften Franchischer Mosc Schriften Franchischer Mosc Schriften Franchischer Mosc Schriften Franchischer Mosc Franchisch	Corporation In Effect Privately Owned Facility In Effect	2020-09-21 2020-05-27	2003-06-01 2003-07-01 2003-07-01 2003-08-01 2003-08-01 2003-08-01 2003-08-01 2003-08-01 2003-08-01 2003-08-01 2003-08-01 2003-08-01	2025-09-30 2025-06-30			.025 0.820 0.011899 0.065 0.1152 0.066 3 1.25 0.5	32.491201 33.857889	-83.761078 -84.628000	1 Gar and Printers and Enternal MICES All annual Sealands and 220 Printers and ESS Construction (1992 220 Printers an
Vulcan Materials Company, LLC (Grayson Quarry) Bluegrass Materials Company, LLC (Douglasville Quarry)	GAG300030 GAG300012	Grayson Douglanville	Gwinnett Douglas	Mountain District - Atlanta Ocmulgee Mountain District - Atlanta Chattahoochee	General Permit Covered Facility Mining and Processing Facilities Industrial General Permit Covered Facility Mining and Processing Facilities Industrial	Industrial Rock Quarry In Effect Privately Owned Facility In Effect	2021-07-21 2021-07-21	2021-08-01 2021-08-01		9423 9423 4952 4952	1423 1423 4952 4952	0.066	33.881055 33.734718	-83.891728 -84.785165	1055 Ocora RoadGravson, GA: Mining and Processing Facilities 6505 Bankhead Hev. Ocustasel Mining and Processing Facilities
Henry County Water Authority (Bear Creek WRF) Warrenton, City of (Warrenton WPCP)	GA0220095 GA0050223	Hampton Warrerton	Henry Warren	Mountain District - Atlanta Flint East Central District - Augusta Ogeechee	Individual State Issued Permit II Land Application System Municipal NPDES Individual Permit NPDES Municipal	Municipal or Water District in Effect Municipality in Effect	2022-08-31 2020-08-17	2022-09-01 2020-09-01	2006-07-21 2007-08-21 2005-08-21 2006-01-20 2006-07-21 2006-07-21	4952 4952	4952 4952	1.25 0.5	33.359126 33.398989	-84.344002 -82.675027	251 South Lee Road Namoton : POTW/Land Application System 74 Garland StWarreston : GA 30 NPDES
Dawson Cherokee Capital, LLC (Crystal Falls WPCP)	GAG300055	Dawsomille Ochlocknee	Dawson Thomas	Wastewater Regulatory Program Coosa Southwest District - Albany Ochlockonee	Individual State Issued Permit II Land Application System Municipal General Permit Covered Facility Mining and Processing Facilities Industrial	Privately Owned Facility In Effect Corporation In Effect	2021-11-17 2021-07-21	2021-12-01 2021-08-01	2026-01-30 2026-07-31	1459 1423	1459 1423	0.035	34.375700 31.000409	-84.236500 -84.059425	O Zandler Wav. Dawsonville. Ge. Land Application System 28990 GA 20chlocknee , GA 31: Mining and Processing Facilities
On On Corp or GA		Lithonia Blaircelle	DeKalb Union	Mountain District - Atlanta Ocmulgee Mountain District - Cartenville Tennessee	General Permit Covered Facility Minine and Processine Facilities Industrial Individual State Issued Permit II. Land Application System Municipal	Corporation In Effect Privately Owned Facility In Effect	2021-07-21 2015-12-30	2021-08-01 2016-01-01	2026-07-31 2020-12-31 2025-12-31			0.5 0.0426 0.015 0.026	33.713813 34.842088	-84.086846 -83.994836	2275 Turner Hill Rds.khonia . G4 Mining and Processing Facilities 136 Mountain Creek Boadfain: Land Application System 9425 Water Works RdPainterin Cadeballation Terrorment Plant 9425 Water Works RdPainterin Cadeballation Terrorment Plant
Harson Aggregates Southeast, LLC (Lithonia Pine Mountain Quarry) Crossing Creeks RV Resort WPCP	GA0330676							2021-01-01		4941					
sing and finous behinded (composition) and control and composition of the control and cont	GAU340032	Palmetto Newnan	Fulton Cowets	Wastewater Regulatory Progra: Chattahoochee Mountain District - Atlanta Chattahoochee	Individual State Issued Permit II Land Application System Municipal	Public in Effect	2019-04-18		2024-04-30	4941 4952	4952	0.026	33.293927	-84.895653	4075 Corinth RoadNewran, GA. POTW, Land Application System
Vulcan Materials Company, LLC (Uthia Springs Quarry) Dade Health & Rehabilitation Center (Dade Health & Rehabilitation WPCP)	GAG300019 GAG300019 GAG550155	Palmetto Newman Lithia Springs Trenton	Fulton Cowets Douglas Dade	Wastawater Regulatory Progras Chattahoochee Mountain District - Atlanta Chattahoochee Mountain District - Atlanta Chattahoochee Mountain District - Carterville Tennessee Wastawater Regulatory Chris	General Permit Covered Facility. Minima and Processina Facilities Industrial General Permit Covered Facility. Minima and Processina Facilities Industrial General Permit Covered Facility. General PID Monticipal NODES Industrial Survey MODES	Public In Effect Industrial In Effect Industrial In Effect Privately Owned Facility In Effect Manicipal or Water Private	2019-04-18 2021-08-01 2020-03-06 2018-03-04	2021-08-01 2020-06-01	2024-04-30 2026-07-31 2025-03-31	4952 1423 8051 4952	4941 4952 1423 8051,8361		33.769251 34.937483	-0. 127763 -0. 127763 -0. 127763 -0. 127063 -0. 12	4075 Corinth RoadNewran. GA. POTW, Land Application System 7420 Counts Line Sand, Lithia S. Minling and Processing Sactilities 1224 Highlawy 2012, Treation, Geregaria (No. Company Line Company Company (No. Company Comp
Vulcan Materials Company, LLC (Lithia Springs Quarry) Clade Health & Rehabilitation Center (David Health & Rehabilitation WPCP) Rockdale County Witter Resources (Evapping Shoals WPCP)	GA050002 GAG300019 GAG550155 GA050258	Palmetto Niveran Lithia Springs Trenton Conyers Cartersille Climax	Fulton Cowets Douglas Dade Rockdale Bartow Decatur	Mountain District - Atlanta Chattahoochee Mountain District - Cartersville Tennessee Wastewater Resulatory Proess Octrulgee	Labeles vients counté à soils justices infactures van Municipal labeles vients counté à soils justices infactures van Municipal labeles la labeles la suide fiernit à label de glaciation (yelles General Piernit Couvert facilité, Mariera and Processier Facilités industrial des la labeles de la labeles de la labeles de la labeles de la labeles de la labeles de la labeles de la labeles de la labeles de la labeles General Piernit Couvert facilité, General Piernité des Municipal General Piernit Couvert facilités (minima and Parquestain Facilités : Innéminée de la labeles de la labeles (minima la labeles de	Pinutary Counted Facility Chicago Control Facility District Counter Facility District Associativy Monarcy Counted Facility District Corporation Pinutary Counted Facility District Corporation Pinutary Counted Facility District Dis	2019-04-18 2021-08-01 2020-03-06 2018-02-01 2021-07-20 2021-07-21	2021-08-01 2020-08-01 2018-03-01	2024-04-20 2026-07-31 2025-03-31 2023-02-28	4952 1423 8051 4952 4959 1459	4952 1423 8051,8361 4952 4959 1459	0.026 0.007 3.0	33.769251 34.937483	-84.895653 -84.672554 -85.562721 -83.995656 -84.299000 -84.498656	4075 Carrieth Readlewarms CA POTIVILand Application System VDO Carrier the Small Lithins I Maring and Processing Facilities 1234 Highway 201, Treaten, Ges Ceneral RIO Class Same Rodonners General SHOTISM STATES (STATES) Class Same Rodonners (STATES) Class Sa
Vulcan Materials Company, LLC (Uthia Springs Quarry) Dade Health & Rehabilitation Center (Dade Health & Rehabilitation WPCP)	GAG300019 GAG300019 GAG550155	Lyone Vienne Mellen Mel	Tooste Tooste Tooste Liberty Libert	Visionwater Regulatory Progras Charishoochee Mourtain District - Allanta Charishoochee Mourtain District - Arbaria Charishoochee Mourtain District - Curterrolle Tenoressee Visionwater Resulatory Prosma Comalgine Visionwater Resulatory Prosma Coossi Southwest Direkt - Albany Ochhochenee	Judicia vietne Coverda Vezini, Guardini Waser inisiamene van Muciopal kolikula Islanda Permit La denglipatians kyazer Muciopal General Permit Coverda Faciliti. Minina and Processiar Facilities Industrial General Permit Coverda Faciliti. Mining and Processiar Facilities Industrial Ministry Coverda Permit Monte Management Ministry Coverda Faciliti. Mining and Processing Facilities Industrial General Permit Coverda Faciliti. Mining and Processing Facilities Industrial	Monato Apone Sensity	2011-06-16 (1) (2) (2) (2) (2) (2) (2) (2) (2) (2) (2	2021-08-01 2020-06-01	2024-04-30 2026-07-31 2025-03-31	4952 1423 8051 4952 4959 1459	4952 1423 8951,8361 4952 4959 1459		23.293927 23.769251 24.877482 23.599008 34.158100 20.742181	-84.895651 -84.672554 -85.562721 -81.995656 -84.279300 -84.408656	4075 Corinth RoadNewran. GA. POTW, Land Application System 7420 Counts Line Sand, Lithia S. Minling and Processing Sactilities 1224 Highlawy 2012, Treation, Geregaria (No. Company Line Company Company (No. Company Comp

Page 1 of 8

Sparkman Dairy LLC Chattworth Water Works Commission (Sumach Creek WTP)	GAGG00011 GAGG00004	Moultrie Chatsworth	Colquitt	Southwest District - Albany Ochlockonee Waxtewaster Resulatory Proems Cooks Wast Central District - Macon: Chartahoochee Waxtewaster Regulatory Proems Sammash Waxtewaster Resulatory Proems Ogsechee	General Permit Covered Facility, General LAS APO (200 to 2000) Industrial General Permit Covered Facility General Water Treatment Rear. Municipal Individual State Issued Permit II. Land Application System. Municipal General Permit Covered Facility, General Water Treatment Rear. Municipal	Animal Feeding Operation In Effect Municipality In Effect	2019-02-11 2020-12-21	2029-08-01 2021-01-01	2024-03-31 2025-12-31	0241 4941	0241 4941	a	31.224710 34.796844	-83.853610 -94.783178	2010 Boussen Chairy Mr. March Centrel LAS AND COST to 1000 AND 1019 Granter Charth Bildhartin Centrel Water Treatment Plate Industrial Park Stand. Custes. 1. Land Application Systems 1647 Tipe First Charther Land Control Water Treatment Plate 1647 Tipe First Charther Land.
spansman usery ut. Chatsusoft Waser Works Commission (Sumach Creek W79) Cuases-Onatahochee County (Chattahochee County Industrial Park WPCP) Elberton, City of (Elberton W79) Louisville, City of (Floratram WPCP)	GAGG60034 GA020224 GAGG60008	Cussetta Elberton	Chattahoochee Elbert	West Central District - Macon Chattahoochee Wastewater Resulatory Proesa Savannah	Individual State Issued Permit II. Land Application System Municipal General Permit Covered Sociity. General Water Treatment Plant Municipal	Municipality in Effect Municipality in Effect Municipality in Effect Municipality in Effect	2020-12-31 2028-04-20 2020-12-31 2022-01-26	2021-01-01 2018-05-01 2021-01-01	2025-12-21 2023-04-20 2025-12-21	4952 4941	4952 4941	0.0225	34.796844 32.310708 34.140023	-94.783178 -94.791953 -92.854588	Industrial Park Road, Cussetta. Land Application System MGT Filter Plant Crivelliberton, General Water Treatment Plant
Louisville, City of (Forstmann WPCP) Pauldine County Water System (Coopermine Road WPCP)	GA00503N3 GA020207 GAG100035	Louisville Hram	Jeffenon Pauldne	Wastewater Resulatory Proma Ogrechee Mountain District - Carteryville Chattahoochee	NPDES Individual Permit NPDES Municipal Individual State Issued Permit II Land Application System Municipal	Municipality In Effect Municipality Water District In Effect	2022-01-26 2018-12-14	2022-02-01	2026-11-30	4952 4952	4952 4952	2.0 0.3 0	33.003624	-82.461905 -84.776758	Foretream Road IOT Have 1711 NPGES 624 Coppermine Rd. Hizari. Ger
Pauliding County Wister System (Coppermine Road WPCP) Bulloch County Board of Commissioners (Gateway Pond House Mine) McLemone Sewer, Inc. (Canyon Ridge WRF)	GAG100035 GA3030708	Moultrie Chattworth Cassetts Eleviron Cassetts Carrier Cassetts Carrier Carrie	Bulloch Walker	Waterwards Residency Piezers Opper-De- Mouration Bolicits'—Chemylade Challeshoodine Castal Direct: Norwards Cognetive Mouration Bolicits'—Chemylade Challeshoodine Southwest Directs'—Allewy Filter Mouration Directs'—Chemylade Challeshoodine Southwest Directs'—Allewyst Norwards Bolicits'—Chemylade Costal Bolicits'—Chemylade Costal Directs'—Chemylade Costal Waterwards Residency Piezers Corruspie Waterwards Residency Piezers Corruspie Waterwards Residency Piezers Contributed South Directs'—Chemylade South Directs'—Chemylade South Directs'—Chemylade South Company Company Waterwards Residency Piezers Cartification Co	NOTES Studente Perreit Information Comment of the	Absorption from Coloral Absorp	2018-12-14 2020-07-14 2022-03-24 2018-08-22	2019-03-01 2020-09-01 2021-09-01 2021-09-01 2021-08-01 2021-08-01 2021-08-01 2021-08-01 2021-08-01 2021-08-01 2021-09-01 2021-09-01 2021-09-01	2023-12-31 2025-08-31 2026-06-30	4952 4941 4952 4952 1842 4952 1842	4952 4941 4952 4952 1462 4952 1442		23.884623 22.392423 24.749078	3-4 (1922) 4-1 (1944)	Tourness land Off may 173 MoSC General Section (March 173 MoSC) General
Microson Seers in: C. [Charges Sidge WSF] George State Principal Care of Seed Seed Seed Seed Seed Seed Seed See		Cumming Colouitt	Forsyth Miller	Mountain District - Cartervelle Chattahoochee Southwest District - Albany Flint	NPDES Individual Permit NPDES Industrial General Permit Covered Facility General Perticides Municipal	Industrial in Effect Municipality in Effect	2018-08-22 2021-07-20	2018-09-01 2021-08-01		1442	1442	2.0	34.749078 34.286307 31.174947	-84.049243 -84.741691	4870 Leland Dr. Cummins. Geor NPDES 34 Manhaw DriveColouits. GA 39888 rai Pesticides.
Georgia Department of Natural Resources (Amicalola Falls State Park WPCP) Columbia County Water Utility (Harlem WPCP - 0.75 MGD)	GAGE20026 GA020005 GA020005 GA020006 GA0200012 GA0200125 GA020025 GA020025	Dawsonville Harlem	Dawson Columbia	Mountain District - Carterwille Coosa East Central District - Augusta Savannah	General Perett Covered Schol, General Perettóden Menicipal NOSCS Individual Perett Marcol Peretti Land Application fyerer miller NOSCS Individual Perett MODES Monicipal Individual Scholar Insue d'Perettal Land Application fyerer Menicipal Individual Scholar Insue d'Perettal Land Application fyerer Menicipal Individual Scholar Insue d'Perettal Land Application fyerer Individual Scholar Insue d'Perettal Land Application fyerer Indiatrial Indiatrial Insue d'Perettal Land Application fyerer Indiatrial Indiatrial Insue d'Perettal Land Application fyerer Indiatrial Indiatrial Indiatrial Insue Land Perettal Land Application fyerer Indiatrial Indiatrial Insue Land Perettal Land Application fyerer Indiatrial Indiatrial Insue Land Perettal Land Application fyerer Indiatrial Insue Land Perettal Land Perettal Indiatrial Insue Land Perettal Indiatrial Insue Land Perettal Insue Land Perettal	Industrial in Effect Municipality in Effect State Government in Effect Municipality in Effect Municipality in Effect Corporation in Effect Polystately Owned Scaliby in Effect Polystately Owned Scaliby in Effect Districts Owned Scaliby in Effect	2021-07-20 2029-06-12 2021-07-20 2029-02-11 2029-02-16 2021-10-05 2027-09-05 2022-08-01 2029-06-03	2019-07-01 2021-08-01	2036-07-21 2024-06-20 2025-09-20 2024-03-21 2023-02-28 2023-02-21	4952	4952	0.0143	31.174947 34.559800 33.424855 31.085230 23.564334 34.265139 31.516287 32.897730	-84.238900 -82.312484	418 Amicalola Falis State Park F Land Application System 700 North Louisville Smeetikati POTW,NPDES
Leatherbrook Holsteins Newton County Water & Sewerage Authority (Hellow River WPCP)	GAG940006 GA020013	Americus Covington	Sumber Newton	Southwest District - Albany Flint Wastewater Resulatory Proeta Octoligee	General Permit Covered Facility General LAS AFO (> 2000 AU) Industrial Individual State Issued Permit II Land Application System Municipal	Corporation in Effect Municipal or Water District in Effect	2019-02-11 2018-02-16	2019-06-01 2018-03-01	2024-03-31 2023-02-28	4952 0241 4952 2015 2048 1455 1711 4941 2061	4952 0241 4952 2015 2048 3455	3.2 0.20	31.985230 33.564334	-84.245860 -83.889894	2620 S Lee StAmericus . GA 217 Animal Feedine Operations (NPOES) General LAS AFO I> 1000 AUI 90 Riverfront Rd. Covinator. Ge Land Application System
Kerry Banks Crossing Facility American Proteins, Inc. (Alma Division)	GAP050325 GA010321	Commerce Alma	Banks Bacon	Wastewater Resulatory Proess Saxamah Coastal District - Brunswick Satilla	Individual IU Permit INon-NPDI Pretreatment Industrial Individual State Issued Permit II Land Application System Industrial INPDCS Individual Permit NPDIS Industrial	Corporation In Effect Corporation In Effect	2021-10-05 2017-09-05	2021-10-08 2017-10-01	2023-03-31 2022-08-31 2022-08-31	2015 2048	2015 2048		34.265139 31.516287	-83.459028 -82.461739	171 Diana WavCommerce, GA: Pretreatment 1255 Ut New 1. SouthAlms . GA: Land Application System
Thiele Kaolin Company (Gibraltar Operations) J.L. Adams, Inc.		Sandersville Dewy Rose	Wilkinson Hart	East Central District - Augusta Oconee Northeast District - Athens Savannah		Privately Owned Facility In Effect Privately Owned Facility In Effect	2022-06-01 2019-06-03	2029-07-01	2024-06-30	1455 1711	1711,1794,0291,4789	4.3		-83.106719 -82.986819	618 Koolin RoadSandersville - G NPOES 1201 Manwell Mill RoadDewy F Domestic Septage
Harris Country Water Works (Harris Country WTP) Lexington Components Ethica Health (High Shoals Health & Rehabilitation WPCP)	GAGG40153 GAP050319	Fortson Jasper	Harris Pickers	Mountain District - Cartersville Coosa	General Permit Covered Facilits General Water Treatment Plant Municipal Individual IU Permit (Non-NPO) Pretreatment Individual Individual State Issued Permit (I Land Application System Municipal	County Government in Effect Corporation in Effect	2021-08-17	2021-01-01 2021-09-01	2025-12-31 2026-08-31	4941 3061	4941 3061	3.1 0.006179 0.012	32.665800 34.467855	-85.082670 -84.418365	SS1S Bartlet's Ferry RoadForts General Water Treatment Plant SD76 Riderecod Rilater. CA. Private Plant SAGO New His Monital Reducth Land Application System Asido New His Monital Reducth Land Application System
Ethics Health (High Shoals Health & Rehabilitation WPCP) Montaluce Water Systems, LLC (Montaluce WPCP)		North High Shoals Dahlonega	Oconee Lumpkin	Newtonia Diseiri - Albenia Marcia del Diseiri - Marcia Mine Carel di Diseiri - Marcia Marcia - Marcia Marcia Marcia - Marcia Ma	Individual State Issued Permit II. Land Application System Municipal General Permit Covered Facility General Subsurface Municipal	Corporation in Effect Privately Owned Facility in Effect Privately Owned Facility in Effect	2021-01-22			5812	5812	0.012	33.930019	-83.484078 -84.066806	3450 New Hith Shoals Rollionth Land Application System 946 Via Montaluce Dahloness - General Subsurface
Mortalize Wisins Systems, LLC (Montaluze WPCP) Blackshaur, Chy of Aggregates US-, LLC (Macon Quarry) University of Georgia (Composting Facility) Madison County Industrial Worksprenet and Building Authority (Medison County Indust	GAG278091 GAG820055 GAG300022	Dahlonega Blackshear Macon Athens Hull	Pierce Jones	Coastal District - Brunswick Satilla West Central District - Macon Ocmulgee	General Permit Covered Facility General Pesticides Municipal General Permit Covered Facility Mining and Processing Facilities Industrial	Privately Owned Facility In Effect Municipal or Water District In Effect Industrial In Effect State Government In Effect County Government In Effect	2021-07-20 2021-07-21	2021-08-01 2022-05-01	2025-01-31 2026-07-31 2026-07-31 2022-05-31 2024-04-30				34.564362 31.306236 32.923921 33.993962 34.039608	-82.231722 -83.521377	Control March Control
University of Georgia (Composting Facility) Madison County Industrial Development and Building Authority (Wadison County Indust	strial Dr. GAUZZOZE	Athens Hull	Clarke Madkon	Northeast District - Athens Oconee Northeast District - Athens Savannah	Individual State Issued Permit II. Land Application System Municipal Individual State Issued Permit II. Land Application System Municipal	State Government in Effect County Government in Effect	2017-05-03 2019-04-17	2017-06-01 2019-05-01	2022-05-31 2024-04-30	1423 8221 4952 4941	1423 8221 4952 4941	0.01 0.05 1	33.893962 34.039608	-83.368773 -83.313624	1151 E Whitehall RidAthens . GA Land Application System 9155 Fortson Store Rd, Hull, Ge. Land Application System
	GAGG00130 GAGG00071 GA030942	Martinez Ellaville	Columbia Schley	Wastewater Regulatory Program Savannah West Central District - Macon Flint	Intervalual trans insued revierit is lade application (years). Mucholigal Control Prents Converd Scholl, General Radiantines Mucholigal Converd Scholl, Mucholigal Converd Scholl, Scholler Scholler, Mucholigal General Prents Converd Scholl, Mucholiga of Procession Scholler Individual Scholler Insued Prents III. and Application System. Mucholigal Individual Scholler Insued Prents III. and Application System. Mucholigal General Prents Converd Scholl, General Prestodes Mucholigal Scholler (Scholler Scholler). Mucholigal General Prents Converd Scholl, General Prestodes Mucholigal Mucholigal Scholler (Scholler Scholler). Mucholigal Mucholigal Scholler (Scholler Scholler). Mucholigal Mucholigal Scholler (Scholler Scholler).	County Government in Effect Municipal or Water District in Effect School District in Effect	2003-02-38 2011-07-73	2003-02-28 2001-08-01 2002-08-01 2002-08-01 2002-08-01 2002-08-01 2002-08-01 2002-08-01 2002-08-01	2025-12-21 2026-07-21 2022-03-21			1	33.557534 32.237761 33.922634	-82.067187 -84.307655	
Ellawing, Chylof Earrow Courty Board of Education (Bethlehern Elementary School WPCP) Edwards Interior, Inc.		Bethlehem Rincon	Rarrow Effingham	Northeast District - Athens Oconee Coastal District - Brunswick Savannah	Institute for the most Person Lord Agricus Speece Manager Ma	School District in Effect Privately Owned Facility in Effect	2017-03-24 2019-07-16	2017-04-01 2019-08-01	2023-04-30	8211 3479	8211 3479,3471	0.007		-83.719163 -81.243750	CH Machineste Michaelmen (Michaelmen Lorde Approximate Spenn 12 Nicomenson Michaelmen — Promittered 12 Nicomenson Michaelmen (S. 1 Centre April 10 Nicomenson (S. 1 Nicomenson) 12 Nicomen Michaelmen (S. 1 Centre Approximate Spenn 12 Nicomenson Michaelmen (S. 1 Centre Approximate Spenn 12 Nicomenson Michaelmen (S. 1 Nicomenson) 12 Nicomenson Michaelmen (S. 1 Nicomenson) 13 Nicomenson Michaelmen (S. 1 Nicomenson) 14 Nicomenson Michaelmen (S. 1 Nicomenson) 15 Nicomenson (S. 1 Nicom
Howard Sheppard Inc. Hillcrest Farms Inc	GA9050317 GAG920017 GA9220007	Sandersville Dearing	Washington McDuffle	East Central District - Augusta Oconee East Central District - Augusta Sayannah	Individual III Permit (Non-NPDI Pretreatment Industrial General Permit Covered Facility General LAS AFO (300 to 1000 r Industrial	Corporation In Effect Animal Feeding Operation In Effect	2017-10-10 2019-02-11	2017-11-01 2019-06-01	2022-10-31 2024-03-31			0.007 \$400	32.955500 33.401970 33.415212	-82.798800 -83.394910	755 Waco Driandenville . GA 3 Pretreatment 3750 Iron Hill Rd Dearlins. Ga. 3 General IAS AFO G00 to 1000 AUI
Thomson, City of (Dearing WPCP) Godfree Daloy, Inc.		Dearing Mediana	McDuffie Moores	East Central District - Augusta Savannah Northeast District - Althory Occores	Individual State Issued Permit II. Land Application System Municipal General Permit Coursed Service, General LAS ACO In 1990 AUT. Industrial	Municipality in Effect Animal Section Operation in Effect	2020-02-21	2020-03-01	2020-12-31	4952	4952	0.12	33.415212 33.439010	-82.373660 -83.573300	4500 Ausuata HaviDearine . GA. Land Application System 2200 Conflow 94 Markings . Gar Jackson Country Countries (MSDCS) General J. 45 450 (s. 1000 At 0.
Twin City, City of (Twin City WPCP) Descript Coming Systemath Sportford Start	GA0220021 GA9050166 GAGG40091 GA030792 GAGG40157 GAGG20089	Twin City Savannah	Emanuel Chatham	East Central District - Augusta Altamaha Countal District - Brumairis Susannah	Individual State Issued Permit II. Land Application System Municipal Individual III. Dermit (Non-NOS). Enteratment Industrial	Municipality in Effect	2021-09-23 2020-09-22	2021-10-01	2026-09-30	0241 4952 0241 4952 2952 9511 6552 4941 0291	4212 0241 4952 0341 4952 2952 9511 6552,7997 4941 0291	0.20 0.006	23.439010 32.567107 32.100574 32.264669 34.497158 33.339381 31.321238	-82.166191 -81.138518	Kins StreetTwin City. GA 20071 Land Application System 1 Exceptation Dr. Geography GE: Bustonstream
Hawkinsville, City of (Hawkinsville South WTP)	GAGG40091	Hawkinsville	Pulaski	West Central District - Macon Ocrasigne	General Permit Covered Facility General Water Treatment Plant Municipal	Municipality in Effect	2020-12-31	2021-01-01	2025-12-91	9511	9511		32.264469	-83.471247	272 Abbrolle Hanklankinville General Water Treatment Plant
Polic County Water Authority (Mulco & Ammons Springs WTF)	GAGG40157	Cedartown	Polk Market	Wastewater Resulatory Proera Coosa	General Permit Covered Facility General Water Treatment Plant Municipal	Municipal or Water District In Effect	2020-12-31	2021-01-01	2025-12-91	4941	4941	0.0175 1.1	23.939381	-85.238710 84.340334	940 Young Farm Road Codarto General Water Transcription
Earnet Institute, Inc. Instituted Supposed Instituted Instituted Inc. Instituted Supposed Instituted	GA3220264 GA3220055	Winder	Barrow	Wastewater Regulatory Progras Occorde	Individual State Issued Permit II Land Application System Industrial	Privately Owned Facility In Officer Carapterisis Assistate Georgia Operation In Officer Carapterisis In Officer Manicipality Owned Facility Manicipal Owne	2018-11-16	2007-11-01 2009-06-01 2009-08-01 2009-06-01 2009-06-01 2009-01-01 2009-07-01 2009-08-01 2009-08-01 2009-08-01 2009-08-01 2009-08-01 2009-08-01 2009-08-01	2006-09-30 2005-10-31 2005-10-31 2004-06-30 2005-12-31 2004-03-31 2003-13-31 2003-13-30 2003-13-31				33.997205 33.552404	-83.788171 83.869848	951 Bankhead HwWMnder - GA Land Application System
Wayne Farms, LLC (Poultry Fresh Plant Pendergrass)	GA0039390	Pendengrass	Jackson	Wastewater Resulatory Proera Oconee	NPDES Individual Permit NPDES Industrial	Privately Owned Facility in Effect	2017-06-26	2017-07-01		4952 2015 4941	4952 2015 4941	0.80 0 0.07 2.2 0.625 0.05	34.178900	-83.672500 84.372601	977 Warne Poultry RdPenderat NPDES
Cusseta-Chattahoochee County (Willer Road Well #2) Piedmont Wister Company (Great Waters at Reynolds Plantation WRF	GAGG60148 GA020072	Eatorton	Putnam	West Central District - Macon Chattahoochee Northeast District - Athens Oconee Southwest District - Albany Flint	Individual State Issued Permit II Land Application System Municipal	County Government in Effect Privately Owned Facility in Effect	2020-12-31 2017-01-05 2020-12-31	2021-01-01 2017-02-01 2021-01-01	2025-12-31 2022-01-31			0.07	32.302430 33.372985	-83.254329	256 Miller Volaci, Guista, GA 41 General Water Instance Park 403 Wards Chapel Rissatonton, Land Application System
Americus, City of (Americus WTF) Forsyth County Department of Water & Sewer (The Manor WRF)	GAGGG0088 GA0050244	Alpharetta	Forsyth	Mountain District - Cartenville Coosa	NPDES Individual Permit NPDES Municipal	Municipality in Effect County Government in Effect	2021-04-19	2021-05-01	2025-12-31 2026-04-30	4952	4952	0.625	32.059527 34.166554	-84.258074	2204 Watsons BrdAlpharetta , GAGTINAPOCS
American, City of Johnson WFF] Forsyth Courty Department of Water & Sewer (The Manor WFF) Harmon Aggregates Condrant, LLC (Toccoss Quarry) Hattendo, City of Johnson MCVF) Street Lamby Sam of Taladeron West Lamby Sam of Taladeron	GA0050244 GAG300095 GA020114 GAG960009 GA9050297	Hartwell	Hart	Southwest Direct - Ashary First Mourain Direct - Carterwise Moorana Dire	MOCI solded areas of the control moci and control moci an	County Government in Effect Privately Count Scality in Office Manageally in Office County Government in Office Manageally in Office Animal Feeding Operation in Office Corporation in Office County Government County Government County County Count	2011-06-18 2011-07-17 2012-06-21 2012-06-21 2012-06-21 2013-06-21 2018-07-13	2021-05-01 2021-08-01 2022-07-01 2022-08-01 2021-12-01	2036-94-30 2036-97-31 2036-10-31 2036-10-31 2036-11-30 2033-97-31	4941 4952 1423 4952 0291 3471 3221 4941	4941 4952 1423 4852 0291 3471	0.05	34.166554 34.56468 34.316023 33.522600 32.079000 33.284611 34.141530 33.457680	-82.929610	TOT Women Facility Afficience WOSE. If When Channel Facility Afficience Facility Channel Facility Afficiency Facility Channel Facility Channe
Rimes Family Farm of Tallaferro Precision Protective Coating	GAG96009 GAP050297 GAP050251	Crawfordville Savannah	Taliaferro Chatham	Northeast District - Athens Oconee Coastal District - Brunswick Savannah	General Permit Covered Facility General LAS AFO (> 2000 AU) Industrial Individual IU Permit (Non-NPO1 Pretreatment Industrial	Animal Feeding Operation in Effect Corporation in Effect	2019-02-11 2021-11-04	2029-06-01 2021-12-01	2026-01-30 2026-11-30	0291 3471	0291 3471 3221	0.008	33.522600 32.079000	-82.756100 -81.151600	4020 Locus Grove Rd.Crawfon Animal Feeding Operations (NPOIS).General LAS AFO 5-1000 AUI 8 Telfair PSavannah , GA 23415 Pretreatment
Versonnes, inc Gwinnett County (Lanier WTF) Newton County (Lanier WTF)	GA9050251 GAGG40022 GA3220005	Sparta Buford	Hancock Gwinnett	Wastewater Resulatory Proess Oconee Wastewater Resulatory Proess Chattahoochee	Individual III Permit INon-NPOI Pretreatment Industrial General Permit Covered Facility General Water Treatment Plant Municipal	Industrial in Effect County Government in Effect	2018-07-13 2020-12-31	2018-08-01 2021-01-01 2020-02-01 2029-02-01	2023-07-31 2025-12-31 2025-01-31	3221 4941	3221 4941		33.284611 34.141530	-82,979444 -84,000249	252 Industrial Park Dr. Saerta. 6 Pretreatment 2601 Bufond Dam RoadBuford . General Water Treatment Plant
Newton County Board of Education (Alcovy High School WPCP) Atlantic Station	GA1010005 GA1010016	Covington Atlanta	Newton Fulton	Northeast District - Athens Ocrosligee Wastewater Resulatory Proera: Chattahoochee	Individual State Issued Permit () Land Application System Municipal Individual State Issued Permit () Land Application System Industrial	School District in Effect Industrial in Effect	2020-01-24 2009-01-23	2020-02-01 2029-02-01	2024-01-31	4959	4952 4959	0.0264 0.028 0.7		-81.843689 -84.297701	S4567 Highway 26Covington , G Land Application System Adiantic Station. Atlanta. Georal Land Application System
Jeffersonville, City of (Jeffersonville WPCP) Community Services LLLP (Troublesome Creek WRF)	GA1000016 GA1020050 GA1030905 GA6020075	Jefferspruitle Griffin	Twiggs Spaiding	Wastewater Resulatory Proera: Oconee Mountain District - Atlanta Flint	Individual State Issued Permit II Land Application System Municipal Individual State Issued Permit () Land Application System Municipal	Municipal or Water District In Effect Privately Owned Facility In Effect	2023-01-14 2017-11-15	2020-02-01 2017-12-01	2025-01-31 2022-11-30	4952 6552	4952 6552	0.7	32.681789 33.304363	-83.317757 -84.236714	GA Herhway 96, Jeffensonville. 1 POTW/Land Application System 171 Del Webb Blud, Griffin, Gea
Administration and the second of the second		Barnesville Inwinten	Lamar Wikinson	Without Facility of the Confidence of the Confid	Indebidate Date in Interferent Et auf Augliegeten Feyner Medicate Et interferent Et auf Augliegeten Feyner Medicate Et interferent Et auf Augliegeten Feyner Medicate Et interferent Et auf Augliegeten Feyner Medicate Statistung in Interferent Et auf Et auf Et augliegeten Statistung in Interferent Medicate Med	Industrial Administration of Offices Administration of Offices Photostop Constitution of Offices and Proceedings of Constitution of Offices and Proceedings of Offices of Office	2019-02-11 2018-05-30	2029-03-01 2020-02-01 2027-12-01 2027-12-01 2029-06-01 2029-06-01 2029-08-01 2029-08-01 2029-08-01 2029-08-01 2029-08-01 2029-08-01 2029-08-01 2029-08-01 2029-08-01	2024-03-31 2023-06-30	4859 4852 6552 0241 1455 0241 4859 8211 7342 0241 2281	4941 4952 4959 4952 6552 6552 0241 1455,1459	10.7	33.007892 32.877732	-84.085711 -83.141514	Seaso Sistem Adem Care under Agricultura Season Season Season Season Season Season Adem Care under Agricultura Season Sea
W Dairy LLC Lee County	GAG080015 GAG820025 GAG278081 GAG820070 GAG920096	Madison Leesburg	Morgan Lee	Northeast District - Athens Oconee Wastewater Regulatory Program Flint	General Permit Covered Facility General LAS AFO (> 2000 AU) Industrial General Permit Covered Facility General Psyticides Municipal	Privately Owned Facility in Effect County Government in Effect	2019-02-11 2021-07-20	2029-06-01 2021-08-01	2024-03-31 2026-07-31	0241 4959	0241 4959 8211 7342 0241		33.464751 31.732026	-83.557428 -84.167731	4700 Monticell Hwy Madison. G Animal Feeding Operations (NPDIS) General LAS APO I> 1000 AUT 110 Stantoville Avenue North.Le General Pesticides
Walton County Board of Education (Walnut Grove Elementary WPCP) Mosquito Control Services of Georgia/Brantley County	GAG278081 GAG820070	Morroe Brunwick	Walton Brantley	Northeast District - Athens Ocmulgee Coastal District - Brunswick Satilla	General Permit Covered Facility General Subsurface Municipal General Permit Covered Facility General Perticides Municipal	School District in Effect Corporation in Effect	2020-01-15 2021-07-20	2020-02-01 2021-08-01	2025-01-31	8211 7342	8211 7342	0.015	33.728086 31.148115	-83.854647 -81.992556	200 Double Springs Church Ros General Subsurface 547 Newman Drillymoulick . AK. General Perticides
Three Creeks Dairy Harroon Ammerates Southeast, LLC (Lithonia Big Ledge Quarry)	GAG000006 GAG000006	Waycross Lithonia	Ware DeKalb	Coastal District - Brunswick Satilla Mountain District - Atlanta Upper Occusiere	General Permit Covered Facility General LAS AFO (300 to 1000) Industrial General Permit Covered Facility Mining and Processing Facilities Industrial	Corporation in Effect Privately Owned Facility in Effect	2019-02-11 2021-07-21	2021-09-28 2021-08-01	2034-03-21 2026-07-31 2025-03-31 2026-07-31 2026-07-31	0241 3281	0241 3281	0.5	33.464751 31.732036 33.732036 31.148115 31.40861 33.73644 33.445800 31.659033	-82.433167 -84.102523	8010 Jamestown Road/Warcrox Animal Feeding Operations (NPOES), General LAS AFO (> 1000 AU), General LAS AFO (100 to 1000 AU), NPOES 6978 Ropers Lake Rd, Lithonia - Mining and Processing Sacilities
Haroon Aggregates Southeast, LLC (Lithonia Big Ledge Quarry) Augusts Coating and Manufacturing Odum, City of (Odum WPCP)	GAG300096 GAP050318 GA320027	Thomson Odum	McDuffie Wasne	East Central District - Augusta Savannah Countal District - Brumairis Satilia	Individual III Permit (Non-NPO) Pretreatment Industrial Industrial Industrial Industrial Industrial Industrial	Privately Owned Facility in Effect Manifestative in Effect	2017-10-10 2023-03-34	2017-11-01	2022-10-31 2027-03-31		3281 3479 4952		33.445800 31.659033	-82.518928 -82.041377	1048 Superior Way/Thomson . G Pretreatment Baddish Boud/Nove . G. 2.155.2 sept Application Sustain
Oconee County Schools (Dove Creek Elementary School WPCP)	GA1040036	Statham	Oconee	Northeast District - Athens Oconee	Individual State Issued Permit II Land Application System Municipal	Municipal or Water District in Effect	2018-04-10	2018-05-01	2023-04-30	4952 8211	9211	0.075	33.917747	-83.607271	7921 Hoe Mountain Rd. Stathar Land Application System
Vulcan Construction Materials, LLC (Madras Quarry) Martin Marietta Materials, Inc. (Six Mile Quarry)	GAG300033 GAG300062	Rome	Floyd	Mountain District - Azianta Funt Mountain District - Cartenville Coosa	General Permit Covered Facility Minine and Processine Facilities Industrial General Permit Covered Facility Minine and Processine Facilities Industrial N POES Individual Permit NPDES Industrial	Corporation In Effect Privately Owned Facility In Effect	2021-08-01 2021-07-21 2020-01-15	2021-08-01	2026-07-31 2026-07-31	2423 2422 3273 3463	1423 1422 3273 3463	0.75 0.002 0.0253 0.01	34.169700	-85.233530	256 Little Johnson Hattevanian - I Mining and Processing Facilities 2785 Cave Sorine Rd. SW. Rome Mining and Processing Facilities
Thomas Concrete (Nennesaw Plant #3500) Firth Rixson Forgings, LLC	GA0050232 GAP050310	Midway	Cobb Liberty	Mountain District - Cartersville Chattahoochee Wastewater Resulatory Proets Ogeechee	NPDES Individual Permit NPDES Industrial Individual III Permit INon-NPDE Pretreatment Industrial	Corporation in Effect Privately Owned Facility in Effect	2022-01-15 2022-04-22	2020-02-01 2022-05-01	2025-06-31 2027-04-30	3273 3463	3273 3463	0.002	34.018477	-84.589988 -81.354167	951 Duncan Rifferneuw - GA 3 NPDES 93 Dunwoody Court. Midway. 6 Pretreatment
Marin Maleria Milleriani, nc. Cys. Meir Quarry Thomas Georgies, Life 425000 Ferth Risson Forgings, Life 425000 Ferth Risson Forgings, Life 5 THOMAS COCKIET OF GEORGIA, INC. Bidges Biotheria Farms Iss. Libery Cusses Farms Inc. Libery Cusses Farms Inc. The Committee of Committee Committe	GAP050310 GAG300005 GAG320086 GA020084 GA0250311	Tucker Rome	DeKalb Floyd	Mountain District - Atlanta Chattahoochee Wastewater Resulatory Proera: Coosa	NECSS sindoute Ferret NECSS sindoute Ferret Neckasia Di Peret Neck Mich Presentation (1988) Neckasia Di Peret Neck Mich Presentation (1988) Neckasia Di Peret Neck Mich Presentation (1988) Neckasia Di Peret Neckasia (1988) Neckasia Di Peret Neckasia (1988) Neckasia Sindoute Perett Land Application fortuna NECSS sindoute Ferret Land Applications fortuna Neckasia Sindoute Perett Land Applications fortuna Neckasia Sindoute Perett Land Applications fortuna Central Perett Connect Pacific General Conting Water Central Perett Control Facility Central Control Water Central Perett Control Facility Central Control Water Neckasia Sindoute Neckasia (1988) Neckasia Sindoute Perett Land Applications fortuna Central Perett Control Facility Central Control Water Central Perett Control Facility Central Control Water Neckasia Sindoute Sindoute Neckasia Neckasia Sin	Companies of the Compan	2002-06-32 2003-07-31 2003-07-31 2003-07-31 2003-07-31 2003-07-31 2003-07-32	2018-05-01 2023-08-01 2023-08-01 2023-08-01 2023-05-01 2023-05-01 2023-05-01 2023-05-01 2023-05-01 2023-05-01 2023-05-01 2023-05-01 2023-05-01	2027-04-20 2026-07-31 2024-03-31 2026-04-30 2026-05-31	0291	0291		33.91747 33.452637 34.169700 34.018477 31.780782 33.89380 34.22961 31.791866 34.076011 33.796601 34.796601 34.796601	-84 600468 -5.232503 -6.120008 -6.232503 -6.120008 -6.242619 -6.34624 -6.141566 -6.4406888 -6.44068	2021 to the Montane MA (2014) and May (2014) and Ma
Liberty County Development Authority (Midway Industrial Park WPCP) Thomas Concrete of Georgia, Inc. (Suwanee Plant)	GA0220094 GA0050311	Midway Sugar Hill	Liberty Gwinnett	Coastal District - Brunswick Ogeechee Mountain District - Atlanta Chattahoochee	Individual State Issued Permit II Land Application System Municipal NPDES Individual Permit NPDES Industrial	Municipality in Effect Privately Owned Facility in Effect	2021-06-20 2021-05-19	2021-05-01 2021-06-01	2026-04-30 2026-05-31	3273	3273	0.1 0.12 1.0 0.012 2.5	31.791856 34.076821	-81.412495 -84.049881	Industrial BirdMidwav . GA 21X POTW,Land Application System 4350 Woodward Way, Sagar HI NPDES
Chatsworth Waster Works Commission (MIII Creek WPCP) McElhenny Engineering, Inc. (Whitewater Creek Subdivision WPCP)	GA0050281 GA0030612 GAG200025	Chatsworth Fayetteville	Murray Fayette	Mountain District - Cartenville Coosa Mountain District - Atlanta Flint	NPDES Individual Permit NPDES Municipal Individual State Issued Permit II Land Application System Municipal	Municipality in Effect Privately Owned Facility in Effect	2020-03-10 2020-04-16	2020-04-01 2020-05-01	2025-03-21 2025-04-30 2025-08-31	3273 4952 6552	3273 4952 6552	1.0 0.012	34.796011 33.376867	-84.785205 -84.509338	228 Waterworks WasChatowor POTW,NPDES Traine Drive Favetteville, Geon Land Application System
Chatsworth Water Works Commission (Mill Creek WPCP) McSilveny Engineering, Inc. (Whitewater Creek Subdivision WPCP) GGO Speciality Chemicals, Inc. Rockdale County Board of Education (JH House Elementary School WPCP)		Cedartown Conyers	Polk Rockdale	Mountain District - Cartersville Coosa Mountain District - Atlanta Unknown	General Permit Covered Facility General Cooling Water Industrial General Permit Covered Facility General Subsurface Municipal	Corporation In Effect School District In Effect	2020-07-14 2020-01-15			8211 4941	8211			-85.264339 -83.996965	701 Wissahickon AveCedartows General Cooling Water 2100 Zinsara Road, Convers, Ge General Subsurface
Thomson, City of (Big Creek WTP) Laurens County Board of Education (West Laurens Middle/Nigh School WPCP)	GAGG60121 GAGS50156 GAGS20054 GA0050307	Thomson Dublin	McDuffie Laurens	Wastewater Regulatory Progras Savannah East Central District - Augusta Oconee	General Permit Covered Facility General Wister Treatment Plant Municipal General Permit Covered Facility General PID Municipal	Municipality in Effect School District in Effect	2020-12-31 2020-03-06	2021-01-01 2020-04-01	2025-12-31 2025-03-31 2024-03-31 2026-06-31		4941 4952	1.75 0.052	33.598898 32.490258	-82-491994 -82-952939	SAGE Locations Riffmonson. C. General Water Treatment Plant 172 West Locations Riffmonson. C. General Water Treatment Plant 172 West Locations School Road Centeral RO 802 Reser-Road Waterschool. Adminifereding Operations (WPDDS), General LAS AFO (300 to 1000 AU) 1001 SFOW Bill Addisso. CA. 4 Vision Services (VPDDS).
Pineland Dairy Serry Global Films, LLC	GAG020054 GA0050307	Waynesboro Griffin	Burke Spalding	East Central District - Augusta Savannah Mountain District - Adlanta Flint	General Permit Covered Facility General LAS AFO (300 to 1000) industrial NPDES individual Permit NPDES industrial	Animal Feeding Operation in Effect Privately Owned Facility in Effect	2019-02-11 2021-02-01	2029-06-01 2021-02-01	2024-03-31 2026-00-31	0241 3089 4941 2493 4952	4941 4952 0241 3089 4941 2493 4952 3455 7699	0.0115	32.966370 33.219200	-82.153400 -84.307300	902 Rosier Road Waventboro, I Animal Feeding Operations (NPDES), General LAS AFO (200 to 1000 AU) 1201 5 Pine Hill Roserttin, GA 31 NPDES
Troup County Roard of Education (Rosemont Elementary WTP) Notherd Industrials Inc.	GAGG40137 GA1710376	LaGrange	Troup	West Central District - Macon Chattahoochee Wastewater Remistron Program Clint	General Permit Covered Facility General Water Treatment Plant Municipal includes a State Insued Server II I and Application System Industrial	Municipality in Effect Comparation in Effect	2020-12-31	2021-01-01	2025-12-31	4941	4941	0.0045	32.961711 31.964947	-84.948425 -83.900778	4679 Hamilton RoadLaGranse - General Water Treatment Plant 964 I/S Milihawa 280 W. Condels I and Jonal ratios System
Community Services, LLLP (Troublesome Creek WRF)	GAGGG0137 GA0210376 GA0250274 GA0250263 GA0210524	Atainta	Spalding	Mountain District - Atlanta Ocmulgee	NPDES Individual Permit NPDES Municipal	Privately Owned Facility In Effect	2018-07-03	2018-08-01	2023-07-31	4952	4952	0.55	33.304870	-04.236468	171 Del Webb Blud, Griffin, GA.: NPDES
Chris Mote's Pumping Service, LLC	GA010524 GA030776	Cleveland	White	Mountain District - Carteroville Chattahoochee	Individual State Issued Permit II Land Application System Industrial	Privately Owned Facility In Effect	2020-05-20 2020-05-20	2020-07-01	2035-12-31 2025-02-28 2023-07-31 2023-06-30 2025-06-30 2025-06-30	7699	7699	0.015	34.633776	-83.845713 83.845713	GGO Paradian Valley Richardson Land Application System
Roduki Curay Stanf of Education (Planes Dimensity Johns WIP). Thomas, Cay of Equation (Sept. 1997) From Cay of Education (Sept. 1997) F	GA0038792 GAG940039	Hinesalle	Liberty	Mouration District - Centervalide Cocces Mouration District - Martine Wilderwarder Readitions / Priese: Savaroum Wilderwarder Readitions / Priese: Savaroum Wilderwarder Readitions / Priese: Savaroum Wilderwarder Readitions / Priese: Priese Wilder Center District - Magazia Wilder - Martine - Wilder - Magazia Wilder - Martine - Wilder - Martine -	NPDES Individual Permit NPDES Municipal	School Guriet In Effect Abacicage of Interest School Guriet Open Interest Managina of School Interest Privately Open Interest School Guriet Sc	2012-05-02	2023-05-03 2003-06-03 2023-06-03 2023-07-03 2023-07-03 2020-03-03 2020-03-03 2020-03-03 2020-03-03 2020-03-03 2020-03-03 2020-03-03 2020-03-03 2020-03-03	2017-05-01 2024-03-31	4952	8211 4952 0291	0.0115 0.0045 0.127 0.55 10.7 0.015 0.0225 2.0	23.508088 22.600358 22.066370 23.219200 23.961711 21.966947 23.296970 22.811944 24.6223776 23.778587 21.785887 21.86000 22.60560	-81.637000	DBIT Type will facility. Act 3 MODES. Special Process Paris Mark Statement Paris Mark Statement Paris Mark Statement Paris Mark Statement Paris Cannot Land Application Paris 121 cent exclusion of Cent Act American 122 cent exclusion of Cent Act American 123 cent exclusion of Cent Act American 124 cent exclusion of Cent Act American 125 cent exclusion of Cent
Ancilla Mining & Land Company, LLC (M94 Mine)	GA0050272 GA0020134	Dry Branch	Twiggs	West Central District - Macon Octrulgee	Genom Ferrer Camer Estable Service Standards (Manager Manager Service	Corporation in Effect	2018-05-30	2018-07-01	2023-06-30	7699 8211 4952 0291 1455 4952 0241	3455,3459	21.6	32.767488	-83.522798 84.008301	Riselan Mill Road 1.22 miles nor NROSS
Temple, City of (Temple WPCP) Overholt Farms Harrison Poultry, Inc.	GAG920091 GA9210532	Manhallville	Macon	Wisstewater Resulatory Proess Tallapposa West Central District - Macon Flint	General Permit Covered Facility General LAS AFO (300 to 1000) Industrial	Animal Feeding Operation In Effect	2019-02-11	2018-07-01 2021-07-01 2029-06-01 2029-06-01 2027-08-01 2027-08-01 2020-06-01 2020-06-01 2021-08-01 2021-08-01 2021-08-01 2021-08-01 2021-08-01 2021-08-01 2021-08-01 2021-08-01	2026-06-30 2024-03-31		4952 0241	133	3.728663 2.388663 2.1873105 2.179266 3.279228 3.279228 3.279228 3.20920 3.2092	-83.903309 83.000101	Boared Mit Band J D. Gallon and MISCS. And the Control of the Con
Harrison Poultry, Inc. Jayan County Wilster and Sewer Utility Osparament (South Bryan County WPCP) Doon Advises BruyCring & Disposed, LIC Modishy County (Services Amoustace), Inc., (McKinley Manor Subdivison WPCP) Grovetown, Chyl of Sirventown WPCP) Valen Advisa, Inc. (Europ George WPCP)	GA020024	Richmond HII	Bryan	tent central blasts i Abeus I blast I	Individual State issue Ferreit II. and Application System Industrial Individual State issue Ferreit II. and Application System Industrial III. Available III. Individual State issue Ferreit III. and III. Individual State	Corporation in Sifect in Effect in E	2017-08-01	2017-08-01	2024-01-31 2022-07-31	4952 0291 1842	4952 0291 1442	1.23 0.2	31.950775	-81.198853	107 Star Streetwisters I.A. 2 Lind Application System 600 Waterways SouthRichmon: Land Application System
Dison Airlines Recycling & Disposal, LIC	GA020024 GAG020061 GAG100033 GA030085 GA050246	Augusta	Columbia	East Central District - Augusta Savannah	Individual State Issuad Permit II and Application System Municipal General Permit Covered Facility General Let APO (2000 to 1000). Industrial General Permit Covered Facility General Seaf and Gravel Individual Seats Issued Permit II and Application System Municipal Municipal General Permit Covered Facility General Subset Seat Municipal General Permit Covered Facility General Subset Seat Municipal	Corporation in Effect	2020-07-14	2020-09-01	2022-07-31 2024-03-31 2025-08-31 2021-12-31 2022-02-28	1442	1442	1.93	33.379328	-81.992197	3102 Union Mont Kid, Union Mit Ammai Helding Operations (MMISS Lawrenti LAS AND (ADD to 1000 AU) 1710 Dison Airline Ridwassta . I General Sand and Gravel
McKinley Crossing Homeowner Association, Inc. (McKinley Manor Subdivision WPCP) Grovetown, City of (Grovetown WPCP)	GA0050246	Gainerville Grovetown	Forsyth Columbia	Mountain District - Cartenville Chattahoochee East Central District - Augusta Savannah	Individual State Issued Permit II Land Application System Municipal NPDES Individual Permit NPDES Municipal	Privately Owned Facility in Effect Municipality in Effect	2021-03-17 2017-02-16	2021-04-01 2017-03-01	2021-12-31 2022-02-28 2025-01-31	4952 7032	4952 7032	3	34.303513 33.436871	-83.971642 -82.212738	7933 McKinlev Manor DriveGai Land Application System 1040 Newmantown RGGroveto PGTW,NPGES
Vision Atlanta, Inc. (Camp Grace WPCP) Forsyth, City of (Russelhille WTP) Lake Arrowhead Utility Company (Lake Arrowhead WRF)	GAG278062 GAGG40099 GAU310819	Roberta Forsyth	Crawford Monroe	West Central District - Macon Fliet Wastewater Resulatory Proera Octrulgee	General Permit Covered Facility General Subsurface Municipal General Permit Covered Facility, General Water Treatment Plant Municipal Individual State Issued Permit (I Land Application System Municipal	Corporation in Effect Municipality in Effect	2020-01-15 2020-12-31	2020-02-01 2021-01-01	2025-01-31 2025-12-31 2026-06-30	7032 4941	7032 4941	0.0001 .1 0.3	32.699200 33.017213	-84.081137 -83.940713	2559 Waller Chasel RdRoberta General Subsurface G29 Heav 42 South Forsyth . GA T General Water Treatment Plant.
		Waleska Elberton	Cherokee Elbert	Mountain District - Cartenville Coosa Northeast District - Athens Savannah	Indicated lates in used from 10 Land Application System. Multiple General Princes Council for Silver General Council General Princes Council for Silver General Council General Princes Council for Silver General Council General Princes Council General Council Ge	Privately Owned Facility in Effect Privately Owned Facility in Effect	2021-06-23 2020-03-06	2021-07-01 2020-06-01		4941 7997 8051 3691 8211 4952 9711 4952 4952 4952 0252 0291	7997 8051	0.012	34.287611 34.059620	-84.592132 -82.730353	3421 Lake Arrowhead Dr, Walle Land Application System 1043 Lonestreet RdEberton . G. General PID
PRESIDENT PRESIDENT PRESIDENT AND PRESIDENT AND PRESIDENT PR	GA0050303 GA0278070 GA0278070 GA0210004 GA0050293 GA020004 GA0200043 GA0200015 GA0050313	Commerce Bishop	Jackson Oconee	Northeast District - Athens Savannah Northeast District - Athens Oconee	General Peret Courset Earlin, General PD G. Mancigal Ma	Privately Queend Sacility In Officet Carpornism In Infect School Guidet School	2020-03-10 2020-01-15	2020-08-01 2020-02-01 2021-10-01 2021-08-01	2025-03-31 2025-01-31 2026-09-30 2026-07-31	3691 8211	8051 3091 8211 4952 9711 4952 4952 0252 0291 4952	0.012 0.163 0.012 0.0132	34.238890 33.826826	-83.483330 -83.499868	Distillateries Michievis C. General Dist Distillateries Distillateries C. General Distillateries Distillateries Distillateries Distillateri
Bartow County Board of Education (Clear Creek Elementary School wPCP) Naval Submarine Base - Kings Bay	GA030604 GAG820045	Cartersville Kings Bay	Bartow Camden	Mountain District - Cartenville Coosa Coastal District - Brunswick Saint Mary's	Individual State Issued Permit II Land Application System Municipal General Permit Covered Facility General Pesticides Municipal	School District in Effect Federal Facility (U.S. Governme in Effect	2021-09-23 2021-07-20	2021-10-01 2021-08-01	2026-09-30 2026-07-31	4952 9711	4952 9711		34.289383 30.783237	-84.865750 -81.557859	SO Pleasant Valley Rd NWCarte Land Application System 10G2 LISS Tennessee Avellins: I General Pesticides
Nand Schmichs San- 100g Say Bartie Wilder Schwer Oppminner (Brie Barties WIPC9) Cratien Water Schwer Oppminner (Brie Barties WIPC9) Cratien Water Schwer Sag Sanner San And San Sanner Sanner Sanner Sanner Sanner Sanner Sanner Sanner Sanner Sanner Sanner	GA0050293 GA3230984	Kingston Waverly	Bartow Camden	Mountain District - Cartenville Coosa Coastal District - Brunswick Satilia	NPDES Individual Permit NPDES Municipal Individual State Issued Permit II Land Application System Municipal	County Government in Effect Privately Owned Facility in Effect	2020-11-17 2021-05-19	2005-12-01 2001-06-01 2003-10-09 2003-10-09 2003-11-01 2003-10-01 2003-10-01 2003-02-01 2003-02-01	2025-11-30 2026-05-31 2028-03-31 2028-03-31 2026-10-31 2023-08-31	4952 4952	4952 4952	0.045	34.222109 31.102809	-84.926615 -81.636179	157 Hardin Bridee Roadkinetter POTW/NPGES Hiethway 17Wawerk - GA 31565 Land Application System
Rose Acre Farms - Oconee Egg Farm Double Bridges Swine Center	GAG980043 GAG920005	Madison Winterville	Putnam Oglethorpe	Northeast District - Athens Oconee Northeast District - Athens Oconee	General Permit Covered Facility General LAG AFO (> 2000 AU) Industrial General Permit Covered Facility General LAG AFO (300 to 2000) Industrial	Privately Owned Facility in Effect State Government in Effect	2020-10-09 2019-02-11	2020-10-09 2029-06-01	2024-03-31 2024-03-31	0252 0291	0252 0291		33.447728 33.898442	-83.435959 -83.244407	864 Reids Road NW Madison, G. General LAS AFO (> 1000 AU) 10195 Double Bridges Rd. Wints Animal Feeding Operations (NPDISS), General LAS AFO (100 to 1000 AU)
Issper, City of (Issper WPCP) KEMRON Environmental Services, Inc. (Former Agri-Cycle Pond Closure Project Permit)		Jasper Talmo	Pickens Jackson	Wastewater Regulatory Progra Cooss Wastewater Regulatory Progra Oconee	NPDES Individual Permit NPDES Municipal NPDES Individual Permit NPDES Industrial	Municipality In Effect Corporation In Effect	2021-10-21 2020-09-22	2021-11-01 2020-10-01	2026-10-31 2023-08-31			1.56 0.18 0.075 0.002 0.0112 0.096	32.000000 34.193639	-84.000000 -83.725527	tbd POTW,NPDES 1184 Main StTalmo - GA 20575 NPDES
Chestatee Development Corporation (Chestatee Development WPCP) Brownings Metal Finishing	GA9220192 GAP250279	Dawsonville Mayoville	Dawson	Mountain District - Cartenville Chattahoochee Wastewater Resulatory Proera Oconee	Individual State Issued Permit II Land Application System Municipal Individual III Permit (Non-NPO) Pretreatment Industrial	Privately Owned Facility in Effect Industrial in Effect	2019-01-16 2018-06-14	2019-02-01 2018-07-01	2024-01-31 2023-06-30	6552 3471	6552,7997 3471 8211	0.075	34.403885 34.252243	-83.984045 -83.561467	9111 Maunille Rd. Mayoville. G. Pretreatment
	GAG279092	Bethlehem Hiram	Barrow Pauldne	Northeast District - Athens Oconee Mountain District - Cartervylle Chattahoochee	General Permit Covered Facility General Subsurface Municipal Individual IU Permit (Non-NPDI Pretreatment Industrial	Privately Owned Facility In Effect Privately Owned Facility In Effect	2020-01-15 2020-10-15	2020-02-01 2020-11-01	2025-01-31 2025-09-30	8211 4952	8211 4952	0.0112		-83.715036 -84.775494	S44 Christmas Aveilethiehem . General Subsurface 300 Thompson RdHisam . GA 32 Postreatment
Hanson Aggregates Southeast, LLC (Walton Quarry) Martin Marietta Materialis, Inc. (Newton County Quarry)	GAP050269 GAG300002 GAG300001	Good Hope Oxford	Walton Newton	Northeast District - Athens Oconee Northeast District - Athens Ocmulgee	Individual III Permit (Non-NPOL Pretreatment Industrial General Permit Covered Facility Minine and Processine Facilities Industrial General Permit Covered Facility Minine and Processine Facilities Industrial	Privately Owned Facility In Effect Privately Owned Facility In Effect Corporation In Effect	2021-07-21 2021-07-29	2021-08-01 2021-08-01	2026-07-31	6552 3671 8211 4952 1623 1623 7999	1423 1423	15.5 0.0582	33.791918 33.633500	-83.537590 -83.890300	4815 Harhway 186Good Hope . Mining and Processing Facilities 57'S Marble DrCkdord . GA 300'S Mining and Processing Facilities
Georgia Department of Natural Resources (Unicol State Park WPCP) Family YMCA of Augusta (Camp Lakeside WPCP)	GA0220066 GAG278098	Helen Lincolnton	White Lincoln	Mountain District - Cartenville Chattahoochee Northeast District - Athens Savannah	Individual State Issued Permit II. Land Application System Municipal General Permit Covered Facility. General Subsurface Municipal	State Government in Effect Privately Owned Facility in Effect	2018-06-19 2020-01-15	2018-05-01 2020-02-01	2023-04-30 2025-08-31 2025-03-31 2022-08-31 2026-07-31 2023-07-31		7999 4952		34.715997 33.708339	-83.725010 -82.368722	1798 Hathway 256, Helen, Geor 1238 Dogwood Drivet incolntor General Subsurface
Bolingreen Nursing Center (Bolingreen Nursing Center WPCP) Chicken of the Sea International (Tuna Canning Plant)	GAGSS0152 GAP050315	Macon Lyons	Monroe Toombs	West Central District - Macon Ocmulgee Coastal District - Brunswick Altamaha	General Permit Covered Facility General PID Municipal Individual IU Permit (Non-NPD) Pretreatment Industrial	Privately Owned Facility in Effect Privately Owned Facility in Effect	2020-03-06 2017-08-03	2020-04-01 2017-09-01	2025-03-31 2022-08-31	4952 2091	4952 2091	0.006 0.3 0.793 3.8	32.939063 32.260704	-83.765013 -82.327352	S29 Bollomeen DriveMacon , G. General PID 129 N Commerce DriveNacon , 4 Protrestment
Midouth Aggregates (Warren County Quarry) Camilla City of ICamilla WPCP)	GAG300083 GA320088	Carnak Carnilla	Warren Mitchell	East Central District - Augusta Savannah Wastewater Regulatory Program Flint	General Permit Covered Facility Mining and Processing Facilities Industrial Individual State Issued Permit II Land Application System Municipal	Privately Owned Facility in Effect Municipal or Water District in Effect	2021-07-21 2018-07-12	2021-08-01 2018-08-01	2026-07-31 2023-07-31	1423 4952	1423 4952	0.793	33.460886 31.237962	-82.637964 -84.292637	75 Cheesing Road, Camak, Ger Mining and Processing Facilities Provious Lane, Camilla, Georgi
Marin-Marinin Maternini, Icc, (Jiwense County Cump) Gongs (Descriptor of Natural Research) (Jimel State Park WPC) Gongs (Descriptor of Natural Research) (Jimel State Park WPC) Gongs (Descriptor State Stat	GAUGODOGO GAUGOD	Stephens Warrenton	Oglethorpe Warren	Warmaret Residency Piezze Concee Mourtant Dischel - Albest Mourtant Dischel - Carterview Mourtant Dischel - Carterview Mourtant Dischel - Carterview Mourtant Dischel - Albest	General Ferral Coursed Earlish Molecus and Procession Facilities induction for the Course of Co	Federal celebratic Gourseau to Medical Management (1997). The celebratic Gourseau to Medical Management (1997) and the celebratic Gourseau to Medical Management (1997). The celebratic Gourseau to Medical Management (1997) and the celebratic Gourseau to Medical Management (1997). The celebratic Gourseau to Medical Management (1997) and the celebratic Gourseau to Medical Management (1997). The celebratic Gourseau to Medical Management (1997) and the celebratic Gourseau to Medical Management (1997). The celebratic Gourseau to Medical Management (1997) and the c	2019-02-11 2021-12-15	2001-0-0-0 2011-0-0 2011-0-0-0 2011-0-0-0 2011-0-0-0 2011-0-0-0 2011-0-0-0 2011-0-0 2011-0-0-0 2011-0-0-0 2011-0-0-0 2011-0-0-0 2011-0-0-0 2011-	2024-03-31 2026-12-31	8052 2091 1422 8052 0091 2421 2421 8059 8059 8059 8059 8050 2272 6512 8052 0241 8052	4900 1413 1798 4900 4900 4900 4900 4900 4900 4900 49	0.049	23.945085 23.888071 23.791918 23.431500 24.715097 23.700228 22.240704 23.40086 21.227062 23.745224 23.405050 23.745224	-83.085126 -82.646183	Self-Chairman Anderhitems - General Standards 1811 Sheeth Self-Self-Self-Self-Self-Self-Self-Self-
Equilibrium Learnin Equilibrium Learnin Equilibrium Learnin Copy of Anno Anno Anno Anno Anno Anno Anno Learnin Copy of Anno Anno Anno Anno Anno Anno Anno Anno	GAG920027 GA9230725	Montezuma Chattahoochee Hills	Macon Fulton	West Central District - Macon Flint Mountain District - Atlanta Chattahoochee	General Permit Covered Facility General LAS AFO (100 to 2000) Industrial Individual State Issued Permit II Land Application System Municipal	Privately Connell Sacility In Officet Assemal Federic Operations In Officet Interest Connell Sacility In Officet Federal Facility (3): Converses in Officet Carporation In Officet Privately Connell Sacility In Officet Assemal Connell Sacility In Officet Assemal Connell Sacility In Officet Assemal Federal Connell Sacility In Officet Carporation	2019-02-11 2018-04-30	2019-06-01 2018-05-01		0241 6552	0241 6552	0.080	32.357140 32.571608 32.676467 31.321377 32.452180 32.448731 32.512008 30.762730 34.180380 34.180380 34.180380 34.160380 34.160380 34.160380 34.160380	-83.979930 -84.737704	1327 Tom Adams Rd. Microsum Animal Feeding Operations (NFOIS), General LAS APO (300 to 1000 AU) 10950 Hutcheson Fern Rd. Chs. Land Application System
Fort Gordon (Recreation Area) Camilla, City of	GAG820018 GAG820061	Appling Camilla	Columbia Mitchell	Migrated (Unknown) Savannah Wastewater Resulatory Proera: Flint	Individual State Issued Permit II Land Application System Municipal General Permit Covered Facility, General Perticides Municipal General Permit Covered Facility, General Perticides Municipal General Permit Covered Facility Minine and Processine Facilities Industrial	Federal Facility (U.S. Governme in Effect Municipal or Water District in Effect	2021-07-20 2021-07-20	2021-08-01 2021-08-01	2023-04-30 2026-07-31 2026-07-31 2026-07-31	4959 4959	4959 4959		22.674247 21.231377	-82.336452 -84.207755	6703 Washington Ridgogling, Ge General Pesticides 20 E Broad St. Camilla. Georgia. General Pesticides
Argos Ready Mix, LLC (Red Oak Concrete Plant) Pledmont Water Company (Doonee Crossing WRF)	GAG300019 GA030G32	College Park Estorton	Fulton Putnam	Mountain District - Atlanta Chattahoochee Northeast District - Athens Oconee	General Permit Covered Facility Minine and Processine Facilities Industrial Individual State Issued Permit II Land Application System Municipal	Corporation in Effect Privately Owned Facility in Effect	2021-07-21 2022-03-18	2021-08-01 2022-04-01	2026-07-31 2027-03-31	3273 6513	3273 6513	0.005 0.500 0.1	33.625380 33.418711	-94.475290 -83.257107	2025 Sullivan RdCollege Park, C Mining and Processing Facilities 563 McGillivrav LnEatonton, Gi Land Application System
Morgan County Board of Commissioners (Madison Lakes WPCP) Johnson Ranch	GA0330965 GAG920038	Madison Thomasville	Morgan Grady	Northeast District - Athens Oconee Southwest District - Albany Ochlockonee	Individual State Issued Permit II Land Application System Municipal General Permit Covered Facility General LAS AFO (200 to 1000) Industrial	County Government in Effect Animal Feeding Operation in Effect	2022-06-23 2019-02-11	2022-07-01 2029-06-01	2027-06-30 2024-03-31	4952 0241	4952 0241		33.513078 30.762710	-83.459065 -84.146850	2731 Extenton RdMadison . GA Land Application System 4092 Haw 93 South Thomasville Animal Feeding Operations (INPOES), General LAS AFO (300 to 1000 AU)
Vulcan Construction Materials, LLC Dalton Quarry Kubota Industrial Equipment, Inc.	GAG300069 GAP050263	Dalton Jefferson	Whitfield Jackson	Wile Central District - Moses - Filt Mourant District - Affairs - Mithabother Mograph (District - Affairs - Mithabother Mograph (District - Affairs - Mithabother Mourant District - Affairs - Mithabother Mourant District - Affairs - Mourant - Mourant Parismon - Mourant - Moura	Indicidual State Issued Fermini I and Agilization System. Manifoldal State Issued State I and Agilization System. Manifoldal State Issued State Issued Issued Indicated	Carporation in Effect Privately Owned Facility Country Coventrement in Effect Animal Faceling Operation Carporation Carporation Carporation Carporation Municipal or Water Dainer Municipal or Water Dai	2021-07-21 2021-09-23	2021-08-01 2021-10-01	2027-03-31 2027-06-30 2028-03-31 2028-07-31 2023-01-31 2022-11-30	1422	1422 3537	0.00 0.046 .19	34.834200 34.180300	-84.911800 -83.596100	\$337 The Administration Associated April (Section 1997) (Section 1
Oak HIII Dairy Clarkerolle, City of (Clarkerolle WTP)	GAGGEOUSE GAGGEOUSE	Leesburg Clarkerville	Lee Habenham	Southwest District - Albany Flint Wastewater Regulatory Prince Chamboouth	General Permit Covered Facility Animal Feeding Operations (NF Industrial General Permit Covered Facility General Winter Treatment Blant Management	Corporation In Effect Municipal or Water District In Effect	2017-12-01 2020-17-21	2021-07-01 2021-01-01	2022-11-30 2025-12-31	gpan	0241 4941	.19	31.783639 34,673000	-84.196100 -83.514000	Oak Hill Dainy Ribenthum: .GA : Animal Feeding Operations (NPDIS), General LAS APO (> 1000 AU), General LAS APO (200 to 1000 AU), NPDIS 608 Sharvaped Corest DriveClar General Water Treatment Plant
Screwen, City of Southern States, LLC	GAGG60159 GA3020140 GAR050136	Screven Hampine	Wayne	Coastal District - Brunswick Satilla Wastewater Regulatory Peners Clief	General Permit Covered Facility. Animal Feeding Coverations: INF Industrial General Permit Covered Facility. General Water Treatment Plan: Municipal Individual State Issued Permit II. Land Application System: Municipal Individual IU Permit 10st—NPDI Frotenatment Industrial	Municipal or Water District In Effect Municipal or Water District In Effect Privately Owned Facility In Effect	2017-06-26 2018-04-10	2017-08-01 2018-05-01	2025-12-21 2022-07-21 2023-04-30	4941 4952 3613	4952 3613,3471		31.476226 33.385017	-82.015532 -84.789960	Sikes Road Screwn, Georgia, 2 Land Application System 20 Georgia Ave. Hamoton, Georgi Potrostment
Salemen Sates, LLL Lavonia, City of (Lavonia WTP) First Baptist Church of Marietta (Chapel Knoll WPCP)	GAGE40156 GA0310944	Martin Canton	Franklin Cheroken		General Permit Covered Facility General Water Treatment Plant Municipal Individual State Issued Permit I Land Application System Municipal	Municipal or Water District In Effect Privately Owned Facility In Effect	2020-12-21 2020-12-17	2019-01-01 2021-01-01 2020-01-01 2021-01-01	2025-12-31 2026-12-31	3613 4941	4941	0.1 0.01 0.5	34.468000 34.174950 31.788298	-83.137000 -84.567450	1491 Pleasant Hill Road/Nartin, Galabid Teater Treatment Plant 800 Steelsbridge Road/Lanton - Land Application System
	GA0220131	Midway	Liberty	Coastal District - Brunswick Ogeochee	Individual State Issued Permit II. Land Application System Municipal General Permit Provinced Exciling Convent Let ACC (200 to 1900) i Individual General Permit Provinced Exciling Convent Let ACC (200 to 1900) i Individual		2020-12-09	2021-01-01		4952	4952 034*		31.788298	81.398637	12601 East Orlinthorse Hahlwar POTW, Land Application System 207 Clarks 94 Easteries Co. 21 Agricul Exercise (MODES) Committee (MODES) Com
Galler County Board of Encades (Dislated Elementary School WFC9) Rowarding Monitor in L. E. Lathenach Rotter Center WFC7) Horspan County Board of Encades (Dislated Elementary School WFC9) Horspan County Board of Center	GAGSS0062 GAGSS0062	Mariene Marien	Commonweal	Bouldraid Volkerin - Europeilo Ecota Gastal District - Brumwick Northeast District - Athesis Mourtain United - Cartervolle Costal District - Cartervolle Tallapoors Castal District - Brumwick Castal District - Brumwick Castal District - Brumwick Allamaha Mourtain District - Athesis Mourtain District - Castervolle Castal Castal District - Stammark Allamaha Mourtain District - Castervolle Costa Mourtain Castal	Indicidual III Priest Blook PHOT Priestment. Indicidual III Priest Blook PHOT Priestment. Indicidual III Priest Blook PHOT Priestment. Indicidual III Salt III Amerikani	Municipality in Effect Animal Feeding Operation in Effect School District in Effect Privately Owned Sacilty in Effect County Government in Effect Carporation in Effect State Government in Effect In Effe	200-04-05 200-04-10 200-04	2029-04-01 2029-04-01 2020-04-01 2020-02-01 2021-05-01 2020-03-01 2028-02-01 2029-07-01	2034-03-31 2025-03-31 2025-03-31 2025-04-30 2025-08-31 2023-03-31	4952 3033	4952 2022 0002 0004	0.004	32.388611 34.635167 32.804806 32.283178 31.900011 32.093320	4-98000000000000000000000000000000000000	Si Giorna Ana Marchino Gen Princerroria Si Giorna Ana Marchino Gen Si Giorna Proposeri Para Si Giorna Ana Change General Change General Si Giorna General Change (Prince) And Anadom General Si Giorna General Change (Prince) And Anadom General Si Giorna General Change (Prince) And Anadom General Si Giorna Change General Change (Prince) Anadom General Si Giorna Change General Change (Prince) Si Giorna Change
Effigham County Good of Commissioners (South W85) Manuals Division of Aircraft Inc.	GA/220016 GA/220016	Guyton Confe's	Effingham Criss	Coastal District - Saurewick Savannah Southaust District - Ahren - Chin	Individual State Issued Permit II Land Application System Municipal Spream Dermit Provinced English Geography Control System To State Issued System State Issued System Individual State Issued System Issued System Issued System Issued System Issued System Issued System Issued Sy	County Government in Effect	2021-06-20 2021-07-14	2021-05-01 2021-05-01	2025-04-30 2025-04-30	4952	4952	0.004 0.02054 0.5 0.115	32.283178 31.000011	-81.292308 -81.292308	805 Low Ground Rights GA 211 General Cooling Water 155 Caselling TriCoolin GA 211 General Cooling Water
Marvair Division of Anxeet, Inc. Department of Natural Resources (Lynntown Road at Gordonia-Altamaha State Park) Years 18, Department of Natural Resources (Lynntown Road at Gordonia-Altamaha State Park)	GA/220255	Reidsville	Tattrail	Coastal District - Brunswick Altamaha	Individual State Issued Permit II Land Application System Municipal	Corporation in Effect State Government in Effect Privately Owned Facility in Effect	2018-01-23	2018-02-01	2023-01-31	7999	7999		32.093320	-82.131311 -82.131311	Lyndown Road, Reiderlife Land Application System
Young Life Properties (Sharp Top Cove WPCP)	GA3330954 GAGG40094	Jasper Bremen	Harakon	Mountain District - Carterville Coosa Wastewater Regulatory Progra Tallapoosa	Individual State Issued Permit C Land Application System Municipal General Permit Covered Facility, General Water Treatment Plant Municipal Individual Chair Land Facility and Facility Content Content Content Content Con	Privately Owned Facility In Effect Municipal or Water District In Effect	2020-12-31	2021-01-01	2024-06-30 2025-12-31	m61 4941	8661,7032 4941	0.05	34.504642 33.736895	-85.161505	76 Came Hose Rid Lasoer. Geor Land Application System 409 Waterwooks Rd, Bereme, G. General Water Treatment Plant 2004 Rd. Tan Chevalled Co. Lond Register Control
Mitchell County Roard of Commissioners (Autry Correctional Institute WPCP) Rockdale County Wallic Schools (General Ray Davis Middle School WPCP) Windy Hill Dairy Inc. (Bud Butcher Dairy)	GA030740 GA030711	Camida Stockbridge	Mitchell Rockdale	Mountain District - Atlanta Ocmulgee	Individual State Issued Permit I: Land Application System Municipal Individual State Issued Permit II: Land Application System Municipal	County Government in Effect School District in Effect	2018-11-15 2020-04-20	2018-12-01 2020-05-01	2023-11-30 2025-04-30	9223	9223 4952	0.3 0.0264	31.188400 33.595636 33.282100	-84.129617 -84.092156	APPLICATION AND THE CONTROL CO
www.dy.Hit Dairy Inc. (Bud autoner Dairy) BAGF Corporation (Crescent Lake Mine)	GAG300065	Senoia Attapulgus	Decatur	Mountain United - Atlanta Flint Southwest District - Albany Ochlockonee	General Permit Covered Facility, Mining and Processing Facilities Industrial General Permit Covered Facility, Mining and Processing Facilities Industrial	School District in Effect Corporation in Effect Corporation in Effect	2021-07-21	2020-05-01 2029-06-01 2021-08-01	2026-03-31 2026-07-31	uz41 1459	9223 4952 0241 1459 4952 1442 7999 4941 4952 2819,2809,2879,2899	0.029	44.282100 30.741200	-94.511500	GO Marchand M, Elwans, G. Goron M. Daniel Marchand Flore GO Marchand M, Elwans, G. Goron M, Wan Tomberth Flore 2011; For Daniel M, Goron, G. A. March Gold, Goronica P. (2000) (2000) (2000) (2000) (2000) 2011; For Daniel M, Goron M, G.
	GA0050251 GAG100037	Wrightsville Lavonia	Johnson Franklin	sast Central District - Augusta Altamaha Northeast District - Athens Savannah	NYOUS Individual Permit NPDES Municipal General Permit Covered Facility General Sand and Gravel Industrial	Municipal or Water District In Effect Privately Owned Facility In Effect	2017-09-12 2020-07-14	2017-10-01 2020-09-01	2022-09-30 2025-08-31	4952 1442	4952 1442	0.029 1.0 0.288	32.716233 34.375804	-82.712627 -83.185943	responsances, winishts/ellin. Geor NPDES Score Bridge Rd. (Near the Interdictional Statements Students)
Wrightsuille, City of (Ohoopee WPCP) River Sand, Inc. Fluvius Reductions Project)		Thomasville Winder	Thomas Barrow	Southwest District - Albany Suwannee Wastewater Resulatory Proma Oconee	seneral Permit Covered Facility Domestic Septage Municipal General Permit Covered Facility General Winter Treatment Plant Municipal	Corporation In Effect Municipal or Water District In Effect	2019-06-03 2020-12-31	2019-07-01 2021-01-01	2024-06-30 2025-12-31	7699 4941	7699 4941	6.2	30.879433 34.033430	-83.883714 -83.715459	u.r.a u.a new s22Thomassille . Domestic Septage 70D Gainesille HehwavWinder General Water Treatment Plant
Wightsulle, Clay of (Dhoopee WPCP) River Sand, Inc., Fluxius Reductions Project) Jones Septic Task, Inc., Winder, City of (HWY ST WTP)	GAGG20008 GAGG40117		Brooks Cobb	Wastewater Regulatory Progras Suwannee Mountain District - Cartersville Chattahoochee	Individual State Issued Permit II Land Application System Municipal General Permit Covered Facility General Cooling Water Industrial	Municipal or Water District In Effect Corporation In Effect	2017-08-21 2020-07-14	2017-09-01 2020-09-01	2022-08-31 2025-08-31	4952 2819	4952 2819,2869,2879,2899	1.3 0.173	30.777610 33.867778	-83.531700 -84.646444	US Hishway MOultman, GA-311 Land Application System 1400 Industry RdPowder Sorine General Cooling Water
Wrightuille, City of Dhoope WCP/ Siver Sand, inc. Flavkue Rection Project) Jones Septic Task, (inc. Worker, City of SWY Ta WFP) Quitman, City of Quitman WCP) Alay North America LLC	GAGG0008 GAGG0017 GAG20022 GAG200015	Powder Springs			General Permit Covered Facility General Water Treatment Plant Municipal General Permit Covered Facility Mining and Processing Sections industrial	Municipal or Water Charict Privately Award Facility Carporation Municipal or Water Charict Municipal or Water Charict Adminicipal or Water Charict Carporation Municipal or Water Charict In Effect Municipal or Water Charict In Effect In Effect In Effect In Effect In Municipal or Water Charict In Effect In Municipal or Water Charict In Effect In Municipal or Water Charict In Effect In Effect In Effect In Effect	2020-12-31 2021-07-21	2037-03-01 2009-09-01 2009-07-01 2017-01-01 2017-09-01 2009-09-01 2003-08-01 2003-08-01 2003-08-01 2003-08-01	2025-08-31 2024-08-30 2025-12-31 2022-08-31 2025-08-31 2025-12-31 2026-07-31 2026-07-31	4941 1423	4941 1423	62 1.3 0.173 2 0.5 0.013	34.985614 33.255650	-84.362249 -82.903472	1500 E Tennessee AseMcCavevi General Water Treatment Plant 1554 Stookin Ed. Scents. Genois Mining and Processing Excition 1654 Stookin Ed. Scents. Genois Mining and Processing Excition 1654 Stookin Ed. Scents. Genois Mining and Processing Excition 1654 Stookin Ed. Scents. Genois Mining and Processing Excition 1654 Stookin Ed. Scents. Genois Mining and Processing Excition 1654 Stookin Ed. Scents. Genois Mining and Processing Excition 1654 Stookin Ed. Scents. Genois Mining and Processing Excition 1654 Stookin Ed. Scents. Genois Mining and Processing Excition 1655 Stookin Ed. Scents. Genois Mining and Processing Excition 1655 Stookin Ed. Scents. Genois Mining and Processing Excition 1656 Stookin Ed. Scents. Genois Mining and Processing Excition 1656 Stookin Ed. Scents. Genois Mining and Processing Excition 1656 Stookin Ed. Scents. Genois Mining and Processing Excition 1657 Stookin Ed. Scents. Genois Mining and Processing Excition 1657 Stookin Ed. Scents. Genois Mining and Processing Excition 1657 Stookin Ed. Scents. Genois Mining and Processing Excition 1657 Stookin Ed. Scents. Genois Mining Excition 1657 Stookin Ed. Scents. Genois Mining Ed. Scen
BASE Convention (Present Lain More) Wright State, Care of Shoops with VOT) Filter Send, Inc., E-Nake Reference Project) James Speric Lein, Inc. Window, Cray of Politics WINTY Columns, Care of Politics WINTY Columns, Care of Columns WINTY MINISTRA OF A STATE OF THE STATE OF THE STATE MINISTRA OF THE STATE OF THE STAT	GAGG20008 GAGG40117 GAG20002 GAG200015 GAGG40045 GAGG00081	Powder Springs McCaywille Sparta	Famin Hancock	Northeast District - Athens Ogrechee			2009-05-20	2019-06-01		8211 0291	8211	0.013	34.568471	-84.969676	5435 Hall Memorial Rd NW. Rer Land Application System 197 Ed Sharuder Rd Duston, G. Animal Seeding Operations (NRDSS) General L45 ASD 000 to 1000 AUI
Harnion Aggregates Southeast, LLC (Sparta Quarry) Gordon County Board of Education (Max Tolbert Elementary School WPCP) Tom Meeks Georgia Family Fami, LLC	GAGGG0094 GAGGG0740 GAGGG0740 GAGGG0740 GAGGG0755 GAGGG0755 GAGGG0755 GAGGG0755 GAGGG0755 GAGGG0755 GAGGG0755 GAGGG0756 GAGGG0756 GAGGG0756 GAGGG0766 GAGGG0766 GAGGG0766 GAGGG0766 GAGGG0766 GAGGG0766 GAGGG0766 GAGGG0766	Powder Springs McCayoville Sparta Resaca Denton	Famin Hancock Gordon Jeff Davis	Northeast District - Athens Ogsechee Mountain District - Canterville Coosa Coastal District - Brunswick Satilla	General Primot Coarme Enrich Louise of Strate Trainment Enrich Machigai Model and Enrich Louise Louise of Strate Trainment Enrich Machigai Model and Enrich Louise Louis	Privately Owned Facility In Effect	2019-02-11				0291		31.677754		
Haroon Aggregate Schauseu, LLC (Sparta Quarry) Gordon Courty Soard of Education (Max Tolbert Elementary School WPCP) Tom Meeks Georgia Family Farm, LLC	GAGE40042 GAGS50076	Powder Springs McCaywille Sparta Resaca Denton Thomson Basley	Fannin Hancock Gordon Jeff Davis McDuffle Appling	Worknesser Regulation Program Tulliparceae Scalement Stockers*-Alleyer Self- S	Individual State Issued Permit II. Land Application System Municipal General Permit Covered Facility. General IAC AFO (300 to 1000). Industrial General Permit Covered Facility. General Winter Treatment Plant Municipal General Permit Covered Facility. General PIPD Municipal	Privately Owned Facility In Effect Municipality In Effect Privately Owned Facility In Effect	2029-02-11 2020-12-31 2020-03-06	2020-04-01	2025-12-31 2025-03-31	4941 8661	0291 4941 8661	1.75	31.677754 33.457618 31.643808	-82.484880 -82.284445	855 Aususta RdThomson - GA 3 General Water Treatment Plant 9420 Blackshear Hehwardlaxler General PID
Haroon Aggregate Schauseu, LLC (Sparta Quarry) Gordon Courty Soard of Education (Max Tolbert Elementary School WPCP) Tom Meeks Georgia Family Farm, LLC	GAGG40042 GAGG50076	Powder Springs McCaywille Sparta Resaca Deston Thomson Basley Statesbors Carteroille	Fannin Hancock Gerdon Jeff Davis McDuffie Appling Bulloch Bartow	Mostreauer Residuals y visual Mostreau Clustet - Almen Mourtain Clustet - Cartervelle Cooss Coastal Obstet - Bummvok Coastal Obstet - Bummvok Coastal Obstet - Bummvok Coastal Obstet - Cartervelle Cooss Coastal Obstet - Cartervelle Cooss Coastal Obstet - Cartervelle Cooss Mourtain Obstet - Cartervelle Cooss	General Permit Covered Facility General Water Treatment Plant Municipal General Permit Covered Facility General PID Municipal	Privately Owned Facility in Effect Municipality in Effect Privately Owned Facility in Effect School District in Effect Corporation in Effect	2029-02-11 2029-12-31 2029-03-06 2029-01-15 2021-07-21	2020-01-01 2020-04-01	2025-03-31 2025-01-31	4941 8661 8211 1423	0291 4941 8661 8211 1423	1.75 0.04 0.01624 0.012	30.741260 32.746233 34.77664 30.679433 34.932430 30.7776 33.867778 33.86778 34.96664 33.35650 34.56871 31.67784 23.457638 24.66871	-82.484880 -82.28445 -81.812100 -84.798897	EC Awasta Rifference CA 3 General Water Treatment Plant 400 Blockhens inflamentalisch General III Gene
Haroon Aggregate Schauseu, LLC (Sparta Quarry) Gordon Courty Soard of Education (Max Tolbert Elementary School WPCP) Tom Meeks Georgia Family Farm, LLC	GAGG40042 GAGG50076	Quernian Pousder Springs McCaywelle Sparta Resaca Deston Thomson Basley Statebono Carterselle Uthonia McIngre	Famin Hancock Gerdon sett Davis McDuffle Appling Bulloch Bartow DeKalb Wikinson	Nacionales Malacia y visuale Nacionales Claricis - Abmai Mourzain Claricis - Abmai Casatal District - Buranwick Coosa Casatal Claricis - Buranwick Sastanash Casatal Claricis - Buranwick Generales Mourzain Claricis - Carterniale - Coosa Mourzain Claricis - Carterniale - Coosa Mourzain Claricis - August - Coosa Esta Certard Claricis - August - Cornulgee Esta Certard Claricis - August - Cornulgee	General Permit Covered Facility General Water Treatment Plant Municipal General Permit Covered Facility General PID Municipal	Anisotropism. In these property of the propert	2029-02-11 2020-12-21 2020-03-06 2020-01-15 2021-07-21 2021-08-01 2028-05-20	2020-01-01 2020-04-01	2025-03-31 2025-01-31	4941 8661 8211 1423 1423 1455	0291 4941 8661 8211 1423 1423 1423	1.75 0.04 0.01634 0.012	31.677754 33.457618 31.643608 32.467800 34.165329 33.706371 32.915946	-82.484880 -82.284445 -81.812100 -84.798897 -84.074420 -83.184310	BGS Assacts Bifferences, CA. Concert Water Treatment Part MOD Billichheir Heinwindunde General 100 216 Stemon Rificiations CA. Concert Substantices MOD Historian Rificiations CA. Concert Substantices MOD Historian Statistications CA. Concert Substantices MOD Historian Statistications CA. Concert Substantices MOD Concert Statistications CA. Moding and Processing Facilities LLL SWM 44 Mod Not-1- alternat WODGS LL SWM 44 MOD CA. STATISTICATION CO.
Homes Agregative Cultures LLC (Captact Custry) Control Custry's larger of Educative Dates Table The Tenertary Choca WOFD) Ten Mentic George Sensity Facust, 1981. Tener Sensity Sensity Facust, 1981. Tener Sensity Sensity Facus Sensity Sensity Colleges Name WOFD; Bullet Custry Sensity of Educative Different Inners Models Sensity WOFD; Bullet Custry Sensity Sensity Sensity Sensity Colleges Name WOFD; Bullet Custry Sensity	GAGG40042 GAGG50076	Quertain Powder Springs McCaywelle Sparta Resaca Denton Thomson Basley Statesboro Cartersille Uthoria Mcirge Sandeovelle Carset	Farmin Hancock Gerden Jeff Davis McDuffle Appling Bulloch Bartow Defail Wildinson Washington Chattabocches	Section of Marchael Confection of Marchael Confection of Marchael Confection of Marchael Confection of Consultation of Consult	General Permit Covered Facility General Water Treatment Plant Municipal General Permit Covered Facility General PID Municipal	Anisotropistos Privately Demonstracily Institute Manicipality Manicipality Institute Manicipality Institute Institute Institute Institute Institute Carporation Institute Industrial Industrial Institute County Covenment Institute Institu	2009-02-11 2020-12-31 2020-03-06 2020-01-15 2021-07-31 2021-08-01 2028-05-30 2029-04-18 2020-12-31	2020-01-01 2020-04-01	2025-03-31 2025-03-31 2026-07-31 2026-07-31 2023-06-30 2024-04-30 2025-12-31	0241 1959 4952 14442 7699 4941 4952 2919 4941 1923 1921 4941 1923 1921 1941 1941 1942 1942 1942 1943 1943 1944	0291 4941 8661 8211 5423 5423 5455,5469 3091	1.75 0.04 0.01624 0.012 10.7 27000	31.67754 33.457618 31.64808 32.48780 34.165329 33.706371 32.915046 33.701933 32.200428	-82.484880 -82.284445 -81.812100 -84.798897 -84.074420 -82.184110 -84.177449 -84.771759	EC. Auston difference, CA.2 General Water Treatment Part ACCIDIONATION IN CONTRIBUTION CONTRIBUTION STATEMENT OF THE CONTRIBUTION CONTRIBUTION SAND UNITED THE CONTRIBUTION CONTRIBUTION SAND UNITED THE CONTRIBUTION CONTRIBUTION LL HOW 444 Storts — Antonion Water
Homes Agregate Scalement LC Cigarda Caurry Code Code Code Spice of Education (See Libert Caurry Code) Ten Meint Long Spice (See Libert Caurry Code) Ten Meint Long Spice (See Libert Caurry Code) Ten Meint Long Spice (See Libert Code) Ten Meint Long Spice (See Libert Code) Ten Spice	GAGG40042 GAGG50076	Quertain Pender Springs McCaynolle Sparta Person District Dis	Farmin Hancock Gerdon Jeff Davis McDuffle Appling Bulloch Bartow DeKab Wilkinson Washington Chattahocchee Barks Carroll	Northwest District - Advanta	General Permit Covered Facility General Water Treatment Plant Municipal General Permit Covered Facility General PID Municipal	Interest Comment Section 1 in Mirror Management Section 1 in Mirror Management Section 1 in Mirror School Districts In Section 1 in Mirror School Districts In Section 1 in Mirror Compression In Officer Industrial In Section 1 in Mirror Industrial Institute In	2009-02-11 2005-03-06 2005-03-06 2005-03-15 2001-07-21 2001-08-01 2008-05-20 2009-04-18 2005-12-31 2006-06-16 2008-02-06	2020-01-01 2020-04-01	2005-03-31 2005-07-31 2006-07-31 2006-07-31 2002-06-30 2004-04-30 2005-06-30 2005-06-30	4941 8661 8211 1423 1423 1455 3691 4941	4941 5423 8211 0291 4941 8661 8211 5423 5423 5455,5469 3091 4941	1.75 0.04 0.01624 0.012 10.7 27000 0 0.27 0.45	31.677754 33.457618 31.641808 32.467800 34.165229 33.706371 32.995966 33.701933 32.300428 34.369297 33.660009	-02.484800 -02.284445 -01.812100 -04.796807 -04.074420 -03.184210 -04.771759 -03.480496 -04.919629	Bibliotheau 20 ECC stretterial Mining and Processing Reliables Bibliotheau 20 ECC stretterial Mining and Processing Reliables U.S. 1009 44 Bibliotheau 20 ECC stretterial Mining and Processing Reliables U.S. 1009 44 Bibliotheau 20 ECC stretterial Mining Strette
Heaven Agengen Leinner, Li Cipinea Garryll Geoffe Cure y Berd of dischool (bits Teller Demetry (mod WCV)) Geoffe Cure y Berd of dischool (bits Teller Demetry (mod WCV)) Thomas, Cipir I (bigger Teller WCV) Thomas, Cipir I (bigger Teller WCV) Thomas (bigger Teller WCV) Thomas (bigger Teller WCV) Thomas (bigger Teller WCV) The Common Common Teller WCV) The Common Common Teller WCV) The Common Common Teller WCV (bigger Teller WCV) Thomas (bigger Teller	GAGGADDA2 GAGGGDDG GAGGDDGG GAGGDDGG GAGGDDGG GAGGDGGG GAGGDGG	Quertain Pender Springs McCaynolls Sparta Person Destroo Thomson Bankey Statesthoo Curtersulls Lithoria McIrigre Sandersulls Cursers Commerce Villa Rica Athers Hatswell	Familin Hancock Gerdon Jeff Davis McDuffie Appling Bulloch Bartow Deliab Williamon Washington Chatatha-oches Banks Carroll Clarke Hatt	Castal Direct - Barmancia Sedila Castal Direct - Barmancia Sedila (Desche Mourtain Direct - Carterville Coosa Mourtain Direct - Carterville Coosa Corrulgee East Central Direct - Martin Source West Central Direct - Martin Source West Central Direct - Mono Contrologue West Central Direct - Mono Contrologue Morrial Direct - Alberta Morrial Direct - Alberta Norrhand Direct - Alberta Norrh	General Herrit Converti Eachts General Water Teachterne West Abuccigint General Herrit Converti Eacht General Water General Herrit Converting General Herrit Converti Eacht General General General Herrit Converti Eachts Michigan der Bereichte General Herrit Converti Eachts Michigan der Bereichte General Herrit General He	Interest Variety of Section 1 in Merce Managing 1 in Merce Managing 1 in Merce Managing 1 in Merce Managing 1 in Merce School District In Offerer Carporation In Offerer Carporation In Offerer Industrial Industrial In Offerer County Government In Offerer In O	2009-00-11 2003-03-06 2003-03-06 2003-01-15 2001-07-21 2001-08-01 2008-08-08 2009-08-18 2003-08-16 2008-08-16 2008-08-16 2008-03-01 2003-01-15 2009-00-15	2003-06-01 2003-06-01 2003-02-01 2003-08-01 2003-08-01 2003-08-01 2003-08-01 2003-08-01 2003-08-01 2003-08-01 2003-08-01 2003-08-01 2003-08-01	2025-03-31 2025-01-31 2026-07-31 2026-07-31 2023-06-30 2025-08-30 2025-12-31 2025-08-30 2023-02-28 2025-03-31 2024-08-31	4952		10.7 27000 0 0.27 0.45 0.0125	31.67774 31.67718 31.64308 32.467800 34.565329 33.705371 32.70503 32.30548 34.70597 33.60009 33.989577 34.202357 34.202357	-02.748680 -02.286465 -01.812100 -04.7482007 -04.7368007 -04.177440 -04.177440 -04.177440 -04.171750 -03.26006 -04.95020 -02.260007	Stall General Manager and Proceeding Sections of Sections (Section Section Sec
Heaven Agengen Leinner, Li Cipinea Garryll Geoffe Cure y Berd of dischool (bits Teller Demetry (mod WCV)) Geoffe Cure y Berd of dischool (bits Teller Demetry (mod WCV)) Thomas, Cipir I (bigger Teller WCV) Thomas, Cipir I (bigger Teller WCV) Thomas (bigger Teller WCV) Thomas (bigger Teller WCV) Thomas (bigger Teller WCV) The Common Common Teller WCV) The Common Common Teller WCV) The Common Common Teller WCV (bigger Teller WCV) Thomas (bigger Teller	GAGGADDA2 GAGGGDDG GAGGDDGG GAGGDDGG GAGGDDGG GAGGDGGG GAGGDGG	Camilla Suscidinge Sendinge Se	Michael Bostaline Cowest and Cowe	Northean Clerkin - Ahman Northean Clerkin - Ahman Northean Clerkin - Chemoral Casara Direct - Normania Casara Direct - Normania Casara Direct - Normania Casara Direct - Normania Normania Northean Clerkin - Amban Northean	General Permit Covered Facility General Water Treatment Plant Municipal General Permit Covered Facility General PID Municipal	Manacipality Manacipality Mendel (Amed Scilly) Mendel (Amed Scilly) Mendel (Amed Scilly) Mendel (Mendel Scilly) Mendel (Mendel Scilly) Mendel (Mendel Mendel	2004-01-15 2000-02-20	2003-08-01 2003-08-01 2003-08-01 2003-08-01 2003-08-01 2003-08-01 2003-08-01 2003-08-01 2003-08-01 2003-08-01 2003-08-01 2003-08-01 2003-08-01 2003-08-01	2005-03-31 2005-07-31 2006-07-31 2006-07-31 2002-06-30 2004-04-30 2005-06-30 2003-02-38 2003-06-30			1.75 0.04 0.01624 0.012 10.7 27000 0 0.27 0.45 0.0125	31.47794 23.47918 21.443008 24.45029 24.50239 23.702371 23.95946 23.70237 23.20028 24.20207 23.66006 23.36027 24.20225 24.20225 23.20342 24.20225 23.20342 24.20225 23.20342	-84 003116. 44 003106 44 111000 44 111100 43 111000 44 111100 44 111100 44 111000 44 111000 44 111000 44 111000 44 111000 44 111000 44 111000 44 111000 45 111000 46 11100000 46 11100000 46 11100000 46 11100000 46 111000000 46 1110000000000000000000000000000000000	Gibliotenan 2012-Controlle Moring and Procurage Sections Gibliotenan 2012-Controlle Moring and Procurage Sections Lt. Sim 44 Allary American 2002-Controlle Section 2012-Controlle Controlle Control
Hearton Agregates Carbon, LLC (Daries Carry) Greet Course, Seed of Active (live Six Heart Carry) To the Mark Greege is hely ferror. LLC Course Special Course, Seed of Active (live Six Heart Carry) To the Mark Greege is hely ferror. LLC Course) special Course (live Six Heart Course) Adult Course; Marcel of Education Stiffen Internation Mark (live More) Adult Course Course (live Six Heart Lace Course) Adult Course Course (live Course) Adult Course Course (live Course) Adult Course	GAGG40042 GAGG50076	Author Springs McCarpyrellin Sparts Sparts Person Deuton Theman Stateshore Stateshore Stateshore Stateshore Stateshore Stateshore Stateshore Stateshore Stateshore Villa Rica Alberts Hattwell Adeleta Garden Chy	Familin Hancock Gerdon Jeff Cowls McChdTie Gerdon Jeff Cowls McChdTie Gerdon Ge	Castal Direct - Barmancia Sedila Castal Direct - Barmancia Sedila (Desche Mourtain Direct - Carterville Coosa Mourtain Direct - Carterville Coosa Corrulgee East Central Direct - Martin Source West Central Direct - Martin Source West Central Direct - Mono Contrologue West Central Direct - Mono Contrologue Morrial Direct - Alberta Morrial Direct - Alberta Norrhand Direct - Alberta Norrh	General Herrit Converti Eachts General Water Teachterne West Abuccigint General Herrit Converti Eacht General Water General Herrit Converting General Herrit Converti Eacht General General General Herrit Converti Eachts Michigan der Bereichte General Herrit Converti Eachts Michigan der Bereichte General Herrit General He	Potatularly Channel facility and Stiffeet Making land 1 and	2009-07-11 2003-07-12 2003-07-12 2003-07-15 2001-07-12 2001-07-12 2001-07-12 2001-07-12 2003-07-12 2003-07-12 2003-07-12 2003-07-12 2003-07-12 2003-07-12 2003-07-12 2003-07-12 2003-07-12	2003-06-01 2003-06-01 2003-02-01 2003-08-01 2003-08-01 2003-08-01 2003-08-01 2003-08-01 2003-08-01 2003-08-01 2003-08-01 2003-08-01 2003-08-01	2025-03-31 2025-01-31 2026-07-31 2026-07-31 2023-06-30 2025-08-30 2025-12-31 2025-08-30 2023-02-28 2025-03-31 2024-08-31	4952	03981 49844 8241 1423 1423 1423 1425, 14650 3001 4944 4952 4952 0398 1423 7699	10.7 27000 0 0.27 0.45 0.0125	31.67794 23.67958 21.64300 24.07950 34.165230 33.70529 33.70528 33.70528 34.26297 33.66699 33.66697 33.66693 33.66693 33.66693 33.66693 33.66693 33.66693 33.66693 33.66693 33.66693 33.66693	-0.1 AMARIES -0.2 AMARIES -0.3 AMARIES -0.4 TABLES -0.	Stall General Manager and Proceeding Sections of Sections (Section Section Sec

Cherokee County Water B. Sewerage Authority (Blverbend WWTP) DAWSCHNILLS, CITY OF (DAWSCHNILLS WPCP) Consolidated Utilities, (n.c. (Black Creek WPCP) Woodbury, City of (Bloodbury WPCP)	GA0050242 GA020179	Rall Ground Dawspraille	Chronices Dawson Bayan Bayan Bayan Bayan Bayan Bart Bart Bart Bart Bart Bart Bart Bart	Mountain District - Cartenville Coosa Mountain District - Cartenville Coosa Coastal District - Brunswick Ogeoche West Central District - Macon - Flint	NPDES Individual Permit NPDES Municipal Individual State Issued Permit II Land Application System Municipal	Municipality in Effect County Government in Effect Privately Owned Facility in Effect Municipal or Water District in Effect Privately Owned Facility in Effect	2022-02-17 2017-03-20	2022-03-01 2017-06-01	2027-02-28 2022-03-31	4952 4952	4952 4952	0.4	34.299813 34.412603	-84.393542 -84.125851	14928 E Cherolee Drikall Groun POTW,NPDES 690 Maple St Stawsonville - GA Land Application System
Consolidated Utilities, Inc. (Black Creek WPCP) Woodbury, City of (Woodbury WPCP)	GA0220179 GA0000002 GA0220079	Savannah Woodbury	Bryan Meriwether	Coastal District - Snunswick Ogeechee West Central District - Macon Flint	individual State Issued Permit II. Land Application System Municipal Individual State Issued Permit II. Land Application System Municipal Individual State Issued Permit II. Land Application System Municipal Individual State Issued Permit II. Land Application System Municipal Individual III Permit Non-NOOI Protestament Industrial Industrial	Privately Owned Facility In Effect Municipal or Water District In Effect	2021-10-05 2018-07-21	2021-11-01 2018-09-01	2026-10-31 2023-08-31	4952 4952 4789	4952 4952	0.1 0.325	32.202324 32.974734	-84.125851 -81.529465 -84.572011	Selbada i Carl Caller Communication For Vigantical Selbada i Carl Caller Selbada i Carl Caller Selbada i Carl Caller Selbada i Carl Caller Selbada i Carl Carl Caller Selbada i Carl Carl Carl Carl Carl Carl Carl Carl
ARI Railizar Services, LLC Fibs Liquefaction Company, LLC Yeagin Farms	GA0050286 GA0050254 GAG040002	Temille Savannah	Washington Chatham	Wastewater Resulatory Promai Oconee Coastal District - Brunswick Savannah	Individual IU Permit Nion-NPOI Pretreatment Industrial NPDES Individual Permit NPDES Industrial	Privately Owned Facility in Effect Corporation in Effect Animal Feeding Operation in Effect	2019-09-23 2019-06-12	2019-10-01 2019-06-14	2024-09-30 2022-11-30		4789 4922 0291	0.0204	32.929956 32.089962	-82.820755 -80.996247 -83.043122	754 Joine RdBentile. CA 1209 Pertentament 1 10th inland RESourcesh. A A 1970S. 645 Stowall Rd, Hartwell, Georgi Animal Feeding Operations (NPDIS), General LAS ARQ > 1000 AU)
	GA020006 GA020006	Hartwell Jefferson	Hart Jackson	Northeast District - Athens Savannah Northeast District - Athens Oconee	NPGS Individual Permit NPGS Individual Permit NPGS Individual Permit Covered Scribt, General LKA AFO (> 2000 AU) Individual Individual State Issued Permit O Land Application System Municipal Individual State Issued Permit II Land Application System Municipal	Animal Feeding Operation in Effect Municipality in Effect Privately Owned Facility in Effect	2019-02-11 2017-08-08	2019-06-01 2017-09-01	2024-03-31 2022-08-31	0291 4952 4952 0291	0291 4952	0.38	34.410002 34.112620	-83.564073	645 Stovall Rd, Hartwell, Georgi Animal Feeding Operations (NPDIS), General LAS APO (> 5000 AU) 775 Peachtree Roadlefferson . Land Application System
Water Utility Management (Stonegate Subdivision WPCP) Tom Meeks Farm - Coffee County	GA030952 GAG020094	Eden West Green	Effingham Coffee	Coastal District - Brunswick Savannah Coastal District - Brunswick Satilia	Individual State Issued Permit II Land Application System Municipal General Permit Covered Facility General LAS AFO (300 to 3000) Industrial	Privately Owned Facility In Effect Privately Owned Facility In Effect	2020-11-16 2019-02-11	2020-12-01 2029-06-01	2025-11-30 2024-03-31	4952 0291	4952 0291	0.0405	32.154655 31.572320	-81.384588 -82.740720	Pebblestone DriveEden . GA 301 Land Application System 436 Whisperwood Road Winst 6 General LAS AFO (300 to 1000 AU)
Inflience, City of Central City (IRCV) What City (IRCV) (IRCV) (IRCV) Edward (IRCV) (IRCV) (IRCV) Edward (IRCV) (IRCV) (IRCV) Edward (IRCV) (IRCV) (IRCV) Edward (IRCV	GAG920094 GAG278084 GAG940029 GAG940008 GAG550963	Lenax	Berrien	Winterwater Readulator Vietnes Conne Castal Discirci Bosswick C. Sewaresh Morthwast Distinct - Athens Connect Distinct - Athens Castal Distinct - Bosswick C. Sewaresh Castal Distinct - Athens Coultwest Distinct - Athens Southwest Distinct - Athensy Constal Distinct - Athensy Constal Distinct - Athensy Constal Distinct - Bosswick C. Sewarese Constal Distinct - Bosswick C. Sewarese Constal Distinct - Athensy Countries Distinct - Athensy Southwest - Athensy Southwes	Insideated and Demot these wides in work and the second se	Absorption of the control of the con	2029-02-11 2020-01-15 2029-02-11 2029-02-11 2020-03-06	2019-04-01 2020-02-01 2019-04-01 2019-04-01 2020-04-01	2024-03-31 2025-01-31 2024-03-31 2024-03-31 2025-03-31	0291 0252 4952	0291	0.0235	31.572320 30.097482 31.331780 31.041283 32.736056 32.4041113 32.367936 32.750500	-82.740720 -83.024800 -83.311050 -81.946337 -83.653239	77: Neuthwei Backfelfman 1. Jude Agelanton System Peledeneen Ordenian CASE Line Agelanton System AB Williamsenson Backfelfman 1. All Line Agelanton System AB Williamsenson Backfelfman 1. All Line Agelanton System AB Williamsenson Backfelfman 1. All Line Agelanton System AB Line Agelanton 1. All Line Agelant
Maria's Rama, LLC (Ashburn Inn and RV Park WPCP)	GAGSS0163 CARSS0163	Auhburn Franction	Turner Tomation	Southwest District - Abany Susannee	General Permit Covered Facility General PID Municipal Industrial Parmit Covered Facility General PID Municipal Industrial III Parmit River MIDN Proteomera	Privately Owned Facility In Effect	2020-03-06 2020-11-09	2020-06-01 2020-12-01	2025-03-31 2025-11-30	4952 2000	4952 2860	0.015	21.726056 22.726056	-82.996327 -83.653229	180 Mornison Land-courser, Ga. Animal Heading Detections (INPULS) Landers (LAS AND IS 1800 AU) 1971 North StreetAirburn, Geo General PID 135 Commerce DiSoperton, GP Protreatment
Sauldine County Warrand Sevenary Facility Authority (Soaldine County WSFA Plant #1) Authority Malant Management County WSFA Plant #1	WPCF GA0050303 GA0050300	Griffin	Spalding	Witeraware Randison Primes Gosses Witeraware Randison Primes Gosses Witeraware Randison Primes Gosses Randison Randison Randison Witeraware Randison Primes Witeraware Randison Randiso	NPDES Individual Permit NPDES Municipal	County Government in Effect	2021-02-17 2021-06-26	2021-03-01 2021-05-01	2026-02-28 2026-04-30	2869 4952 1455	4952 1477	0.015 0.1 0.04 10.7	33.267916 33.379790	-82.620780 -84.278541 -83.118900	200 Chestham Street, GRTin. 6. NPDES 2281 Club Drive/Bonnsboro. GJ NPDES 2281 Club Drive/Bonnsboro. GJ NPDES
Walton County Board of Education (Harmony Elementary School WPCP)	GAG279066	Morroe	Walton	Northeast District - Athens Oconee	General Permit Covered Facility General Subsurface Municipal	School District In Effect	2020-01-15		2025-01-31	8211 1623 3642 4941 3273 0241	8211 1477	0.016			934 Harmony Church Roadhfor General Subsurface
Walnot Curry Stant of Calculation journays (Innerestry School WCF) WASH Abstracts (Inn. Inn. Inflamentary) Classifs Charlestone County (Freezeer Mad 1984 6) Classifs Charlestone County (Freezeer Mad 1984 6) Committee County (Inn. Inn. Inn. Inn. Inn. Inn. Inn. Inn	GMC200009 GMPG01199 GACG40149 GAG200000 GAG2020012 GAG2200172 GMS200014 GAM300014 GAM300015 GAG200017 GAG200017 GAG200017 GAG200017 GAG200017 GAG200017	Dublin	Laurens Chattaboorhee	Wastewater Resultatory Promis Coonee Wast Central District - Marzon - Chattabourbas	General Private Courted Broth Discoursed Standardes Mancipal Mandrage Courted Private Courted Broth Market and Americania Mandrage Mandrage Courted Private Courted Broth Market and Private Courted Broth Discoursed Private Courted Broth Discoursed Private Courted Broth Market and Private Drivate Mandraged Courted Private Courted Broth Discoursed Discoursed Private Courted Broth Discoursed Discoursed Discoursed Private Courted Broth Discoursed Discoursed Discoursed Private Courted Broth Discoursed Discoursed Private Courted Broth Discourse Private Courted Broth Discourse Private Courted Broth Discourse Private P	School District in Effect	2021-07-21 2006-11-16 2020-12-31	2023-08-01 2025-12-01 2025-12-01 2023-01-01 2023-08-01 2023-08-01 2023-08-01 2023-08-01 2023-08-01	2026-07-31 2021-11-30 2025-12-31	3642 4941	3442 4941 2273 0241 0241 4952 6552 7033	0.016 0.74 0.6 0.0115	34.029681 32.505897 33.399213	-83.655666 -82.965243 -84.723266 -81.985302 -82.412050 -81.857948 -84.5577443 -84.657907 -82.959916 -82.959916 -84.566000 -84.566000	Site is sense Charle Sandahi General Saladaria Site Saladaria Saladaria General Saladaria Site Saladaria General Saladaria Site Saladaria General A. J. General Saladaria Site Saladaria General A. J. General Saladaria Site Annual Saladaria General Saladaria Site Annual Saladaria General Saladaria Site Annual Saladaria Site Saladaria Saladaria Site Saladaria Saladaria Site Saladaria Saladaria Site Saladaria Saladaria Site Saladaria Saladaria Site
Georgia Carolina Concrete (Augusta Ready Mix Plant) Greenstone Gruzine #1	GAG300000 GAG900012	Augusta Stapleton	Richmond Jeffenson	East Central District - Augusta Savannah East Central District - Augusta Openichee	General Permit Covered Facility Minine and Processine Facilities Industrial General Permit Covered Facility General LAS AFO (200 to 2000) Industrial	Privately Owned Facility In Effect Animal Feeding Operation In Effect	2021-08-01 2019-02-11	2021-08-01 2029-06-01	2026-07-31 2024-03-31	3273 0241	3273 0241		32.299213 33.442994 33.165790 33.116558 32.216908 33.340126 34.356369	-81.985302 -82.412050	912 Molly Pond Road, Ausuata. Mining and Processing Facilities 1903 Adams Rd. Stooleton, Geo. Animal Feeding Operations (NPDISS General LAS AFO (300 to 1000 AU)
Newberry Dairy Marion County Board of Education (Marion County High School WPCP)	GAG020072 GAG278087	Waynesboro Buena Vista	Burke Marion	East Central District - Augusta Ogeechee West Central District - Macon Flint	General Permit Covered Facility General LAS AFO (200 to 2000) Industrial General Permit Covered Facility General Subsurface Municipal	Privately Owned Facility In Effect School District In Effect	2021-08-01 2029-02-11 2029-02-11 2020-01-15 2020-07-31	2029-06-01 2020-02-01	2026-07-31 2024-03-31 2024-03-31 2025-01-31 2022-04-30	4952 6552	0241 4952	0.008	23.116358 22.219008	-81.857848 -84.517143	355 Hancock Landine RoadWay Animal Feeding Operations (NPOSS), General LAS AFO (300 to 5000 AU) 1 Saels Onlerikanna Vista - GA 3 General Subsurface
Twelve Parks Sewer, LLC (Twelve Parks WPCP) Pledmont Wister Company, Inc. (The Retreat At Lake Lanier WRF)	GA000034 GA030685	Tyrone Gaineraille	Cowets Hall	Mountain District - Atlanta Flint Northeast District - Atlanta Chattahoochee	individual State Issued Permit () Land Application System Municipal individual State Issued Permit II Land Application System Municipal	Privately Owned Facility in Effect Private institutional Developme in Effect	2021-03-18		2026-03-31	3033	6552 7033	0.008 0.1 0.120	33.340126 34.356369	-84.625797 -83.959916	McIntosh Trail, Sharpsburg 202: Land Application System 6982 Grand Oschard Walk. Gair: Land Application System
Rentz, Town of BASF Corporation (Willacoochee Mine)	GAG300051 GAG300067	Rentz Attapulgus	Laurens Decatur	East Central District - Augusta Altamaha Southwest District - Albany Ochlockonee	General Permit Covered Facility General Pesticides Municipal General Permit Covered Facility Mining and Processing Facilities Industrial	City Government in Effect Corporation in Effect	2021-07-20 2021-07-21	2021-08-01 2021-08-01	2026-07-31 2026-07-31	4959 1459 4952	4959 1459		32.381155 30.700100	-82.992898 -84.546900	2124 West Railroad Street Rent General Petiticides South of Drain Smith Road, 0.75 Milking and 855staling 64:085intersection
Crider, Inc.	GA0050312 GA3010300	Nahunta Stillmore	Brantley Erranuel	Coastal District - Brunswick Satilla East Central District - Augusta Altamaha	NPDES Individual Permit NPDES Municipal Individual State Issued Permit II Land Application System Industrial	Municipality in Effect industrial in Effect	2022-04-22	2022-05-01	2027-04-30 2023-02-28	4952 2015	4952 2015 0241	0.2304 0.24	31.218788 32.425400		112 East Paloma DriveNahunta POTW,NPDES 1 Plant Avenue, Stillmore, Geon Land Application System
Crider, Inc. Birdoville Dairy Barrow County Board of Commissioners (Tanners Bridge WPCP)	GA0210300 GAG040034 GA0339314 GAG600022	Millen Bethlehem	Jenkins Rarrow	East Central District - Augusta Savannah Wastewater Resulatory Proerai Oconee	General Permit Covered Facility General LAS AFO (> 1000 AU) Industrial NPDES Individual Permit NPDES Municipal	Industrial in Effect Animal Feeding Operation in Effect County Government in Effect	2019-02-06 2019-02-11 2020-11-17	2018-03-01 2019-06-01 2020-12-01	2024-09-31 2025-11-30	2015 0241 4952 7997	0241 4952	5.0	32.896498 33.913084	-82.211700 -82.069085 -83.742406 -81.286071	Plant Awmun. Scillmons. Geon Land Application System 902 Rosier Road-Rosymbons, G. General Lds. Art Opi-1000 AU) 1113 Bisson Sill Scillathiem. 707WARDES 200 Blue Moon Crossins Pools Reuse
Pooler, City of (Savannah Quarters Country Club) US Army Corps of Engineers (Lake George)	GAG600022 GAG820067	Pooler Eufaula	Chatham Quitman	Coastal District - Brunswick Ogeechee Southwest District - Albany Chattahoochee	General Permit Covered Facility Reuse Municipal General Permit Covered Facility General Pesticides Municipal	County Government in Effect Privately Owned Facility in Effect Federal Facility IU.S. Governme in Effect	2018-06-14	2018-07-01	2023-06-30	7997 9512	7997 9512		32.080794	-81.286071 -85.128876	200 Blue Moon Crossins, Poole Reuse 621 Beams Dr. Eufauls, Alabam General Pesticides
Paulding County Board of Education (Sara M. Ragadale Elementary School WPCP) Pike County Water & Sewerage Authority (Shackleford Road Well)	GAG278077 GAGG60151	Rockmart Zebulon	Paulding Pike	Mountain District - Cartenville Tallapoosa West Central District - Macon Flint	General Permit Covered Facility General Subsurface Municipal General Permit Covered Facility General Water Treatment Plant Municipal	Federal Facility (U.S. Governme in Effect School District in Effect County Government in Effect Municipal or Water District in Effect Federal Facility (U.S. Governme in Effect	2021-07-20 2020-01-15 2020-12-31 2020-01-16 2020-07-06	2021-08-01 2020-02-01 2021-01-01 2019-02-01 2020-08-01	2026-07-31 2025-01-31 2025-12-31 2024-01-31 2025-07-31	9512 8211 4941 4952	8211 4941	0.0148 .0068 0.75 0.07	31.782533 33.921639 33.164843 32.091730 32.077701	-84.998250 -84.305966	CAI Summer Controllands Administration Control Protection Schollands Controllands Administration Schools Schoo
Vienna, City of (South WPCP) Camp Oliver	GA3220244 GA3230624	Vienna Fort Stewart	Dooly Evens	Wastewater Regulatory Program Flint Coastal District - Brunswick Ogeechee	Individual State Issued Permit II Land Application System Municipal Individual State Issued Permit II Land Application System Industrial	Municipal or Water District in Effect Federal Facility (U.S. Governme in Effect	2019-01-16 2020-07-06 2020-02-06	2019-02-01 2020-08-01 2020-03-01	2024-01-31 2025-07-31 2025-02-28	4952	4952 4952 4222	0.75 0.07	32.091730 32.077701 34.158800	-83.809565 -81.815236	Old Americus Road, Vienna, Ger Pretreatment Camo OliverFort Stewart , GA B. Land Application System
Belowine Staty and Commissions 17 men; bdgg 1957) False Cup of General Commissions 17 men; bdgg 1957) False Cup of General Caster County of ListAmm Copp of Coppares plate General ListAmm Copp of Coppares plate General ListAmm Coppares Coppares ListAmm Coppares	GAGIZOGOT GAGZ78077 GAGZ78077 GAGZ60211 GAUZ00214 GAUZ00216 GAUZ00216 GAGZ00215 GAUZ00217	Pendengrass Manchester	Jackson Meriwether	Continue Service - Marco Continue Service - Marco Continue Service - Marco Marco - Marco - Marco - Marco - Marco Marco - M	NISCS school and Permit 1 and Application System Indicated Technology Indicated System Indicated Technology Indicated System Indicated Technology Indicated System Indicated Technology Indicated System Indicated Indic	Initiately United Section 1 of Interest School District Conservation 1 of Infect County Government In Officer Management Water Chairce In Officer Management Water Chairce In Officer Management In Officer Federal Section 9.5. Covernment In Officer Federal Section 9.5. Covernment In Officer Management Water Chairce In Officer Management In Officer In	2019-11-19 2019-02-11	2020-03-01 2018-12-01 2029-06-01	2023-02-28 2023-11-30 2024-03-31		4222 4952 0241 4952	0.020 0.812	34.158800 32.870730 31.914400	-85.138076 -84.998250 -84.305066 -81.805665 -81.85226 -81.672000 -84.584608 -83.385860	BG MC-ESCIN CONCOURGEMENT AND RES BIOL Michia Read, Marchinette Land Application System 210 Chisaberry Landsburille, I Asimal Feeding Operation, (IPDISS), General LAS APO (200 to 1000 AU) GD Peachine Relikchleit, Cel. Land Application System
Schaapman Holsteins, LLC Nicholls, City of (Nicholls LAS)	GAG920235 GA3020267	Abbeville Nichalls	Coffee	Southwest District - Albany Ocmulgee Coastal District - Brunswick Satilla	General Permit Covered Facility General LAS AFO (200 to 1000) industrial Individual State Issued Permit II Land Application System Municipal	Non-Government in Effect Municipality in Effect		2017-02-01	2022-02-20	4952 0241 4952 4952 2537 4952 0241 4959 1842 4941 4952	0241 4952	0.5			310 Chinaberry Lann-Abbaville. 1 Animal Feeding Operations (NPOIS), General LAS APO (100 to 5000 AU) 670 Peachtree RdNicholis. GA L Land Application System
Fort Stewart, Evans Army Airfield	GAUSTOSEY GAUSTOSES GAUSTOS GAUSTO	Coolidge Fort Stewart	Thomas Liberty	Southwest District - Albany Ochlockonee Casital District Ogeechee	Inside date is laused Freme 1 and appliquises signer. Mode of the inside free in the inside free is and appliquises signer. Mode of the inside and inside inside is laused in the inside and inside	Municipality in Effect Municipality in Effect Federal Facility (U.S. Governme in Effect	2019-12-17 2019-09-13 2020-05-27	2020-01-01 2029-10-01 2020-06-01	2024-12-31 2024-08-31 2025-05-31	4952 3537	4952 3537	0.5 0.083 0.05 0.5	31.003438 31.939612 34.953303	-83.867197 -81.515389 -83.374614	COP Nutrieve Reliabilité. De L'intel déposition l'égleme à le heure de Libert L'ALT L'intel deplication l'égleme à le heure de Libert L'ALT L'intel deplication l'égleme à 1600 instructure de l'intellecture de l
Rabun County Water & Sever Authority (Rabun County WWP) Volumbe Graylly Circlemous County Vollain, City of Vollain, City of Rabin County Rabin Count	GA0039152 GAG920097	Rabun Gap Stapleton	Rabun Jefferson	Mountain District - Cartenville Temessee East Central District - Augusta Ogeechee	NPDES Individual Permit NPDES Municipal General Permit Covered Facility General LAS AFO (200 to 1000) Industrial	Federal Facility ALS, Couwmen in Effect Marking on Water District Privately Owned Facility In Effect In Street City Government In Effect Corporation In Effect Marking of Water District Marking of Water District Marking of Water District Marking Name School Clustet Virtually V	2020-05-27 2019-02-11	2020-06-01 2022-01-01	2025-05-31 2024-03-31	4952 0241	4952 0241 4959 1442 4941 4952	0.5	34.953303 33.129656	-83.374614 -82.448850	1650 Yorkhouse Road, Rabus G. Animal Feeding Operations (NPDIS),NPDES 6012 Haw 296 Stableton, GA 30 General LAS AFO (300 to 1000 AU)
Vidana, City of Seaboard GIP PIT	G4G100030	Brunswick	Glynn	Coastal District - Brunswick Altamaha	General Permit Covered Facility General Sand and Gravel Industrial	Corporation in Effect	2019-02-11 2021-07-20 2020-07-14 2020-12-31 2017-08-24	2022-01-01 2021-08-01 2020-09-01 2021-01-01 2017-09-01	2024-03-31 2026-07-31 2025-08-31 2025-12-31 2022-08-31	1842	1442	0	23.129656 22.222035 21.308700 23.222898 22.091679	-82.448850 -82.422763 -81.520500 -84.059513 -82.131115	Golden Isles ParkwayBrunswick General Sand and Gravel
Reidsville, City of (Sherwood Forest WPCP)	GAJ220058	Reidsville	Tattnall	Coastal District - Brunswick Altamaha	Individual State Issued Permit () Land Application System Municipal	Municipal or Water District In Effect	2017-08-24 2027-08-24 2020-10-26	2017-01-01 2017-09-01 2020-11-01	2022-08-31 2025-10-31	4952 4952	4952 4952	.100 0.5 0.3	32.091679	-82.131115	174 Nottingham Drive, Reidavill
Pickers County Board of Education (Tate Elementary School WPCP)	GAGS50092	Tate	Pickens Formation	Mountain District - Carterville Coosa	General Permit Covered Facility General PID Municipal General Permit Covered Facility General PID Municipal	School District In Effect	2020-03-06 2021-08-01	2021-06-01 2021-08-01	2025-03-31 2026-07-31	8211 1623	8211 1423	0.0073	31.909602 34.416450 34.163797	-84.379790 -84.146353	AGG Caccess Harman An Norths PCI Wy, Land Application System 5620 GA Hishway S3, Tahs, Geo General PID 2015 Ronald Reagan Blind, Curn Mining and Processing Facilities
		Eastarollee	Stephens	Wastewater Resulatory Proera Savannah	Individual State Issued Ferniti Land Application System Industrial	Industrial In Effect Privately Owned Facility In Effect	2019-04-02 2020-01-15	2029-05-01 2020-02-01	2024-04-30 2025-01-31	2015	2015	0.25	34.510000 32.252500	-83.279056	Georgia Highway 145, Eastanoli Land Application System
Ohoopee Match Club, LLC [Ohoopee Match Club WPCP] Chatsworth Water Works Commission (W. W. Fincher WTP)	GAG278096 GAG640305 GA0050314 GA3020270	Chatsworth	Murray	Coastal District - Brumwick Altamaha Wastewater Regulatory Prograt Cooss Wastewater Resulatory Prograt Filts East Central District - Augusta Oconee	General Permit Covered Facility General Subsurface Municipal General Permit Covered Facility General Water Treatment Plant Municipal MINISTER Leaf-old-self-self-self-self-self-self-self-self	Municipality in Effect	2020-12-31 2021-10-27	2021-01-01 2021-11-01	2025-12-31 2026-20-31	4941	4952 4941	0.25 0.0132 2.0 0.144 0.75 0.010	34.774142 31.844640	-82.192800 -84.795797	275 Beaver Creek Farm Franck's General Subsurface 1828 Wooding Branch RiChart General Water Treatment Plant 661 Power Dam Boaddhawick NPDK5
Crisp County Power Commission Ash Pond 1 East Dublin, City of (East Dublin WPCP)	GA3220270	East Dublin	Laurens	East Central District - Augusta Oconee	NPDES Individual Permit NPDES Industrial Individual State Issued Permit II Land Application System Municipal Control of Permit Permit III Annual III III III III III III III III III I	Municipality In Effect	2220-04-16	2020-05-01	2025-04-30	4952	4952	0.75	32.544399	-83.944250 -82.881514	106 Holmes DrEast Dublin . GA : POTW.Land Application System
ans Johan, varyor past Johann Per-Ey Georgia Department of Transportation (Next Area SI WPCF) Chamillas Construction, Inc. IAAC Products (Examilies Aluminum Co Inc) Intellinence, City of (IBS North WPCF) Jackson Country (Schools) Based of Education (Gings Bridge Middle/Elementary School) Will Jackson Country (Schools) Based of Education (Gings Bridge Middle/Elementary School) Will Jackson Country (Schools) Based of Education (Gings Bridge Middle/Elementary School) Will Jackson Country (Schools) Based (Education (Gings Bridge Middle/Elementary School) Will Jackson Country (Schools) Based (Education (Gings Bridge Middle/Elementary School) Will Jackson Country (Schools) Based (Education (Gings Bridge Middle/Elementary School) Will Jackson Country (Schools) Based (Education (Gings Bridge Middle/Elementary School) Will Jackson Country (Schools) Based (Education (Gings Bridge Middle/Elementary School) Will Jackson Country (Schools) Based (Education (Gings Bridge Middle/Elementary School) Will Jackson Country (Schools) Based (Education (Gings Bridge Middle/Elementary School) Will Jackson Country (Schools) Based (Education (Gings Bridge Middle/Elementary School) Will Jackson Country (Schools) Based (Education (Gings Bridge Middle/Elementary School) Will Jackson Country (Schools) Based (Education (Gings Bridge Middle/Elementary School) Will Jackson Country (Schools) Based (Education (Gings Bridge Middle/Elementary School) Will Jackson Country (Schools) Based (Education (Gings Bridge Middle/Elementary School) Will Jackson (Schools) Will Jackson (S	GAGSS0153 GAGG20005 GAP050328 GA020230 IPCP) GAG278074 GA020142	Searchise of Searc	Lamenter of Control of	fact of medical fact of the control	Indicated and International Conference of Lond Application System Control Permit C. Lond Application System Absoluted Control Permit C. Lond Application System Absoluted Control Permit Courted East Lond Application System Absoluted Control Permit Courted East Lond Application System Absoluted Control Permit Courted East Lond Application System Indicated Control Permit Courted East Lond Application System Indicated Control Permit Courted Control Permit Lond Application System Indicated Control Permit Lond Control Permit Lond Application System Indicated Control Permit Lond Control Permit Lond Application System Indicated Control Permit Lond Application System Indicated Control Permit Lond Control Permit Lond Application System Indicated Control Permit Lond Control Permit Lond Application System Indicated Control Permit Lond Control Permit Lond Application System Indicated Control Permit Lond Control Permit Lond Application System Indicated Control Permit Lond Control Permit Lond Application System Indicated Control Permit Lond Control Permit Lond Application System Indicated Control Permit Lond Control Permit Lond Application System Indicated Control Permit Lond Control Permit Lond Application System Indicated Control Permit Lond Control P	Planting Goard Gody Comparison Services Accordant Maccopal or More Dates	2020-03-06 2019-06-03 2018-08-07 2018-02-01 2020-01-15	2020-08-01 2019-07-01 2018-09-01 2018-03-01 2020-02-01	2025-03-31 2024-06-30 2023-08-31 2023-02-28 2025-01-31	4952 4941 4911 4952 9199 1711 2254 4952 8211	4911 4952 9199 1711 3354,3471 4952 8211		23.580060 22.634999 23.278725 24.165966 24.069619	-03.577118 -04.86718 -05.113192 -03.640564 -03.477655 -05.101697 -03.577557 -03.196008	Interestate 20 MB 203 Windhow General RD 2120 Holland ReadCathals. GA Domestic Septage 206 Mars Johnson Chr. Franklin. Protrestancet Coocusm Crosk Road. Inflamou PCITW 5100 New York Road Life Road PCITW 5100 New York Road Life Road PCITW 5100 New York Road Edit Road PCITW 5100 New York Road Edit Road PCITW 5100 New York
Jefferson, City of (ISS North WPC9) Jefferson, City of (ISS North Charlette Strategy Strateg	GA3220230 GCD1 GAG278024	Jefferson Athens	Jackson	Wastewater Resulatory Progras October Northwart District - Athens October	Individual State Issued Permit II Land Application System Municipal General Dermit Coursed Excilin. General Subserface Municipal	Industrial In Effect Municipal or Water District In Effect School District In Effect	2018-02-01 2018-02-01	2018-03-01	2023-02-28	4952 9211	4952 9211	0.297 0.027 0.2	34.165966 34.069619	-83.640564 -83.477965	Coossum Creek Road, Jeffenor POTW 1620 New Kines Rode Selfenor Pottw 1620 New Kines Rodes Selfenor Road Selectors
	GA3220142	Waco	Harakon	Mountain District - Cartenville Tallapoosa	Individual State Issued Permit II Land Application System Municipal	Municipal or Water District In Effect Privately Owned Facility In Effect Municipal or Water District In Effect	2019-11-18 2021-08-01	2019-12-01	2024-11-30 2025-06-30	4952		0.2	22,672622	-85.181697 83.577653	INSTANCE VALUE VALUE VALUE ACCEPTED AND ACCEPTED VALUE
Phoenis Alto Industrial Investors LLC Fitzgenald, Water, Light, and Bond Commission (Fitzgerald WPCP) Carmeuse Lime & Stone (Cisco Operation)	GA0010528 GA0020240 GAG000051	Rizgerald	Sen Hill	Southwest District - Albany Ocraligee	Individual State Issued Permit I Land Application System Municipal General Permit Covered Facility Mining and Processing Facilities Industrial	Municipal or Water District in Effect	2016-12-20 2021-07-21	2021-08-01 2017-01-01 2021-08-01	2021-12-31 2026-07-31	2211 4952 1422	2211 4952 1422	0.30 0.06 0.013	34.459018 31.748453 34.955664	-83.196008 -84.748556	564 Camp Brooklyn Roffspeeral Land Application System 749 GA 2Claco, GA 30708 Mining and Processing Facilities
Camman Limé & Diene (Sank Operation) The Camman Limé & Diene (Sank Operation) The Camman Limé & Diene Limé (Sank Operation) Statistica Camman Limé (Camman Limé (Sank Operations WCI) Statistica Camman Limé (Limé Limé (Limé (Sank Operations Camman Limé (Sank Operations Camman Li	GAU030923	Midway	Liberty	Coastal District - Brunswick Ogeochee	General Prevent Coursel facility. Moderate in Facilities in decided in Management Load anglescing-facilities in Management Management Load anglescing-facilities. Management Man	Privately Owned Sacility In Effect Privately Owned Sacility In Effect County Government In Effect Municipal or Water District In Effect	2020-07-14 2021-07-20	2020-08-01 2021-08-01 2021-01-01	2025-07-31 2026-07-31			0.013	31.766926	-81.283596 -82.749451 -85.296540	Fort Morris RoadWidway - GA 3 Land Application System
Haralison County (Harakon WTP)	GAGGAGGGG GAGGGGZZ GAGGGGZZ GAGGGGZZ GAGGGCZZ GAGGGCZZ GAGGGCZZ GAGGGGZZ GAGGGGGG GAGGGGGG GAGGGGGG GAGGGGGG GAGGGGGG	Tallapoosa	Harakon	Wastewater Resulatory Proess Tallapoosa	General Permit Covered Facility General Water Treatment Plant Municipal	Municipal or Water District In Effect	2020-12-31	2021-01-01	2025-12-31	4959 4941 1455 4952 5144 4952	4959 4941 1455 4952 5144 4952 3455	0.04	33.774796 22.991815 22.57636 34.422536 31.852465 22.741751 22.203003 33.922400 32.621908	-85.296540 83.296540	26 Collects St. Harmoniko Ger General Principles 28 Collects St. Harmoniko Ger General Principles 48 Collects St. Harmoniko Ger General Principles 48 Collects St. Harmoniko Ger General Principles 48 Collects St. Harmoniko General Principles Charles St. Harmoniko General Registration (principles Charles St. Harmoniko G. 12 Collects St. Harmoniko General Principles Caralles St. Harmoniko G. 12 Collects St. Harmoni
Koyo Bearings USA LLC Cold Coult County LC (Processes)	GA9050322 CA9050322	Sylvania Sylvania	Screven	Coastal District - Strawick Savannah	Individual IV Permit (Non-NPDI Protestment Industrial	nauropai or Waster Littler E. In Effect Industrial Privately Owned Sacility In Effect In Effect In Interest Industrial Musicipal or Waster Datrict In Effect Privately Owned Sacility In Effect In E	2018-09-05 2018-07-16 2018-07-30 2017-03-07 2018-05-30	2018-10-01 2018-08-01 2018-08-01 2017-08-01 2018-07-01	2023-09-30 2023-07-31 2023-07-31 2022-03-31 2023-06-30	4952 5144	4952	0.04 48.02 0.20 0.05 0.062 10.7	22.757636 24.63536	-83.309498 -81.619062 -84.107757 -81.288934 -83.531007	400 Friendship Rd, Sylvania, Ger Protreatment
Dunham Manh Plantation	GA020011	Richmond Hill	Bryan	Coastal District Ogechee	Individual State Issued Permit 1 Land Application System Municipal	Municipal or Water District In Effect	2017-03-07	2017-04-01	2022-03-31	4952	4952	0.062	31.852445	-81.288934 83.531007	Durham Marsh Road Richmon Land Application System
Stewart County Wister & Sewage Authority (Louisie WTP)	GAGG60116	Louisie	Stewart	Southwest District - Albany Chattahoochee	General Permit Covered Facility General Water Treatment Plant Municipal	Municipal or Water District in Effect	2020-12-31	2021-01-01	2025-12-31	4941 1423 1459	4941		32.203003 33.003000	-84.924724 -84.157000 -84.480351	County Road Silcounie - GA 21 General Water Treatment Part
Martin Marietta Materials, Inc. (Junction City Querry) Thiele Kaolin Company - ICI Warren Courty Mines	GAG300035 GA0050323	Junction City	Talbot	West Central District - Macon Chattahoochee Wastewater Resulatory Proma Savannah	General Permit Covered Facility, Mining and Processing Facilities Industrial	Privately Owned Facility In Effect Privately Owned Facility In Effect	2021-07-21 2021-07-21 2022-04-01	2021-08-01 2021-08-01 2022-06-01	2026-07-31 2026-07-31 2023-09-30	1459	1423 1459	0.003 0.46	32.621928 33.032438	-84.480351 -82.959332	S291 Junction City Hwy, Junctio Mining and Processing Facilities 955 Vesi Road, Description, Geor NPDCS
Chrysalis RE LLC (Whispering Pines Mobile Home Park WPCP) 809 System Crossing 11C Systems Crossing Shorolog Carder WBCP)	GA0023426 GA1030647	Dalton	Whitefield Bookstein	Mountain District - Cartenville Cooss Mountain District - Atlanta Ormalina	N PDGS Individual Permit NPDGS Municipal Individual State Insued Secretary I I and Application Section Municipal	Privately Owned Facility in Effect Privately Owned Facility in Effect	2020-01-14 2020-04-20	2020-02-01 2020-05-01	2025-06-31 2025-04-30	1455 6515	1455 6515	0.038	34.800972 33.618999	-84.923948 -84.980515	
Chrysalis SE LLC (Whispering Pines Mobile Home Park WPCP) EDB Smyrna Chesing, LLC (Smyrna Chesing Shopping Center WPCP) Martin Marietta Materials, Inc (Duby Cjarry) Davishono, City of (Davishoro WPCP)	GA0023426 GA0230647 GAG300024 GA020242	Macon Davishoro	Jones Washington	West Central District - Macon Oconee	General Permit Covered Facility Minine and Processine Facilities Industrial Industrial State Insued Secret II I and Application Contain Municipal	Corporation In Effect Municipality In Effect	2021-08-01 2020-12-09	2021-08-01 2021-01-01	2026-07-31 2025-12-31	1423 4957	1423 4952		32.929858 32.975491	-83.490230 -87.500889	137 Pitts Chapel RdMacon , GA. Mining and Processing Socilities 200 Reservabilit Brittanishnon , G. 2010ki and Application Society
Thomas Concrete of Georgia, Inc. (Alphanetta) County County Withor & Sourceass Authority (0.7 Server WTS)	G40050285 G4GG40131	Alpharetta Neaman	Fulton	Mountain District - Atlanta Chattahoochee Wastewater Remistron Program Clint	NPDES Individual Permit NPDES Industrial General Permit Counsed Excilin. General Water Treatment Start Municipal	Privately Owned Facility In Effect Manicipality In Effect	2020-01-21 2020-12-21	2020-02-01	2025-00-31 2025-12-31	3273 4941	3273 4941	0.12 0.54	34.058136 33.475436	-84.307289 -84.753316	2500 Cumberland Parkway Sain NPDES 610 I same Snith Maurena GA 3 General Water Treatment Blant
Serenity Pointe Homeowners Association (Serenity Pointe WPCP) Broad Vindinator Mine	GAG278100 GA0050750	Lincolnton Tallannous	Lincoln	Northeast District - Athens Savannah Mountain District - Carternollie, Tallannona	General Permit Covered Facility General Subsurface Municipal NOTICS Industrial Industrial	Privately Owned Facility In Effect	2020-01-21 2020-12-31 2020-01-15 2022-01-11 2029-02-11	2020-02-01 2021-01-01 2020-02-01 2022-03-15 2022-04-01	2025-08-31 2025-12-31 2025-01-31 2023-08-31 2024-03-31	1422 4552 2273 4941 4552 1041 0291 1442 4941	1423 4952 2273 4941 4952 2041 0291	0.224 0.12 0.54 0.03465 0.038	34.058136 23.475436 23.780538 23.708947 21.126904	-82.325964 -85.282418	Med las Ocidano, Cal 1073, 1000, page destablishmen. 127 Tim Casp Relievance, Cal Moring, and page destablishmen. 287 Men and Relievance, Cal Moring, and page lastices by page on the call the call of the call
Wynn Swine Farm River Sand, Inc. (Apple Valley)	GAG020036 GAG100039	Moultrie Commerce	Colquitt Jackson	Southwest District - Albany Suwannee Northeast District - Albans Oconee	General Permit Covered Facility General LAG AFO (200 to 1000) Industrial General Permit Covered Facility General Sand and Gravel Industrial	Animal Feeding Operation in Effect Privately Owned Facility in Effect	2020-07-14	2020-09-01	2025-08-31	0291	0291 1442 4941		34.185688	-83.729876 -83.509862	278 Levis RoadMoultrie, GA 31: Animal Feeding Operations (NPOSS), General LAS AFO (300 to 1000 AU) Smith LaneCommerce, GA 305: General Sand and Gravel
Livelinois, C, by a journation on H-O) Themas (Careva of Guidga, Le, Juhanstra) Themas (Careva of Guidga, Le, Juhanstra) Themas (Careva of Guidga, Le, Juhanstra) Servely Politis interesewers Association (Servely Politis WHCF) Servely Politis interesewers Association (Servely Politis WHCF) Servely Servel (Le, Lippis Velley) Colorbou Wilest Work (For Servely WHCF) Colorbou Wilest Work (For Servely WHCF)	GA0002025 GA0002025 GA6278120 GA0002025 GA00002036 GA6100029 GA6400097 GA120028	Columbus Alpharetta	Muscogee Cherokee	Wastewater Resulatory Proera: Chattahoochee Mountain District - Cartenyille: Coosa	General Privati Courted Earlish Microsoft Privation (American Microsoft Privation Courted Facility) (Microsoft Privation Courted Facili	Markicipally in Effect Parkshy Owned Facility in Effect Markicipally in Effect Parkshy Owned Facility in Effect in Ef	2020-12-31 2021-03-18	2021-01-01 2021-04-01	2025-12-31 2026-03-31			0.27 0.025	32.473280 34.190910	-84.922648 -84.000215 -92.500889 -84.752316 -92.25064 -95.222418 -93.728976 -93.500862 -84.987270 -84.987270 -84.987270	ZYK LINE KOLDOWNOWSKI, K.A. LI. AMITE HERDER (OPERATOR) (POPUS), LINEVELL LINE AND (ULUTO 2000 AU) SINIS LINES (COMMERCE, CA. AD CENTER SIGN and OFFICE AND
Existina Assissmentrian, LLE (Edward smiCF) Spream (Inscription Assistantian, LLE (Edward smiCF) Spream (Inscription Assistantian, LLE (Edward Assistantian) Makes Commission Assistantian, LLE (Edward Assistantian) Makes (Commission Assistantian) Makes (Copy of Count MCF) Spream (Inscription Assistantian) Makes (Copy of Count MCF) Spream (Inscription Assistantian) Makes (Copy of Count MCF) Spream (Inscription Assistantian) Makes (Copy of Count MCF) Makes (Copy of Copy of Cop	GAPGCO202 GAPGCO205 GACGCO2099 GACGCO2099 GA320010 GA320010 GA320010 GAGCC211 GAPGCO211 GAGCO2066 GACCC29927 GA32082 GACCC29927 GA32082 GAGCC211 GAGCC2010 GAGCC211 GAGCC2010 GAGCC211 GAGCC2010 GAGCC211 GAGCC21 GA	Kingsland Basley	Camden Appling	We care detect value of conductions when the conduction of the con	Individual IU Permit INon-NPDI Pretreatment Indiustrial Individual IU Permit INon-NPDI Pretreatment Indiustrial	Privately Chared Society In Effect Corporation Infect Industrial Infect Industrial Infect Industrial Infect Industrial Infect Industrial Infect Industrial Infect Corporation Infect Inf				5093 2821 3429 6515 8211 4952	5093 2821,2899	0.288 0.27 0.025 0.05 0.043 0.802 0.0078 1.8 0.015 0.084 0.06			105 industrial Park DrivelGrania Protreatment 1202 E Parker Sr. Basiev, George Protreatment
Vulcan Construction Materials, LLC (Rabun Quarry) Greenleaf Management, LLC (Barnes Mobile Home Park WPCP)	GAG300089 GAG550159	Rabun Gap Gaineraille	Rabun Hall	Mountain District - Cartenyville Tennessee Northeast District - Athens Chattahoochee	Insideate in Peret Disco MIGE Perentament Indicate in Peret Disco MIGE Perentament Indicate in Indicat	Privately Owned Facility In Effect Privately Owned Facility In Effect	2018-04-10 2021-07-21 2020-03-06	2018-05-01 2021-08-01 2020-08-01	2023-04-30 2026-07-31 2025-03-31	1429 6515	2821,2899 1429 6515	0.802	20. ISBN19 21.771267 24.976229 24.996023 23.661898 22. ISBN19 24.922056 24.922056 24.922056 24.922056 24.922056 24.922056 24.922056 24.922056 24.922056	-81.679962 -92.230009 -92.290243 -92.270921 -93.270921 -93.270921 -94.966667 -94.966667 -94.966667 -94.96669 -94.96690 -94.96690 -94.96800 -94.96800 -94.96800 -94.238810	US industrial Pub Discionals Protestante 100 (1944): Exposition of Protestante 100 (1944): Exp
Douglas County Board of Education (Donsett Shoals Elementary School WPCP) Vidalia, City of (South WPCP)	GA3230826 GA3220100	Douglasville Vidalia	Douglas Toombs	Mountain District - Atlanta Chattahoochee Coastal District - Brunswick Altamaha	iskindusal fazie kasuad Permitti Land Application Spriem Municipal kohdusal Sate kasuad Permitti Land Application Spriem General Permitti Land Permitti Land Application Spriem Municipal kohdusal Sate kasuad Permitti Land Application Spriem Municipal Municipal	Municipal or Water District In Effect Municipality In Effect	2025-09-21 2027-04-26 2029-05-20 2020-01-15 2022-04-22	2020-10-01 2017-05-01 2019-06-01 2020-02-01 2022-05-01	2025-09-30 2022-04-30 2022-04-30 2023-04-30 2025-01-31 2027-04-30 2026-07-31	8211 4952	6515 8211 4952	0.0078 1.8	33.681898 32.180058	-84.765770 -82.376913	SBGG Dorsett Shoais Road. Dou. Land Application System 468 Hugh Taylor Road/Vidalia , 6. Land Application System
Brookside Choice Properties (Fellowship Home at Brookside WPCP) City of Varnell (Highland Forest WPCP)	GA030963 GAG278071	Valdosta Varnell	Brooks Whitfield	Southwest District - Albany Suwannee Mountain District - Cartenville Coosa	Individual State Issued Permit II Land Application System Municipal General Permit Covered Facility General Subsurface Municipal	Privately Owned Facility In Effect Municipality In Effect	2019-05-20 2020-01-15	2019-06-01 2020-02-01	2022-04-30 2025-01-31	6552 3699		0.015	30.878690 34.923056	-83.411419 -84.946667	470 Fellowship Home LnValdori Land Application System 389 Nob North DriveNamell . G. General Subsurface
BTD Georgia BASF Corporation (Donaldson Farm Mine)	GA9050311 GAG300066	Dawspruiße Attapulgus	Decatur	Mountain District - Cartersville Coosa Southwest District - Albany Ochlockonee	Individual III Permit (Non-NPDI Pretreatment Industrial General Permit Covered Facility Minine and Processine Facilities Industrial	Corporation in Effect Corporation in Effect	2021-07-21	2021-08-01	2027-04-30 2026-07-31	3499 1459	6552,4952 3499 1459	0.06	34.358732 30.720442	-84.053180 -84.568522	SS impulse Industrial DriveCow Pretreatment North of Drane Smith Road, 0.7 Mining and Processing Facilities
Lumpkin County Water & Sewer Authority (Chestatee Industrial Park WPCP) Pledmont Water Company (Carry Station WRF)	GAG278327 GA3230883	Dahlonega Greensboro	Lumpkin Greene	Wastewater Resulatory Proera: Coosa Northeast District - Athens Oconee	General Permit Covered Facility General Subsurface Municipal Individual State Issued Permit () Land Application System Municipal	Municipality In Effect Privately Owned Facility In Effect	2020-01-15 2017-01-20	2022-02-10 2017-02-01	2025-01-31 2022-01-31	4952 7033	4952 7033		34.436459 33.501451	-83.985009 -83.238810	4610 Carey Station Rd, Greenst Land Application System
Grantville, City of (Colley Street WPCP) Carresville (quarry Sparts, City of (Sparts WPCP)	GAG300121	Grantville Carnesville	Cowets Franklin	Mountain District - Atlanta Chattahoochee Northeast District - Atlanta Savannah	Individual State Issued Permit II Land Application System Municipal General Permit Covered Facility Minine and Processine Facilities Industrial	Municipal or Water District in Effect Corporation in Effect Municipality in Effect	2018-11-15 2021-07-21 2017-01-31	2018-12-01 2022-02-01 2017-03-01	2023-11-30 2026-07-31 2022-02-28	4952 1423	4952 1423 4952	0.15	33.237217 33.390408 33.246019		225 Collev Street. Grantville GA Land Application System GA Hishway 106Carnesville . GF Mining and Processing Sacilities
	GA3010002 GA3010564	Sparta Rincon	Hancock Effingham	Northeast District - Athens Oconee Coastal District - Brunnwick Savannah	General Permit Covered Facility. Minine and Processine Facilities Industrial Individual State Issued Permit (). Land Application System. Municipal Individual State Issued Permit 1. Land Application System. Industrial General Permit Covered Facility. General Water Treatment Plant. Municipal	Municipality in Effect Corporation in Effect Municipal or Water District in Effect	2022-09-20	2022-10-01	2027-09-30	1423 4952 4911 4941	4952 4911	0.8 0.24	32.277930	-83.237301 -82.964045 -81.284200 -84.610254	GA Vishwar 100Carnesville . GA Mining and Processing Facilities 11's Johnny Mart Risparts , GA: Land Application System 3400 McCall Relikroon . GA 12 Land Application System 3400 McCall Relikroon . GA 12 Land Application System 3400 McCall Relikroon . GA 12 Land Application System 3400 McCall Relikroon . GA 10 Land A
Woodbury, City of (Woodbury WTP) Ramah Darom Inc. (Camp Ramah Darom WPCP)	GAGG40120 GA3330753	Woodbury Clayton	Meriwether Rabun	Wastewater Resulatory Proera: Flint Mountain District - Cartersyllie: Savannah	General Permit Covered Facility General Water Treatment Plant Municipal Individual State Issued Permit II Land Application System Municipal	Municipal or Water District In Effect Corporation In Effect	2020-12-31 2020-11-16	2021-01-01 2020-12-01	2025-12-31 2025-11-30		4941 4952	0.027	32.971036 34.946063	-84.610254 -83.495870	
Hagan, City of (Hagan WPCP) SNF Holding Company, Inc.	GA3020062 GAP050246	Claxdon Riceboro	Liberty	Coastal District - Brunswick Ogeechee Coastal District - Brunswick Ogeechee	Individual State Issued Permit II. Land Application System Individual State Issued Permit II. Land Application System Individual III. Permit III. Individual III. Permit III. Individual III. Permit III. Individual III. Permit III. Individual III. Individual II. Individual III. Individual II. Individual III. Individual III. Individual III. Individual II. Individual III. Individual II. Individual III. Individual III. Individual II. Individual III. Individual II. Individual I	Municipality in Effect industrial in Effect	2020-11-16 2019-12-17 2021-12-20 2029-12-19 2021-08-20	2020-12-01 2020-01-01 2022-01-01 2020-01-01 2021-09-01	2025-11-30 2028-12-31 2026-12-31 2028-12-31 2028-10-31	4952 2869	4952 2869	0.027 0.15 0.1 0.00376 2.0	34.946063 32.126708 31.742778 34.209720 32.483904 33.834400	-81.946741 -81.433056	905 Edian Griffin Rd. Cliaton. G. Land Application System 1 Chemical Plant Rd. Riceboro Pretreatment
Hall County Board of Education (Myers Elementary School WPCF) Frito Lay, Inc.	GA3040026 GA3010464	Gaineraille Kathleen	Hall Houston	Northeast District - Athens Oconee Wastewaster Resulatory Proera: Octrulgee	Individual State Issued Permit II. Land Application System Municipal Individual State Issued Permit II. Land Application System Industrial	School District in Effect industrial in Effect	2021-08-20 2021-08-01	2020-01-01 2021-09-01 2021-08-01	2024-12-31 2024-10-31 2026-07-31	2052	4952 2052,2096	0.00376 2.0	34.209720 32.483904	-83.793890 -83.610206	711 Grees StreetGainevalle - G. Land Application System 1200 GA Hishway 247 S. Kathles Land Application System
Walnut Grove, City of (Walnut Grove WPCP)	GM300001 GM300002 GM3010564 GMG00133 GM300012 GM300012 GM300005 GM300005 GM300019 GM300019 GM300019 GM300019	Walnut Grove	Walton	Northeast District - Athens Oconee	salariar Veritit Couries Escalar, Landerly Vision Franchister and Multi-Cigal Section (1997). The Couries Section of Couries Section (1997) and Couries	Municipal or Water District In Effect	2018-11-15 2020-11-25	2018-12-01 2018-12-01 2021-01-01	2023-11-30 2025-12-31	3273 4952	3273 4952	0.05	22.722799 21.499646	-03.495370 -01.965370 -01.965741 -01.431656 -03.743890 -03.410206 -04.471500 -03.840041 -04.855325 -03.745869	The control search of the control of
Official control contr		Moultrie	Colquitt	Waterwater Stadents Place STE Machanish State STE Gast State STE Gast State STE Gast State STE Machanish State STE Machanish STE Macha	Individual State Issued Permit II Land Application System Industrial	Mauricipal of Waster Latticet Corporation Mauricipality Indiatrial School District Indiatrial School District Indiatrial School District Indiatrial Polystate Quanted Sacility Mauricipal or Waster Datrict Corporation Indiatrial Indi	2020-02-21	2020-02-01	2025-02-28	2015	2015 0291 6552	0.0085 1.7	31 158190	-83.745869	700 GA Hishway 123 S. Moultris Land Application System
Jasper, City of (Tate Housing Project WPCP)	GASTIONA GAS	Tate	Pickens	Mountain District - Carterville Coosa	Institute of the time of t	Corporation in Effect Municipal or Water District in Effect Privately Owned Facility in Effect	2019-02-11 2020-05-18 2019-09-13	2029-06-01 2020-06-01 2029-10-01	2024-03-31 2025-05-31 2024-09-30	2015 0291 6552 6515 2273 1422 4852 0254	6552 6717	0.01 0.016 0.0067 3.7 0.12	31.890870 34.401367 34.236122	-81, 745669 -81, 750759 -84, 271872 -84, 281253 -84, 840094 -84, 504703 -82, 878400 -82, 838455 -81, 27544 -83, 631605 -84, 944000 -83, 160790 -83, 160790	TOGO AMBRANE JIEL SANDAR LIEU ANGADO LIEU ANGADO AMBRANE ANGADO ANGADO AMBRANE ANGADO AMBRANE ANGADO ANGADO AMBRANE ANGADO AMBRANE ANGADO A
Ready Mix USA, LLC Communa Lima & Stone (Elliss Operation)	GAG300050 GAG300050	Dallas Ellies	Paulding Glimer	Mountain District - Carterville Cooss Mountain District - Carterville Cooss	General Permit Covered Facility Mining and Processing Facilities Industrial General Permit Covered Facility Mining and Processing Facilities Industrial	Corporation In Effect	2021-07-21 2021-07-21	2021-08-01	2026-07-31	3273 1477	6515 3273 1422 4952 0256	0.0047	33.917294 34.614530	-84.840094 -84.504703	700 Seaboard Chilles - GA 201 Mining and Poncessing Sacilities MSD Televis Departition - GA 201 Mining and Poncessing Facilities
Georgia Department of Public Safety (Georgia Public Safety Training Center WPCP) Diaries's Brids Connection	GA3020201 GA3010518	Forsyth Talmo	Monroe	West Central District - Macon Ocrosigne Northwart District - Athens Ocrose	Individual State Issued Permit II Land Application System Municipal Individual State Issued Remit II I and Application System Industrial	Corporation In Effect Privately Owned Facility In Effect State Government In Effect Corporation In Effect Privately Owned Facility In Effect	2021-07-21 2021-07-21 2027-10-10 2027-07-24 2028-06-14	2021-08-01 2021-08-01 2017-11-01 2017-08-01 2021-05-01	2026-07-31 2026-07-31 2022-10-31 2022-07-31 2023-06-30	4952 0254	4952 0254	0.12	33.917294 34.614530 33.046950 34.098203 32.075334	-83.975400 -87.939455	1000 Indian Springs Dr. Forroth. Land Application System 2661 Arburn MacChinn. GA 20 Land Application System
I-16 West Tract Development Omera, City of IOmera WPCPI	GAG600004 GA020219	Pooler Omesa	Chatham Tift	Coastal District - Brunswick Ogeechee Southwest District - Abary Suwannee	General Permit Covered Facility Reuse Municipal Individual State Issued Permit II Land Application System Municipal	Privately Owned Facility In Effect Municipal or Water District In Effect	2021-09-23	2021-10-01	2026-09-30				31.327631	-81.275544 -83.633605	Blue Moon Crossing and Mosai Reuse SQ2 Grass Farm RdDmess - GA - Land Application System
Kingston Park LLC Kalega LLC	GA010583 GAG920018	Kingston Maxeys	Bartow Oglethorpe	Mountain District - Cartersville Coosa Northeast District - Athens Oconee	Individual State Issued Permit II Land Application System Industrial General Permit Covered Facility General LAS AFO (300 to 1000 / Industrial	Municipal or Water District In Effect Industrial In Effect Animal Feeding Operation In Effect	2021-06-23 2019-02-11	2021-07-01 2029-06-01	2026-06-30 2024-03-31	4952 4952 0291	4952 4952 0291	0.058	34.214700 33.729560	-84.944200 -83.169790	624 Bryant Rd Maxeys, Ga. 306 General LAS AFO (300 to 1000 AU)
Midsouth Paving, Inc. dbs Midsouth Aggregates (Forsyth Quarry) Martin Marietts Materials, Inc. (Augusts Quarry)	GAG300080 GAG300082	Suwanee Augusta	Forsyth Richmond	Mountain District - Cartenyille Chattahoochee East Central District - Augusta Savannah	General Permit Covered Facility Mining and Processing Facilities Industrial General Permit Covered Facility Mining and Processing Facilities Industrial	Industrial Rock Quarry in Effect Corporation in Effect Non-Government in Effect	2021-07-21 2021-07-21	2021-08-01 2021-08-01	2026-07-31 2026-07-31	1423 1423 7032	1423 1423 7032	0.106 6.54 0.021	34.075856 33.536217 33.400000	-84.153009 -82.037732 -84.507778	2001 Peachtree Plows: New Mit. Mining and Processing Facilities 2008 Superior EdAumatia - CA 2 Mining and Processing Facilities 2008 Amontol Editoryetteville - GA 2008/em Substantine
Marsin Marietta Materials, Inc. (Augusts Quarry) Camp Southern Ground (Camp Southern Ground WPCP) Davis Daily LLC	GAG300082 GAG278080 GAG940018	Fayetteville Basiey	Bartow Oglethorpe Fonyth Richmond Fayette Appling Wayee Dawson Bacon Ware Lumpkin Decatur Tatnali Morgan Hall	East Central District - Augusta Savannah Mountain District - Atlanta Filer Countail Oberict - Insurwork Satilla Winstewarter Resulatory Proems Satilla	General Privant Coursel Each Molecular and Processor's Facilities Inducted General Privant Coursel Each Molecular Services Facilities Inducted General Privant Coursel Each Molecular Services Facilities Inducted General Privant Coursel Each General Coursel Privant Coursel Each General Privant Coursel Each General Privant Coursel Each General Privant Coursel Each Services Each Each General Privant Coursel Each Services Each Each Each Each Each Each Each Each	Non-Government in Effect Animal Feeding Operation in Effect	2020-01-15 2019-02-11	2020-02-01 2029-06-01	2025-01-31 2024-03-31	7032 0241 9223	7032 0241 9223		31.591990	-82.304480	268 Amold Ridhyetteville, CA 30586rell Subsurface 430 GA Hishwar 202. Baslev. G. Azimal Feedine Operations (NPOESI General LAS APO I> 1000 ALI) 5007 Shed Richam. CA 31555. General PID
Down Group LC Georgia Chargeress of Carenction (Ringer Caurily State Prison WCCP) Georgia Chargeress of Carenction (Ringer Caurily State Prison WCCP) Adm. Crys of Vision WCCP) Adm. Crys of Vision WCCP) Adm. Crys of Vision WCCP Adm. Crys of Vision WCCP Adm. Crys of Vision WCCP Adm. Crys of Vision Vision Vision WCCP Adm. Crys of Vision Vi		Odum Dawsonville	Wayne Dawson	Wintewaster Resedatory Parens Satilla Mourtain District - Cartensville Cooss Castat District - Burwark Satilla Castat District - Burwark Satilla Mourtain District - Cartensville Chartahocobee Southwert District - Albamy Cholocoaree Castat District - Albam Coorse Wintewaster Resedatory Forems Chartahocobee Bast Certail District - Alpans Coorse Wintewaster Resedatory Forems Chartahocobee Bast Certail District - August Coorse	General Permit Covered Facility General PID Municipal Individual State Issued Permit II Land Application System Municipal	State Government in Effect State Government in Effect	2020-03-06 2017-10-25	2020-06-01 2017-12-01	2025-03-31 2022-11-30	9223 4952	9223 4952	0.027 1.0 0.750 0.4	31.675692 34.362220	-82.120283 -84.133103	1007 Shed RdDdum, GA 31555 General PID 1349 Martin RdDuwsprulile, Gi
Alma, City of (Alma WPCP) Georgia Biomass LLC	GAU220222 GAU220014 GAG200014 GAG200014 GAG200014 GAG200014 GAG200014 GAG2782015 GA02782015 GA020016	Alma Waycross	Racon Ware	Coastal District - Brunswick Satilla Coastal District - Brunswick Satilla	Individual State Issued Permit II Land Application System Municipal General Permit Covered Facility General Cooling Water Industrial	SIZE Government in street SIZE Government in STReet Markicipality in STReet Carporation in STReet Carporation in STReet Carporation in STReet Carporation in STReet Privately Owned Facility in STReet Industrial in STReet	2017-10-25 2022-03-18 2020-07-14 2021-07-29 2021-07-21	2017-12-01 2022-08-01 2020-09-01 2021-08-01 2021-08-01	2022-11-30 2027-03-31 2025-08-31 2026-07-31 2026-07-31	4952 4952 2499 1423 1459	4952 4952 2499 1423 1459	0.750 0.4	34.362220 31.523771 31.257000 34.481178 30.712100	-04.123103 -02.425029 -02.411000 -03.944637 -04.495000 -03.636021 -03.903400	200 Morte Bulletin Sc. (2005 Contrare to Charmists Residentin Sc.) (2015 CPV) (2016 Contrare to 2016 Contrare to Residentin Sc.) (2018 CPV) (2016 Contrare to 2018 Mort Contrare to Contrare to 2018 Morte Contrare to Contrare to Contrare to 2018 Morte Contrare to Contrare to 2018 Morte Contrare to Scandin Contrare to 2018 Morte Scandin
Vulcan Materials Co., LLC (Dahlonega Quarry) BASF Corporation (Complex E Mine)	GAG300014 GAG300064	Dahlorega Attapulgus	Lumpkin Decatur	Mountain District - Cartensville Chattahoochee Southwest District - Albany Ochlockonee	General Permit Covered Facility Mining and Processing Facilities Industrial General Permit Covered Facility Mining and Processing Facilities Industrial	Corporation In Effect Corporation In Effect	2021-07-29 2021-07-21	2021-08-01 2021-08-01	2026-07-31 2026-07-31	9423 9459	1423 1459	0.2304	34.481178 30.712100	-83.944637 -84.495000	983 Red Clair Rats RdDahloness Mining and Processing Facilities South of SR 241 (2.5 Miles south https://doi.org/10.000/10.0000
Fries Fanns, LLC (Tattnall Hatchery) Camp Twin Lakes (Camp Twin Lakes WPCP)	GAP050320 GAG278325	Glecoville Rutledge	Tattnall Morgan	Coastal District - Brunswick Altamaha Northeast District - Athens Oconee	Individual III Permit INon-NPDI Pretreatment Industrial General Permit Covered Facility General Subsurface Municipal	Privately Owned Facility In Effect Privately Owned Facility In Effect	2017-12-11 2020-01-15 2020-06-25	2018-01-01 2021-03-29 2020-07-01	2022-11-30 2025-01-31		0252 4952 2067		31.963567 33.578402 34.195900	-81.929906 -83.636821	444 PM Odum RdGenrylle . GJ Pretreatment 1391 Krencheefoonee RoadRuf General Subsurface
Wrigley Manufacturing Company, LLC Tennille, City of	GA010585 GAG820030	Flowery Branch Ternille	Hall Washington	Wastewater Resulatory Proera: Chattahoochee East Central District - Augusta Oconee	Individual State Issued Permit II Land Application System Industrial General Permit Covered Facility General Pesticides Municipal	Industrial in Effect Municipal or Water District in Effect	2021-07-20	2021-08-01	2025-06-30 2026-07-31	2067 4959	4959	0.064	32.933906		4500 Atlanta Hav. Flowers Bras Land Application System 121 Taylor St. Teonille, Georgia, General Pesticides
KaMin, LLC (Cannon Mine) Bartow, Town of (Rartow WPCP)	GA0050270 GA3020215	Dry Branch Bartow	Hall Washington Tuiggs Jeffenson Henry Putnam Cherokee Bartow Hall Tilt	West Central District - Macon Oconee East Central District - Augusta Ogeechee	General Permit Covered Facility General Pesticides Municipal NPDGS Individual Permit NPDGS Industrial Individual State Issued Permit II Land Application System Municipal	Privately Owned Facility in Effect Municipality in Effect Municipality in Effect	2018-05-30 2020-03-19	2020-01-01 2020-06-01	2023-06-30 2025-03-31	1455 4952 4941 7022 2281 4941 6515	1455,1459 4952	0.05	32.797410 32.872430	-83.356880 -82.467683	Fountain Road- 0.28 miles east NPDES 1401 Washinston St. Bartow - G. POTW, Land Application System
Henry County Water & Sewerage Authority (Tussahaw WTP) University of Georgia (Rock Eagle 4-H Center)	GAGG60323 GAG050294	Jackson Eatonton	Putnam	Wastewater Resulatory Proera: Octrulgee Northeast District - Athens Oconee	General Permit Covered Facility General Water Treatment Plant Municipal NPDES Individual Permit NPDES Municipal	Municipality in Effect State Government in Effect	2020-12-31 2020-03-06	2021-01-01 2020-04-01	2025-12-31 2025-09-31	4941 7032	4941 7032	0.05 36.1 0.155	33.387221 33.412652	-83.978628 -83.398817	199 Preservation Drivelackson - General Water Treatment Plant 250 Rock Earlie Road, Estonton NPDES
Adainville, City of (Lewis Spring WTP)	G4G640092	Adairsville	Rartow	Wastewater Resulatory Proera Coosa	General Permit Covered Facility General Water Treatment Plant Municipal	Municipality In Effect	2020-03-06 2021-08-01 2020-12-31 2020-03-06 2029-02-11	2020-04-01 2021-08-01 2021-01-01 2021-08-01 2029-08-01	2025-03-31 2026-07-31 2025-12-31 2025-03-31 2024-03-31	4941	4941	5.1 0.0093	33.412652 34.366669 34.370169 34.219987 31.505750	-84.947466	77 Twin Bridge Rd NWAdainwill General Water Treatment Plant
Territo, Cay of Markon, Li Caparon Marriy Islando, Li Caparon Marriy Islando, Carany Warte S. Senesings Anthroly (Issuahea WT) Islando, Carany Warte S. Senesings Anthroly (Issuahea WT) Islando Marriy Islando Marriy Anthroly (Islando Marriy Islando Marriy	GAGDIOSIS GAGDIOSIS GAGGAGGAG GAGGAGGAG GAGGAGGAG GAGGAGGAG	traineralile Tifton Surben	Tift Eastein	East Central District - Mapina Groome West Central District - Maless Groome West Central District - Maless Groome Water - March Control Water - March Control Water - March Control Water - March Control Marchard District - Central Control Marchard District - March Control Marchard District - March Control Marchard District - Administry Control Marchard District - Administry Control Marchard District - Central Marchard District - Central Marchard District - Central Marchard District - Central Marchard Displaying years Control Marchard Displaying	General Private Coursel facility. General Privational Municipal Mu	Absorbeith of the control of the con	2020-03-06 2019-02-11 2019-01-07	2021-06-01 2029-06-01 2029-02-01	2025-03-31 2024-03-31 2024-01-31	0241 0241	9010 0241 0272		at.219987 31.505750 34.704704	-03.398017 -04.354068 -04.947466 -03.839612 -03.53600 -04.150372 -03.256977	131 Train St. Trainille, Geans, General Institute Research Bank 221 Center Benedit St. Research Bank 221 Center Benedit St. Research Bank 221 Center Benedit St. Research Bank 221 Center B
Chemical Research and Technology Resolute County for	GA0000205 GA0000000	Valdosta Carter Series	Lowndes Early	Southwest District - Albany Suwannee	NPDES Individual Permit NPDES Industrial	Corporation in Effect	2019-01-07 2021-06-14 2021-07-10	2021-07-01 2021-07-01	2024-01-31 2026-06-30 2025-07-21	2821 2317	2821 2317	13 13 0432	30.838652	-83.256977 -85.0614478	4730 Rock Creek Rd. Suches. G NPOCS 1401 E HIII Avrikidoeta. GA 31 NPOCS 633 Georgia Tubling RoadCedur. NPOCS
Chemical Broducts Corneration	GA0000281 GA0000281	Cartersille Savare	Bartow Counts	Mountain District - Carterville Coosa Washawater Rendston Progra Chattahoonhaa		Privately Owned Facility in Effect Musicinal or Water District in Effect	2018-11-16 2018-05-20	2018-12-01 2018-05-01	2023-08-21 2023-08-21 2024-05-21	2819 4952	2819 2819	0.06	34.150735 34.150735	-85.051468 -84.786005 -94.878037	100 CHARLED A Control To Co. MIRES
Cowetta Courty (Arnal/Sargent WPCF) Taylor County Board of Commissionners (Flant Laurel WPCF) Cowetta County Wilder & Sewer Authority (Arnco WPCF) OMNOVA Solutions, Inc.	G40000302 G40000311	Reynolds Arren	Taylor Counts	West Central District - Macon First Wasterwater Rendston Program Chamber - No.	NPDES Individual Permit NPDES Municipal NPDES Individual Permit NPDES Municipal NPDES Individual Permit NPDES Municipal NPDES Individual Permit NPDES Indiuntial	Municipal or Water District in Effect Municipal or Water District in Effect Municipal or Water District in Effect	2019-05-20 2018-08-07 2019-07-23	2019-06-01 2018-09-01 2019-08-01	2024-05-31 2022-08-31 2024-07-31	4952 4952 4952 2822 2821	4952 4952 4957	0.06 0.12 0.1	33.425589 32.513474 33.421513	-84.874037 -84.119517 -84.857779	and Letterman Ma. Letterman POTW, MINOES 1160 Tommy Pursis Rd, Pages NOTW, MINOES 1160 Tommy Pursis Rd, Pages NOTW, MINOES Helshave S (Willer Alternate 2) POTW, MINOES 1601 Hishway 41 S W. Calhour MINOES
OMNOVA Solutions, Inc.	G40000329	Calhoun	Gordon Whist-14	Mountain District - Carterville Coosa	NPDES Individual Permit NPDES Industrial NPDES Industrial	Industrial in Effect Connection in Effect			2023-07-31	2822	4952 2822 2821	0.272	34.465746		1601 Hishway 41 S.W., Calhour NPOES MGG Pressur Dr SChallen, CA 1 MODES
Silue Ridge Marble & Granite Company, LLC (Nelson Plant) Mesett. Inc. (Rockmart)	G40000485 G40000523	Nelson Rockmart	Pickens Polk	Mountain District - Cartersville Coosa Mountain District - Cartersville Coosa	NPDES Individual Permit NPDES Industrial NPDES Individual Permit NPDES Industrial	Privately Owned Facility In Effect Corporation In Private	2017-04-05 2020-08-21	2017-05-01 2020-09-01	2022-04-30 2025-08-31	3069	3281 3069.3728		34.383159 34.002443	-84.371591 -85.034559	325 Blue Rider AveNelson .GA NPDES 669 Goodwar StRockmart .GA NPDES
Transcentische Leiter (L. (Nebbon Plant) Black Rijst Methors, des Gesche Congueng, LLC (Nebbon Plant) Meggel, Inc. (Rockmert) Merto Scoll Mercins, des Geschl Fastlenen, (Inc. Volenc Construction Neterink, 1/2 (Berensen County) Types Planty Inc. (Leitering Congue) Types Planty Inc. (Leitering Congue) Paylor Georgie Mertile Paylor Georgie Mertile Perior Georgie Mertile Chernick Preduction Capperation	GA0001112 GA0000797	Clarkesille Kennesaw	Habersham Cobb	Mourain District - Carrenville Coosa Wastewater Bandarion Yassen, Charthosothee West Central District - Mosan - Stat Waste Central District - Mosan - Stat Mourain District - Carrenville - Coosa Mourain District -	MeGis reinderal primtir. MeGis reinderal primt	Industrial in Effect Carpara Sion in Street Privately Owned Sacilly in Street Carparation in Street Privately Owned Sacilly in Street	2029-06-05 2027-08-05 2027-08-05 2029-08-21 2029-03-20 2029-03-08	2019-07-01 2017-05-01 2019-09-01 2019-04-01 2019-04-01 2019-04-01	2022-06-30 2022-04-30 2025-08-31 2024-03-31 2025-11-30	3069 3965 1423 2015 2631	2821 3281 3069,3728 3865 5423	0.722614 0.219 0.287	34.597861 34.017556	-84.928765 -84.971591 -85.03859 -81.525203 -84.586247 -84.146597 -85.275569 -84.369105	JULY INTERNATIVE ST. Nr. Landard MYCLS MAIR Pressure STERLINGER, GAT VORTES GAT STERLINGER, GAT VORTES GAT GATE STERLINGER, GAT VORTES LET CANADA GAT GAT GAT GAT GAT GAT GAT GAT GAT GA
Tyson Poutry, Inc. (Cumming Complex) International Paper Company Rome Mill	GA0001074 GA0001104	Cumming Rome	Forsyth Floyd	Wastewater Resulatory Proera: Chattahoochee Mountain District - Carteryville: Coosa	NPDES Individual Permit NPDES Industrial NPDES Industrial NPDES Industrial	Privately Owned Facility In Effect Corporation In Effect	2019-03-08 2017-10-10	2019-04-01 2017-11-01	2023-06-30	2015 2631		40.8	34.197850 34.254592	-84.146597 -85.325569	213 Industrial Park Dr. Cummin: NPDES 238 Mars Bridge Rd SWRome : NPDES
Polycor Georgia Marble Chemical Products Corporation	G40001261 G40001295	Tate Carterpille	Pickens Bartow	Mountain District - Cartersville Coosa Mountain District - Cartersville Coosa	NPDES Individual Permit NPDES Industrial NPDES Individual Permit NPDES Industrial	Privately Owned Facility In Effect Privately Owned Facility In Effect	2017-10-10 2018-03-15 2020-05-04	2017-11-01 2018-04-01 2020-06-01	2022-92-31 2023-03-31 2025-05-31	2819	2631,2611 3281 2819	0.221	34.411065 34.148200	-84.369105 -84.784300	238 Maus Bridae Rd SWRome - I NPDES 200 Georals Mantile LnTata - GJ NPDES 500 Global Mill Richardowing - GA NPDES 500 Global Mill Richardowing - GA NPDES
Koch Foods of Pine Mountain Valley Lockheed Martin Aeronautics Company	GA0001317 GA0001198	Pine Mountain Valley Marietta	Harris Cobb	Wastewater Resulatory Proera: Chattahoochee Wastewater Resulatory Proera: Chattahoochee	NPDES Individual Permit NPDES Industrial NPDES Individual Permit NPDES Industrial	Privately Owned Facility in Effect Federal Facility IU.S. Governme in Effect	2019-07-12 2020-03-19	2019-08-01 2020-06-01 2016-09-01	2024-07-31 2025-03-31 2021-08-31	2819 2015 3721 2621 4911	2015 3721 2621 4911 4911 4911 4911 2211,2261,2262		32.797798 33.932921	-84.814127 -84.534402	14075 GA Hishway 116. Pine M NPDCS 86 South Cobb Drive, Marietta. NPDCS
Georgia Pacific Cedar Springs LLC (AW) Georgia Power Co. (Plant McDonough-Atkinson)	GA0001201 GA0001431	Cedar Springs Smyrna	Early Cobb	Wastewater Regulatory Prograi Chattahoochee Wastewater Regulatory Prograi Chattahoochee	NPDES Individual Permit NPDES Industrial NPDES Individual Permit NPDES Industrial	Corporation in Effect Corporation in Effect		2016-09-01 2022-01-01	2021-08-31 2026-12-31	2621 4911	2621 4911	38.1 99.6 11.88 59.0	31.167510 33.826051	-85.094080 -84.474476	12551 Georgia Hew 273 WestCr NPDCS 5551 5 Cobb Dt Smirma - GA 301 NPDCS
Georgia Power Company (Plant Bowen) Georgia Power Company (Plant Hammond)	GA0001469 GA0001457	Carterselle Rome	Bartow Floyd	Mountain District - Cartersville Coosa Mountain District - Cartersville Coosa	NPDES Individual Permit NPDES Industrial NPDES Individual Permit NPDES Industrial	Privately Owned Facility In Effect Corporation In Effect	2021-11-22 2021-11-06 2029-03-01 2022-09-13 2028-06-29	2021-12-01 2019-04-01	2036-12-31 2036-11-30 2022-12-31 2027-09-30 2020-09-30	4911	4911 4911		34.125556 34.254072	-84.919167 -85.351843	317 Covered Bridge RdCarberov NPDES 5962 Alabama Hwy SWRome . I NPDES
Georgia Power Company (Plant Mitchell) Mount Vernon Mills, Inc.	GA0001465 GA0001422	Albany Trion	Dougherty Chattooga	Mourtain Cotici Carterville Cooss Wasteward Resultatory Forum Catathocyche Wasteward Resultatory Forum Catathocyche Wasteward Resultatory Forum Catathocyche Wasteward Resultatory Forum Catathocyche Mourtain Dateir - Carterville Cooss Mourtain Dateir - Carterville Cooss Southwest Dateir - Manuy Fist Mourtain Dateir - Carterville Cooss Wasteward Resultatory Forum Catathocyche Wasteward Resultatory Forum Catathocyche	NPDES Individual Permit NPDES Industrial NPDES Individual Permit NPDES Industrial	Corporation in Effect Privately Owned Facility in Effect	2022-09-13 2018-06-29	2022-01-01 2021-12-01 2021-04-01 2022-04-01 2022-04-01	2027-09-30 2020-09-30 2024-03-21	2211	4911 2211,2261,2262	46.08	31.444352 34.546437	-84.134990 -85.309600	Side Online Mill Martinerworks, CA, Michael MC, Michae
tech foods of Pine Mountes (Way) Leichee Mark (Way) Leiche Mark (Way	GA0000010 GA00000101 GA00000110 GA00000110 GA0000015 GA0000015 GA0000110	Segret Se	Cowers Taylor Cowers Co	Wisstewater Resulatory Proera: Chattahoochee West Central District - Macon Chattahoochee West Central District - Macon Chattahoochee	AND COLORADO PROPERS AND COLOR	Absorption through a female and the	2019-03-01 2018-09-28 2018-09-28	2019-04-01 2018-10-01 2018-10-01	2023-09-30	2211 4911 4911 4911 4911 4911	4911 4911 4911	54.4 23.14 1.78 0.20	34. 433137 34. 333159 36. 020343 34. 020343 34. 020343 34. 037562 34. 037562 34. 411052 34. 411052 34. 411052 34. 411052 34. 11052 34. 11052 34. 11052 34. 11052 34. 11052 34. 11052 34. 11052 34. 11052 34. 11052 34. 11052 34. 11052 34. 11052 34. 11052 34. 11052 34. 11052 34. 11052 34. 11052 34. 11052 35. 11052 36. 11052 36. 11052 37. 1	-84.309105 -84.74400 -84.844127 -84.534402 -85.094080 -84.744075 -84.919167 -85.21844 -84.134690 -85.309000 -84.897855 -85.895022 -85.074482	To Disease Author, some Flata Line, NPOCES 700 Diver RE, Newmann, Gornal, NPOCES 61 Lee-Country Road 215: Saleen NPOCES 2515 Goal Expock RE, Festion, Gr NPOCES 2515 Goal Expock RE, Festion, Gr NPOCES
	GA0001503 GA0001511	Portion Durwoody	Fulton Manua	Mountain District - Atlanta Chattahoochee	NPDES Individual Permit NPDES Industrial NPDES Individual Permit NPDES Industrial	Privately Owned Facility in Effect Corporation in Effect Privately Owned Facility in Effect	2022-05-19	2022-06-01	2023-09-30 2027-05-31	4911 4911	4911	0.20	33.968351		380 Morean Falls RdDurwoody NPDES
Georgia Power Company (Oliver Dam Hydroelectric Plant) Georgia Power Company (North Highlands Hydroelectric Plant)	GA0001530 GA0001538	Columbus	Muscogee Muscogee	West Central District - Macon Chattahoochee West Central District - Macon Chattahoochee	NPDES Individual Permit NPDES Industrial NPDES Individual Permit NPDES Industrial	Privately Owned Facility In Effect	2018-09-28 2018-09-28	2018-10-01 2018-10-01	2023-09-30 2023-09-30	4911	4911 4911	1.55 0.9072	32.515738 32.499324	-84.999126 -84.996055	1000 Municipal Marina Road, C. NPGES 3800 Ltd Ave, Columbus, Georgi NPGES

Page 3 of 8

Georgia Power Company (Flint River Hydroelectric Plant)	G40001546	Albany	Dougherty	Southwest District - Albany Fliet Winstewater Resulatory Proems Tallapoosa West Central Darrict - Macon Fliet Southwest District - May On Chlockonee Mountain District - Cantenville Coosa	NPDES Individual Permit NPDES Industrial NPDES Individual Permit NPDES Industrial	Privately Owned Facility in Effect	2018-09-28	2018-10-01	2023-09-30	4911	4911	0.060	31.602908	-84.137544	1 Georgia Power Rd, Albany, Ge NPDES
Georgia Power Company (Flint River Hydroelectric Plant) Southwire Company (Carrollian Copper Rod Mill) Warm Springs, City of (Warm Springs WPCP) BASE CORPORATION (ACTAPOLICIES)	G40001571 G40001601	Albany Carrollton Warm Springs Attapulgus Cedartown	Dougherty Carroll Meriwether Decatur Polk Cobb Polk	Wastewater Resulatory Proera: Tallapoosa West Central District - Macon First	MICH Selbadar From MICH Selbadar	Philately Chemed Stately 2 in 18 (Statel 2 in 18 (Statel 2 in 18 i	2019-03-12 2018-12-17 2001-10-09	2019-04-01 2019-01-01 2016-10-27	2024-03-21 2023-12-31 2006-09-30	4911 3351 4952	4911 3351 4952 3295	0.4	33.556545 32.896203 30.735916	5-10000 5-10000 5-10000 5-10000 5-10000 1-1	1 Georgia Power Rd, Albany, Ge NAPOES 272 Central Hish Rd. Carrellon. NAPOES 140 Henderson Roand Warm So POTU, APOES 141 Tegrahand Scheppings, GAMBRES
BASE CORPORATION (ATTAPULGUS) GEO Specialty Chemicals Inc.	GA0001678 GA0001708	Attapulgus Cedartown	Decatur Polk	Southwest District - Albany Ochlockonee Mountain District - Carteryville Coosa	NPDES Individual Permit NPDES Industrial NPDES Individual Permit NPDES Industrial	Corporation in Effect Privately Owned Facility in Effect	2018-08-29			2869	2869,2843	0.36	34.015540	-84.494037 -85.265939	141 Engelhard RidAttspulgus , GASHBES 701 Wissahickon Ave. Cedartov
Caraustar Mill Group, Inc. Rockmart Slate Corporation	GA0001911 GA0001929 GA0001988	AUSTELL Rockmart	Cabb Palk	Wastewater Regulatory Progra Chattahoochee Mountain District - Carteryville Coosa	NPDES Individual Permit NPDES Industrial	Privately Owned Facility in Effect Privately Owned Facility in Effect	2020-04-27 2019-01-28	2020-06-01 2029-03-01 2029-05-01 2029-07-01	2025-05-31 2024-02-29 2024-04-30 2024-06-30	2869 2631 1655 2631 2873 2295 2819	2631 1455		33.817700 33.990258	-84.650000 -85.049075	3400 JOE JERKINS BLUD, AUSTE NPDES 480 S Marble St, Rockmart, Geo NPDES
International Paper (Savannah Mill) PCS Nitrogen Fertilizer, L.P. (Augusta)		Savannah Augusta	Chathan	Coastal District - Brumswick Savannah Wastewater Regulatory Program Savannah	NPDES Individual Permit NPDES Industrial NPDES Individual Permit NPDES Industrial	Privately Owned Facility in Effect Privately Owned Facility in Effect Privately Owned Facility in Effect	2019-04-17	2019-05-01 2019-07-01	2024-04-30 2024-05-30	2671 2873	2631,2611 2873	42.7	32.104117 33.44440	-81.123081 -81.929718	1201 West Lathrop AwSavanna NPDES Columbia Nitroem Road, Aurus NPDES
Thiele Kaolin Company (Deepstep Road)	GA0002135 GA0002178	Sandersville Augusta	Washington	Wastewater Regulatory Progras Occinee Wastewater Regulatory Drogras Savannah	NPDES Individual Permit NPDES Industrial NPDES Industrial	Privately Owned Facility In Effect Privately Owned Exciling In Effect	2022-04-01	2022-04-01	2022-12-31	3295 2019	2873 3295 2819 4011	13.6 0.12	33.025557 33.397776	-82.879913 -01.991307	4062 Decotes Rd. Sandersville. NPDES 1610 Marrie Griffin Selfamente. NSDES
Norfolk Southern Railway Company (Brosnan Yard) SeeGate Terminals Secondary I I C	GA0002135 GA0002178 GA0002364 GA0002453 GA0002453	Macon Swannah	Rbb	West Central District - Macon Ocrosigee Coastal District - Boursain's Separath	NPOCS Individual Permit NPOCS Industrial	Corporation In Effect Shipstelly Depart Exciling In Effect	2022-04-01 2020-01-17 2018-01-23 2021-06-23 2018-08-22	2018-02-01	2023-06-31		4011 2019 4225		32.820982 32.021604	-83.625524 -81.054206	255 Turnin StMacon . GA 21206 NPDES 1600 E Drainfeast 9 Couramenth (NRDES
GOO (perceits) Chemisch Nr. Crowntar Michael (von Nr. Crowntar Michael (von Nr. International Paper (Casanah Mi) International Michael (Casanah Mi) International Mich	GA0002453 GA0002461	AUGTELL AUGTELL August August August August August August August August August	Washington Richmond Ribb Chatham Washington Banks Richmond Richmond	Mourain District - Centervielle Cooss Wastware Headure Verenz Charathochee Mourain District - Centervielle Cooss Coast District - Memorait Samman Wastware Resolution Verenz Gozone Wastware Verenz Gozone Wastware Verenz Gozone Wastware Verenz Gozone Wastware Resolution Verenz Gozone Wastware Resolution Verenz Gozone Wastware Resolution Verenz Gozone Wastware Resolution Verenz Gozone	NOCIS (visidual riverti. NOCIS (industrial NOCIS (visidual riverti. NOCIS (industrial NOCIS (visidual riverti. NOCIS (vis	Privately Owned Facility in Effect	2018-08-22 2021-08-01	2022-04-01 2020-02-01 2028-02-01 2021-05-01 2021-05-01 2021-08-01 2021-08-01 2021-08-01	2022-12-31 2025-06-31 2023-06-31 2023-06-31 2023-08-31 2023-08-31 2028-02-29	2819 1855 2211 1855 3255 1855 1855	1455 2211	3 23.85	23.817700 23.900588 23.106117 23.446460 23.205557 23.20226 22.20082 23.20082 23.20088 24.45008 24.45008 23.45300 23.45300	-82.860097 -83.577557	The Wannington Aus Carloses Will Scheller, St., Charles, C., Carloses Will Scheller, St., Charles, C., William Galler, S., Charles, C., William Galler, S., Charles, C., Carloses Galler, S., Charles, C., Charl
Covia Clay - Hepholitah Facility Morgan Advanced Materials Thermal Ceramics	G40002470 G40002488	Hephribah	Richmond	Wastewater Resulatory Proma: Savannah Wastewater Resulatory Proma: Savannah	NPDGS Individual Permit NPDGS Industrial NPDGS Individual Permit NPDGS Industrial	Corporation in Effect Privately Owned Facility in Effect	2021-06-17 2018-10-18	2021-07-01 2018-11-01	2022-04-30 2023-20-31	1455 2755	1455 3255 1455		33.323920	-82.124440 83.000043	#1 Abion Raddirectabah - GA : NPDES
KaMin, LLC (Wirers Plant Operations)	G40002542	Wrens		Wastewater Regulatory Progras Savannah	NPDES Individual Permit NPDES Industrial	Privately Owned Facility in Effect	2022-06-09	2022-07-01	2027-06-30	1455	1455	8.0 1.72 74.7 0.25 0.8 27.4 4.0		-82-406802 83-005330	2009 Howard Mill RdWhms . GF NPDCS
Thiele Kaolin Company (Buffalo China Operations) International Paper Augusta Mill	GA0002780 GA0002801	Augusta	Washington Richmond	Wastewater Resulatory Proma: Oconee Wastewater Resulatory Proma: Savannah	NPDES Individual Permit NPDES Industrial NPDES Individual Permit NPDES Industrial	Privately Owned Facility in Effect Privately Owned Facility in Effect	2022-04-01 2021-08-12	2022-04-01 2021-09-01	2022-11-30 2024-04-30		1455 2621	74.7	32.963768 33.322000 33.623679	-81.956400	S32B Indian Trail Rd S. Sanders, NPDES 427B Mile Polight Hosykunsts, NPDES 53000 Indiantal Park Blok MCC NPDES 54000 Indiantal Park Blok MCC NPDES
General Mills Operations, Inc. Jackson County Wilker & Sower Authority (Middle Occases WPCF) International Pages Company (Not Winsteaders Add) Wilker & South (Company, Company) Wilker & South (Company, Company) Commande Solutions, ILC Commande Solutions, ILC Amentang Wilker (South Education, Inc. BASE Companion (Microspin Scilling) Littless in Knownood of Geology, Inc. (Didle Allerda Cub WPCF) Littless in Knownood of Geology, Inc. (Didle Allerda Cub WPCF)	G40050239 G40002712	Jefferson	Newton Jackson	Wastewaster ####################################	NISCIS Inductaal Permit NIPOIS Inductaal NISCIS Inductaal Permit NIPOIS Municipal NISCIS Inductaal Permit NIPOIS Induction NISCIS Inductaal Permit NIPOIS Inductaal NIPOIS Inductaal Permit NIPOIS	Corporation in Effect Municipal or Water District in Effect	2022-03-21 2020-04-27	2022-04-01 2020-05-01	2027-03-31 2022-11-30	2063 4952 2611 2015 9711 2819 2009	4952	0.8	34.096306	-83.623455	2359 Winder Handefferson GA POTW_NPOES
Perdue Foods, LLC (Perry, Georgia)	GA0002712 GA0002798 GA0002844 GA0002852 GA0002905	Perry Perry	lackson Chatham Houston Houston Richmond Bibb Wildinson Forsyth Jones Screwe Chatham Wildinson Screwe Chatham Wildinson	Wastewater Resulatory Proma: Octuber	NPOCS Individual Permit NPOCS Municipal al NPOCS Individual Permit NPOCS Industrial al NPOCS Industrial NPOC	Municipal or Water District Advancing a Water District Corporation Corporation Federal Facility IU.S. Governme in Effect Privately Owned Facility In Effect From the Corporation For the Corpor	2020-06-27 2029-06-17 2021-03-17 2018-06-25 2020-12-04	2020-05-01 2019-05-01 2021-04-01 2028-07-01 2021-01-01	2022-11-30 2024-04-30 2026-03-31 2023-05-30 2025-12-31 2027-08-31 2022-08-31 2022-08-31	2015	4952 2611,2062,2816 2015,4212 9711 2819	4.0	34.096306 32.156317 32.442213 32.637303 33.433388 32.777697	-83.628768	2005 Window Washed Winner, Cal. POTM (MODES: 1 Morephological Software Washed Winner; Cal. POTM (MODES: 2 God, Nillahows 2015 Searchers Winner; MODES: 775 Mancos, N. Warren Robbins, 1 MODES: 1500 Columbia Nillangers (Poling MODES: 4500 Columbia Nillangers) (Poling MODES: 4500 Columbia Nillangers) (Poling MODES: 4500 Columbia Nillangers) (Poling MODES: 4500 Columbia Nillangers) (Poling MODES:
Robins Air Force Base Chembrade Solutions, LLC	GA0002925 GA0002925	Warner Robins Augusta	Richmond	Wastewaster Regulatory Progras Octrulgee East Central District - Augusta Savannah	NPDES Individual Permit NPDES Industrial NPDES Individual Permit NPDES Industrial	Federal Facility IU.S. Governme in Effect Privately Owned Facility in Effect	2018-06-25 2020-12-06 2022-08-09	2018-07-01 2021-01-01	2023-06-30 2025-12-31	9711 2819	9711 2819	0.106	32.637303 33.433388	-83.592323 -81.935260	775 Macon St. Warner Robins. I NPDES 1580 Columbia Nitrogen DrAug NPDES
Armstrong World Industries, Inc. BASF Corporation (McIntyre Facility)	G40003077 G40003131	Macon Mc Intyre	Mikimon	Wastewater Resulatory Proma Octudee East Central District - Augusta Oconee Mountain District - Cartenville Chattahoochee	NPDES Individual Permit NPDES Indiustrial NPDES Individual Permit NPDES Indiustrial Individual State Issued Permit () Land Application System Municipal	Corporation in Effect Privately Owned Facility in Effect Privately Owned Facility in Effect	2022-08-09 2020-12-01 2018-01-23	2022-09-01 2020-12-01 2028-02-01	2027-08-31 2022-08-31		3999 5455 7997	3 5.56 0.2625	32.777697 32.865139	-83.653159 -83.236772	4520 Broadwardscon, GA-312 NPDCS 1277 Dedrick RdMc Intrus, GA: NPDCS 5815 Twelfth Failway, Sowanse
Utilities Incorporated of Georgia, Inc. (Dide Atlanta Club WPCP) Douglas Chambers Dairy Inc.	GA3230980 GAG920012	Suwanee Macon	Forsyth Jones		Individual State Issued Permit () Land Application System Municipal General Permit Covered Facility General LAS AFO (1800 to 1000) Industrial	Privately Owned Facility in Effect Privately Owned Facility in Effect	2019-02-11			7997 0241 4952	7997 0241		32.865139 34.078537 32.941059	-84.125477 -83.443245	SRIS Twelfth Fairway, Suwanee 300 Mauzine Dairy Rd Macon. 6 General LAS AFO (300 to 1000 AU)
Hitoria, Town of (Hitoria WPCP) Gulfstream Aerospace Corporation	GA0220033 GA0003255	Hiltonia Savannah	Screven Chatham	Wint Central Startic - Maccin Comulgie Sant Central District - August - Sawsmash Castal District - August - Sawsmash Sant Central District - Mayoria Concre Castal District - Sawsmash Concre Wintersatire Resultatory Years Colorie Wintersatire Resultatory Years Colorie Wintersatire Resultatory Years Colorie Wintersatire Resultatory Years Colorie Castal District Colorie Colorie Castal District Colorie Colorie Castal District Colorie Colorie Colorie Castal District - Sawsmash & Samshash Colorie Castal District - Sawsmash & Castal District Castal District Cas	Individual State Issued Permit II. Land Application System Municipal NPDGS Individual Permit NPDGS Industrial	Municipal or Water District In Effect Privately Owned Facility In Effect Privately Owned Facility In Effect Privately Owned Facility In Effect	2021-01-20 2017-10-25	2021-02-02 2017-11-01	2026-01-31 2022-10-31	4952	0241 6952 2721 1655 2211 1655 1655 1655 1655 1655 1655 1653 1651 1651 1651	0.044 0.004583	32.891421 32.141922	-81.658411 -81.192091	Hetway 24 North-Hitonia . GA: POTW,Land Application System 500 Gulfstream RdSavannah , G NPDES
BASF Corporation (Gordon Plant) King America Finishing, Inc.	G40003271 G40003280	Gordon Sylvania	Wikinson Screven	East Central District - Augusta Oconee Coastal District - Brumwick Ossechee	NPDES Individual Permit NPDES Industrial NPDES Individual Permit NPDES Industrial	Privately Owned Facility in Effect Privately Owned Facility in Effect	2017-08-24	2017-09-01 2022-04-01	2022-08-31	2211	1455 2211	12.01 2.77	32.880833 32.605038	-83.338880 -81.739595	Herhway 18 SourGordon - GA 31 NPDES 1351 Scarboro Hwy, Selvania - G NPDES
Kertucky-Tennessee Clay Company (Sandersville Plant) Imerys Kaplin Inc. (Jefferspraille Facility)	GA000387 GA000395 GA000381 GA000380 GA0003611	Sandersville Jefferspruille	Washington Twints	Wastewater Regulatory Progras Oconee Wastewater Regulatory Progras Oconee	NPDES Individual Permit NPDES Industrial NPDES Individual Permit NPDES Industrial	Indicatrial Privately Owned Facility In Effect Indicatrial Privately Owned Facility In Effect	2019-09-13 2017-08-28	2019-10-01 2017-09-01	2023-02-28 2022-08-31	9455 9455	1455 1455	529	32.969752 32.730903	-82.821897 -83.297974	S14 Kaolin Rd. Sandersville. Gec. NPDES Harbaav 80 Westleffersonville. NPDES
Graphic Packaging International, Inc. (Macon MIII)	GA0003581 GA0003580	Macon Bireheen	Ribb Liberty	Wastewater Regulatory Progras Octologie Countyl Digress	NPDES Individual Permit NPDES Industrial NPDES Industrial	Industrial In Effect Privately Dennet Exciling In Effect	2021-08-17	2021-09-01	2026-08-31	2631	2631,2611	17.28	32.771565	-83.629328 -81.638817	100 Graphic Packasins Internat NPDES 2306 Internity Brown Rd Sirah NDDES
Imperial Savannah, LP Rayonier Performance Fiber, LLC	G40003620	Port Wentworth	Chatham Wayne	Coastal District Ogrechee Coastal District - Brunswick Savannah Coastal District - Brunswick Altamaha Coastal District - Savannah	NPDES Individual Permit NPDES Industrial NPDES Individual Permit NPDES Industrial	Privately Owned Facility in Effect Corporation in Effect	2009-09-13 2007-08-28 2021-08-17 2021-08-23 2018-08-16 2005-12-29	2021-08-01 2021-32-02 2027-11-01 2027-08-01 2022-08-01 2027-08-01 2021-08-01 2021-08-01 2021-08-01 2028-05-01 2028-05-01	2023-02-28 2022-08-21 2026-08-21 2026-08-20 2023-08-20 2023-08-20 2021-06-21	2062 2611	2062 2611	5.29 17.28 24.3 1.1232 70	32.143382 31.660634	-81.148267 -81.848618	201 Oxrand Dr. Port Wertwort1 NPDES 6470 Savannah Hawlesup, GA ; NPDES
Dougle Cardinin Calvy Inc. Black, New Different WCT Black Carporation (Entire Medical WCT) Black Carporation (Entire Medical WCT) Black Medical Entire Medical Section (Entire Medical WCT) Black Medical Entire Medical Section (Entire Medical WCT) Black Medical Section (Entire Medical WCT) Black Medical Section (Entire Medical WCT) Black Medical Medical Medical Medical WCT) Black Medical	GA0003646 GAGG40114	Savannah Flowery Branch	Washington Tuiggs Bibb Liberty Chatham Wayne Chatham Hall	Coastal District Savannah Wastewater Resulatory Proera: Chattahoochee	General Fremt Coursel Exciting Control Lett POI (2015 to 1000). Industrial Andread Lett Pois Interferent Lett April Coursel Co	Corporation in Effect Privately Owned Facility in Effect Municipality in Effect	2019-07-19 2020-12-21	2019-08-01 2021-01-01	2024-07-31 2025-12-31	2211 1465 1465 1465 2631 2611 2611 2616 2616 2611 2731 2819 2819 2801	2816 4941		22.991401 22.941022 22.980023 22.965528 22.965752 22.736963 22.77555 21.74668 22.142382 21.665634 22.982177 34.2081277	-81.028026 -83.922709	200 March David March Colombia (144 600 DBIs 1000 Mol March 2 March March March Colombia (144 600 DBIs 1000 Mol March March
City of Thomson (Mattex Creek WPCP)	GAJ020252	Thomson		Wastewater Regulatory Progras Savannah		Municipal or Water District in Effect	2020-11-01		2025-10-31	4952	4952	0.171		-82.533292 81.510543	425 State Coach RoadThomson POTW,Land Application System
Brunowick Cellulose, LLC Savarnah Yacht Cerler, Inc. Olin Carperation	GA0003654 GA0003671 GA0003719	Savannah	Glynn Chatham Richmond	Coastal District - Brunswick Satilla Coastal District Savannah Wastewater Resulatory Proess Savannah	NPDES Individual Permit NPDES Industrial NPDES Individual Permit NPDES Industrial	Privately Owned Facility in Effect Privately Owned Facility in Effect Corporation in Effect	2018-07-03 2018-06-08 2020-03-19	2018-08-01 2018-07-01 2020-08-01	2023-07-31 2023-06-30 2025-03-31	3731	3731 3810	13.1	32.096616 33.344600	-81.112930 81.000700	301 N Lathrop Ave. Savannah. C NPDES
Unit unspiration. District printing and a state of the st	GA0003725	Brunswick Montines	Gynn	Coastal District - Brumwick Satilla	NPOSE skoldukal Premit NPOSE indukated NP	Privately Owned Facility in Effect Privately Owned Facility in Effect	2021-09-23 2021-09-23	2021-00-01 2020-01-01 2021-07-01 2021-07-01 2028-00-01 2027-08-01 2028-01-01 2022-04-01	2022-07-21 2024-12-21 2023-02-28 2023-02-08 2023-05-21 2022-05-21	2861	2611 2731 2819 2861 4911 4911 2952 4911	13.1 1.2 58.0 0.576 1.18 0.42 112.9	31.530712 31.17248 32.096616 32.346600 31.56482 31.52540 31.213807 32.115465 32.25685 31.334167 33.34167 33.34167 33.34167 33.34167	-81.481077 83.051451	Solid December South Performance Monthly Solid December Solid Dece
Georgia Power Company (Plant McManus)	GA0003735 GA0003786 GA0003794 GA0003841 GA0003883	Brunswick	Glynn	Coastal District - Bruntwick Satilla East Central District - Augusta Savannah Coastal District - Brunswick Satilla Coastal District Savannah Coastal District Savannah	NODES Induktian Permit NOTES Induktian NODES Indu	Corporation in Effect	2021-09-23 2029-12-06 2021-05-28 2028-09-27 2022-01-26 2027-05-16	2021-07-01	2023-02-28		4911	1.18	31.213627	-81.545118	1 Criscom Island Drikrumswick. 6 NPDES
Georgia Power Company (Plant McIntosh)	G40003883 G4000120	Rincon	Effingham	Coastal District Savannah	NPDES Individual Permit NPDES Industrial	Corporation in Siffect Privately Owned Facility in Siffect Industrial in Siffect Privately Owned Facility in Siffect Privately Owned Facility in Siffect Corporation in Siffect In Siffect Corporation in Siffect Industrial	2022-01-26	2018-10-01 2022-02-01	2025-05-31	4911	4911	113.9	32.355835	-81.148300 -81.168300	Ga Hay 275, Rincon, Georgia, 3. NPDES
Star Thread Energy Partners, LLC (Barnett Shoaks Hydroelectric Plant)	GA0004138 GA0004146	Watkinselle	Oconee	Coastal Obstict - Reunswick Savannah Coastal Obstict - Reunswick Affaranha Wastewater Resulatory Proma Occore Mountain District - Carteroville Savannah Northeast Obstict - Athens Ocraligee	NPDES Individual Permit NPDES Industrial	Privately Owned Facility in Effect	2017-03-16 2017-12-11 2022-03-21	2018-01-01	2022-05-31 2022-11-30 2027-03-31	4911	4911		33.839461	-83.309784	Barnett Shoak Rd Ind Minor - NO.0065
Georgia Power Company (Burton Hydroelectric Plant) HY-Line North America, LLC	GA3210461	Lakemont Manufield	Rabun Newton	Mountain District - Cartersville Savannah Northeast District - Athens Octrulgee	NPDES Individual Permit NPDES Industrial Individual State Issued Permit II Land Application System Industrial	Corporation In Effect Corporation In Effect		2022-08-01 2022-08-01		4911 0254	4911 0254	.002		-83.711800	US Hwy 441-21Lakemont , GA 3 NPDES 4432 Hishwav 213Mansfield . G. Land Application System
Blackshear, City of (Blackshear WPCP) Georgia Power Company (Nacoochee Hydroelectric Plant)	GA0220001 GA0008154	Blackshear Lakemont	Pierce Rabun	Coastal District - Brunswick Satilla Mountain District - Cartersville Savannah	Individual State Issued Permit II Land Application System Municipal NPDES Individual Permit NPDES Industrial	Municipality in Effect Corporation in Effect	2021-09-23 2022-03-21 2022-03-21	2021-10-01 2022-04-01	2026-09-30 2027-09-31 2027-09-31 2027-09-31	4952 4911	4952 4911	1.0 0.14	31.306815 34.755296 34.728769 34.750463	-82.215634 -83.521077	Grove Hill Aveillackshear . GA 3 POTW,Land Application System US Hwy 441-23Lalemont , GA 3 NPDES
Georgia Power Company (Tallulah Falls Hydroelectric Plant) Georgia Power Company (Terrora Hydroelectric Plant)	GA0004162 GA0004171	Tallulah Falls Tallulah Falls	Habenham Rabun	Mountain District - Cartenville Savannah Mountain District - Cartenville Savannah	NPDES Individual Permit NPDES Industrial NPDES Individual Permit NPDES Industrial	Corporation in Effect Corporation in Effect		2022-04-01 2022-04-01	2027-09-31 2027-09-31	4911 4911	4911 4911	0.60	34.728769 34.750463	-83.377490 -83.406331	US Hav 441-23Tallulah Falls . G. NPDES US Hav 441-23Tallulah Falls . G. NPDES
Hit has New Month America, LLC Blackshore, Month (Sellicherther WICH) George Preset: Corresponding Control (Sellicherther WICH) George Preset: Correspon (Sellicherther WICH) George Preset: Correspon (Sellicherther Sellicherther Sellicherthe	GA0001189 GA000197 GA0001308 GA0001361 GA0001359	Brusseick Severanh Augesta Brusseick Brusseick Brusseick Brusseick Severanh Richer Brusseich Bru	Gynn Gynn Gynn Gynn Gynn Gynn Gynn Gynn	Mountain Direct - Centervalle Seasonsh Mountain Direct - Memis Cominge Casaral Direct - Memis Confige Casaral Direct - Memis Confige Mountain Direct - Centervalle Seasonsh Mountain Direct - Memis Concess Southwest Direct - Mayer Seasonsh Green Direct - Mayer Seaso	MOST Model and Primot	Amende General Conference on C	2022-03-20 2022-03-21 2017-06-15 2022-06-06 2022-07-22	2021-08-01 2022-08-01 2022-08-01 2022-08-01 2022-08-01 2022-08-01 2022-07-01 2022-07-01 2022-08-01 2028-06-01	2027-03-21 2027-03-21 2022-06-30 2022-06-30 2027-07-21 2022-08-21	7822 4821	0256 4952 4911 4911 4911 4911 4911 9711 4911	1.42 .002 1.0 0.14 0.60 0.31 1.3 0.48	34.712258 34.661467 31.856315 33.320722 33.120985 30.984692 32.85785	-81.150643 -81.150700	602 Televisor 2 Statement C. Cust of general constraints of the Constraint of the Co
United States Department of the Army (Fort Stewart) Georgia Power Company (Lloyd Shoals Hydrol	G40004308 G40004341	Fort Stewart Jackson	Liberty Butts	Coastal District - Brumwick Ogeochee Northeast District - Athens Ocmuleee	NPDES Individual Permit NPDES Industrial NPDES Individual Permit NPDES Industrial	Federal Facility IU.S. Governme in Effect Corporation in Effect	2017-06-15 2022-06-06	2017-07-01 2022-07-01	2022-06-30 2027-06-30	9711 4911	9711 4911		31.856315 33.320722	-81.616560 -83.841919	1550 Veterans PlawFort Stewar NPDCS 180 Dam Road Jackson, GA 302 NPDCS
Georgia Power Company (Sinclair Hydroelectric Plant) U.S. Department of Air Base (Moody Air Force Basel	G40020001	Milledgrulle Moody Air Force Denn	Baldwin Lowndes	Northeast District - Athens Oconee Southwest District - Albany Suwannee	NPDES Individual Permit NPDES Industrial NPDES Industrial Industrial NPDES Industrial	Corporation in Effect Federal Facility (U.S. Governme in Effect	2019-05-13	2022-08-01 2029-06-01	2027-07-31 2022-08-31	4911 9711	9711 4957	0.072 1.72 0.72 0.667 2.0	33.139985 30.984692	-83.203628 -83.210126	US Haw 441Milledenville . GA 2: NPDES Georgia Hishwan 125 Headouar NPDES
Midville, City of (Midville WPCP) West Point, City of (West Point WPCP)	G40020028 G40020052	Midrille West Point	Burke Harris	East Central District - Augusta Ogeechee Wastewaster Regulatory Program Champhoon	NPDES Individual Permit NPDES Municipal NPDES Individual Permit NPDES NPDES Individual Permit NPDES	Municipality in Effect Municipality in Effect	2021-07-20 2020-09-21	2021-08-01 2020-10-01	2026-07-31 2022-11-30	9511 4957	9511 4952	0.167	32.814856 32.857165	-82.230511 -85.177778	Madison Streethildville . GA 301 POTW,NPDES 1 Georgian Terrace/West Point . NPDES
Tybee Island, City of (Tybee Island WPCP) Thomaston, City of (Bell Creek WPCP)	GA0020061	Tybee Island	Chatham	Coastal District - Brunswick Savannah	NPDES Individual Permit NPDES Municipal	Municipality in Effect	2017-02-08		2022-02-28	3561	3561	1.15		-80.852748	923 Bay StreetTybee Island - GA POTW,NPDES
Gainesville, City of (Linwood WPCP)	GA0020079 GA0020168 GA0020214	Gaineralle	Hall	Wastewater Resulatory Proma Chattahoochee	NPDES Individual Permit NPDES Municipal NPDES Individual Permit NPDES Municipal NPDES Individual Permit NPDES Municipal	Municipal or Water District In Effect Municipal or Water District In Effect Municipal or Water District In Effect	2018-02-13 2019-12-19 2018-04-20	2018-03-01 2020-01-01 2018-05-01	2023-02-28 2022-07-31 2023-04-30	4952	4952	;	32.866034 34.329890 33.368862	-83.850076 84.355043	The safety assets to the second control of t
Central, Ung St. (Labot Custer Service) Linguistic, Ung of Base Crass Ward Marchistic, Org. of Base Crass Ward Marchistic, Org. of Mohito Service Morticalis, Cray of Mohito Service Morticalis, Cray of Mohito Crass WAPCT) Handworder, Cray of Economy Mortical Columbia County Warder Usility (Jouenn WAPCT - 0.25 MGCT) Savensin, Cray of Crass in Service WAPCT Mohitomatics, Cray of Crass in Service WAPCT Mohitomatics, Cray of Crass in Service WAPCT Mohitomatics, Cray of Crass in Service Mohitomatics, Crass of Service Mohi	GA0020320	Hampton	Henry	Castal Gibrart - Bourseoid: Sevensesh Wasterwater Bandarion Perans File Wasterwater Bandarion Perans File Wasterwater Bandarion Perans Gundger Wasterwater Bandarion Perans Gundger Wasterwater Bandarion Perans Gundger Mannesses Gunder Perans Gundger Mannesses Gunder Perans Gundger Wasterwater Bandarion Perans Gundger Ext Certard Gunder - August Sevensesh Castal Gibrart - Bandarion Perans File Wasterwater File Wa	NPDES Individual Permit NPDES Municipal	Maunicipal or Water District Maunicipality Maunicipa	2020-07-14 2023-07-14	2030-08-01 2037-11-01 2037-11-01 2037-11-01 2030-05-01 2038-03-01 2038-03-01 2038-03-01 2038-10-01 2038-10-01	2025-07-31 2022-93-31 2022-93-31 2023-04-30 2024-02-39 2024-02-30 2024-04-30 2023-11-30	4952	4952 4952 4952 4952 4952 4952 4952 4952	175	33.376664 33.320751	-94.325412 -93.950076 -94.256642 -94.354852 -93.693030	List format, berind, and proposed to proposed to the control of th
Monticello, City of (White Clak Creek WPCP)	GA0020320 GA0020141 GA0020150 GA0020222 GA0020338	Monticello	Jasper	Northeast District - Athens Oconee	NPOES Individual Permit NPOES Municipal	Municipal or Water District In Effect Municipal or Water District In Effect Municipality In Effect	2020-07-14 2017-09-25 2017-09-25 2020-08-20 2019-02-07	2017-11-01	2022-10-31		4952	1.75 0.17 0.115 5.70 1.3			Andan RoadMonticello, GA 31090TW,NPDES,Pretreatment
Valdosta, City of (Mud Creek WPCP) Hawkinsville, City of (South WPCP)	GA0020328 GA0020338 GA0020389	Valdosta Hawkinsville	Lowndes Pulaski	Wastewater Regulatory Prograi Suwannee Wastewater Regulatory Prograi Octrulgee	NPDES Individual Permit NPDES Municipal NPDES Individual Permit NPDES Municipal	Municipality in Effect Municipal or Water District in Effect	2020-04-20 2029-02-07 2021-07-20	2019-03-01 2019-03-01	2025-04-20 2024-02-29	4952 4952	4952 4952 4952	1.3	30.807315 32.272011	-83.226540 -83.464508	1638 New Stantenville Road, VI. POTW,NPDES Old Harness Race Track, Hawkit POTW,NPDES
Columbia County Water Utility (Harlem WPCP - 0.25 MGD) Savannah, City of (Travis Field WPCP)	GA0020427	Harlem Savannah	Chatham	East Central District - Augusta Savannah Coastal District - Brunswick Savannah	NPDES Individual Permit NPDES Municipal NPDES Individual Permit NPDES Municipal	Municipality in Effect Municipality in Effect	2021-07-20 2019-09-23 2020-11-12	2021-08-01 2019-10-01	2024-04-30 2024-04-30	4952 4952	4952 4952	4.0	33.424855 32.113052	-82.312484 -81.186773	700 North Louisville Streetikaris POTW,NPGES 198 Danzue RoadSavannah . GA NPGES
Montezuma, City of (Spring Creek WRF) Savannah, City of (Wilshire WPCP)	G40020486 G40020443	Montezuma Savannah	Macon Chatham	Wastewater Regulatory Program Flint Coastal District Savannah	NPCSC skripkaal Permit	Municipality in Effect Municipal or Water District in Effect				4952 4952	4952 4952	4.0 1.95 4.5	30.807215 32.272011 33.424855 32.113052 32.250842 31.989810	-84.006181 -81.148398	911 Travelers Rest RdWontecur POTW,NPDES 11015 Lanno Drive, Savannah, G POTW,NPDES
Walker County Water & Sewer Authority (Walker County WSA WPCP) Jekyll Island State Park Authority (Jekyll Island WPCP)	GA0020478 GA0020508	Chickamauga Jekyli Island	Walker Glynn	Mountain District - Cartenville Tennessee Coastal District - Brunswick Satilia	NPDES Individual Permit NPDES Municipal NPDES Individual Permit NPDES Municipal	Municipality in Effect State Government in Effect	2016-08-15 2021-11-17 2018-01-20	2016-09-01 2021-12-01	2021-08-31 2026-11-30	4952 4952	4952 4952	3.5 1.0	34.876649 31.044071	-85.277015 -81.421199	444 Kineton StreetChickemauer POTW,NPDES 2 Harbor Rdiekyll Island , GA 31 POTW,NPDES
Columbus Water Works (South WRF) Clayton County Water Authority (Northeast WRF)	GA0020516 GA0020575	Columbus Rex	Muscogee Henry	Wastewater Regulatory Progras Chattahoochee Mountain District - Atlanta Upper Ocrasigee	NPOCS Individual Permit NPOCS Municipal NPOCS	Municipal or Water District in Effect Municipal or Water District in Effect		2016-09-01 2021-12-01 2018-03-01 2016-09-01	2021-08-31 2026-11-30 2023-02-28 2021-08-31	4952 4952	4952 4952	42 6.0 0.10	34.876649 31.064071 32.410709 33.573081	-84.977163 -84.257665	3001 S.Lumpkin Rd. Columbus. I POTW,NPDES 6900 Old Macon Hwy. Res. Gea POTW,NPDES
Bartow County Water Department (Two Run Creek WPCP) Walnut Branch Farm	GA0020702 GAG920070	Cartersville Davisboro	Bartow Washington	Mountain District - Cartenville Coosa East Central District - Augusta Ogeechee	NPDES Individual Permit NPDES Municipal General Permit Covered Facility General LAS AFO (300 to 1000) industrial	Municipal or Water District in Effect Animal Feeding Operation in Effect	2020-11-17 2019-02-11	2020-12-01 2029-06-01	2022-08-31 2024-03-31	4952 0241	4952 0241	0.10	34.278966 32.955600	-84.826044 -82.592230	119 Brown Loop NW. Carterovi POTW,NPDES 1246 Francis Rd. Davisboro. Gev Animal Feeding Operations (NPDES),General LAS APO (300 to 1000 AU)
Reynalds, City of (Reynalds WPCP) Satinafield, City of (Satinafield WPCP)	GA0020702 GAG020070 GA0020729 GA0020770 GA0020826	Reynalds Rincon	Taylor Efforham	West Central District - Macon Flint Coastal District - Brumwick Savannah	NPDES Individual Permit NPDES Municipal NPDES Individual Permit NPDES Municipal	Municipality in Effect Municipal or Water District in Effect	2020-11-17 2019-02-11 2017-02-27 2017-07-20 2021-11-18	2020-12-01 2029-04-01 2017-03-01 2017-08-01 2021-12-01	2022-02-28 2022-07-31	9199 4952	4952 4952 4952 4952 4952 0341 9199 4952 4952	0.4	32.565684 32.345515	-84.091340 -81.252897	16 Morris Srievnolds, GA 2107 POTW,NPDES 313 Industrial Blad. Rincon, Geo. POTW,NPDES
Season, Cay of Mallow WICT) What County Winds & Ease Marked (Mallor County Wide WICT) What County Winds & Ease Marked (Mallor (Mallor)) Clarine Name Winds (Mallor) Season & Marked (Mallor) Season & Marked (Mallor) Season & Marked (Mallor) Season & Mallor (Mallor) Season & Mallor) Season & Mallor (Mallor) Season & Mallor) Season & Mallor Season & Ma	G40020834	Themseum Generalise Ge	Specific Spe	Bulletines regulatory regies, a rimanoli dell'accidente dell'accidente dell'accidente dell'accidente formation dell'accidente dell'accidente Marianti District. Parametri Gestilla Marianti District. Parametri Gestilla Marianti District. Parametri Gestilla Santa Central District. Augusta Gestilla Constitution dell'accidente Was Central District. Marianti Gestilla Constitution. District. Was Central District. Augusta Was Central District. Augusta Santa Central District. August Santa C	NOSCS Individual Permit NOSCS Municipal Municipal Control Profession Convert Selection General Led APO 1200 to 3000 individual NOSCS Individual Permit NOSCS Individual Permit NOSCS Individual Permit NOSCS Municipal NOSCS Individual Permit NOSCS Municipal	Manacipathy Association (Manacipathy Association) Association As	2018-11-16	2021-12-01 2018-12-01	2022-08-31 2024-03-31 2022-02-28 2022-07-31 2026-11-30 2023-11-30	662 662	4952	0.4 0.5 0.60 0.46 0.20 0.1	24.79966 22.955600 22.565604 22.365515 22.36502 22.36602 22.3771239 23.560435	12 JOHN 1	ISSE Same Does Georgea Conference Company Conference Co
Sandis, City of (Sandis WPCP) Crawfordylle, City of (Crawfordylle WPCP)	GA0020893 GA0020915	Sandis Crawfordville	Burke Taliaferro	East Central District - Augusta Savannah Northeast District - Athens Ozenchee	NPDES Individual Permit NPDES Municipal NPDES Individual Permit NPDES Municipal	Municipal or Water District In Effect Municipality In Effect	2019-02-12 2020-07-17	2019-12-01 2019-03-01 2020-08-01	2024-02-29 2025-07-31	4952 4952	4952 4952	0.20	32.971339 33.540435	-81.751436 -82.898530	600 Vestal Rd. Sardis. Georgia. : POTW,NPDES 603 Jeroslam StreetCrawfoodvill NPDES
	G40020923	Clayton	Rabun	Mountain District - Cartenville Savannah Southwest District - Albany Clief	NPDES Individual Permit NPDES Municipal NPDES Individual Permit NPDES Municipal	Municipal or Water District In Effect	2019-02-27 2019-01-17	2019-03-01	2024-02-29	4952 4957	4952	1.0		-83.408523 -84.385845	
Plains, City of (Plains WPCP) The Landing at East Lake (The Landing at East Lake WPCP) Cliet Gliver Farms	GAG279094 GAG279094	Sparts Dodge Ste	Hancock Tetteril	Mouratia District - Centerville Seasonah Socialward District - Abarry 17 Erie Casas Glorict - Borry 18 Casas Glorict - Borry 18 Varianta - Casas Glorict - Borry 18 Varianta - Casas Glorict - Borry 18 Varianta - Casas Glorict - Centerville - Talaposon Varianta - Casas Casas - Casas Glorict - Centerville - Talaposon Varianta - Casas -	NPDES Individual Permit NPDES Municipal General Permit Covered Facility General Subsurface Municipal General Permit Covered Facility General LAS AFO (300 to 3000) Industrial	Municipal or Water District In Effect Privately Owned Facility In Effect Animal Feeding Operation In Effect	2020-01-15 2019-02-11	2019-02-01 2020-02-01 2029-08-01	2024-00-31 2025-01-31 2024-03-31	6513 6301	4952 6513	0.12 0.150	32.017072 33.203611 32.060600	-83.258333 83.100000	SCA Table Law Colonia Con POT PASSED Amounted State Colonia Con Pot Passed Colonia Col
Cite Clowe Terms (Virginia Control WCT) Wayerous, City of (Moncous WCT) Talagoous, City of (Talagoous WCT) Talagoous, City of (Talagoous WCC) Iserms, City of (Talagoous WCC) Lorgols, City of Samples WCC) Lorgols, City of Samples WCC) Earrestille, City of Samples WCC) Earrestille, City of James A Lorg WWT) Eowers, City of Elevents WCC) Wales Commission Materials, Cit. Childrelline Quarry Wales Commission Materials, Cit. Childrelline Quarry	GA0020966	Waycross	Ware	Coastal District - Brunswick Satilla	General Princis Convent Earlin, General Lei, 40 (100 to 100) - Indignated NYSCS should be Princis NYSCS should be Princis NYSCS should be Princis NYSCS Municipal NYSCS should be Princis NYSCS NYSCS should be NYSCS NYSCS should be NYSCS should be NYSCS NYSCS should be NYSCS should	Anthra - Georgia postation in Infect Manicipality in Infect Manicipality base Extended Manicipality of Waster Extended Manicipality of Waster Extended Manicipality of Waster Extended Manicipality of Waster Extended Manicipality in Effect Manicipality in Effect Manicipality Manicipali	2021-06-23	2021-07-01 2021-07-01 2021-08-01 2021-08-01 2028-01-01 2028-07-01 2021-08-01 2021-08-01	2026-06-20 2026-02-29 2026-06-20 2026-06-20 2026-06-20 2025-06-20 2023-02-28	0115	0291 0115 4952 4952 4952	6.7 2.5	31.221596 33.453222 33.74692 23.74692 32.74765 32.025973 33.041321 34.199602 34.373100	-82.323727 83.500005	2000 Lakeview D.Waucross. GJ POTW, NEGO.
Tallapoosa, City of (Tallapoosa WPCP)	GA0020966 GA0020974 GA0020982	Waycross Thereison Talapooss Semens	Harakon	Mountain District - Cartersville Tallapoosa	NPDES Individual Permit NPDES Municipal	Manicipality in Office Manicipal or Water District Manicipal or Water District Manicipal or Water District Manicipal or Water District Manicipal or Water District Manicipality in Office Manicipality in Office Carporation in Office Manicipality in Office Manicipality	2021-06-23 2021-06-18 2021-07-20 2029-10-21 2020-06-35	2021-08-01	2026-06-30	4952	4952		33.774982	-85.294237	4579 Georgia Hielway 200Talia POTW,NPDES
Lumpkin, City of (Lumpkin WPCP)	G40021000 G40021002 G40021001	Lumpkin	Stewart	Wastewater Regulatory Progra Chattahoochee	NPDES Individual Permit NPDES Municipal NPDES Individual Permit NPDES Municipal	Municipal or Water District in Effect	2020-06-25 2028-02-13	2020-07-01	2025-06-30	4952	4952 4952	0.2 0.425 2.4 0.09 0.001 0.215 0.16 12.0 2.5 3.0	32.025873	-85.120900 -84.815960	Old Chestnut Road, Lumpkin, G. POTW,NPDES
Bowman, City of (Bowman WPCP)	GA0021067 GAG00071	Rowman	Elbert	Northeast District - Athens Savannah	NPGES Individual Permit NPGES Municipal NPGES Individual Permit NPGES Municipal NPGES Individual Permit NPGES Municipal General Permit Covered Facility, Mining and Processing Facilities Industrial	Municipality in Effect	2021-10-21 2021-07-21	2021-11-01	2026-10-31 2026-07-31	0831	0831 1422	0.09	34.199632	-83.025054	Rowers StreetBowman - GA 301 NPOES
Vulcan Construction Materials, LLC - Adainsville Quarry Wadley, City of (Wadley WPCP)	G40021024	Adairyville Wadley	Bartow Jefferson	Mountain District - Cartenville Coosa East Central District - Augusta Ogeechee	General Permit Covered Facility Mining and Processing Facilities Industrial NPDES Individual Permit NPDES Municipal	Corporation In Effect Municipality In Effect		2021-08-01 2021-03-01		9422 4952	4952	0.001		-84.993200 -82.398717	292 E Mitchell RdAdairsville , Gr Mining and Processing Facilities Hev No. 1 Bt-PassWadler . GA POTW,NPDES
Wilder, Carl of Bioder (WCC) Hand County from Anthonic (Seed County Biotes Authority (WCC)) General, Carl of Seed Seed (Seed County Biotes Authority (WCC)) General, Carl of Seed Seed Seed (Seed Seed Seed Seed See	GA0021148 GA0021156	Franklin Gainesulle	Heard Hall	Em Ceresi District - August De Gyerchee Mouratio Biolicit - Albest E. Embinocholee Wassensier Regulation / Preug Chemboolshee Wassensier Regulation / Preug Chemboolshee Wassensier Residation / Preug Complieg Wassensier Residation / Ceresivalie Complied Mouratio District - Ceresivalie Complied Wassensier Residation / Preug Commonth Wassensier Residation / Preug Commonth Mouration District, - Ceresivalie Complied Mouration District, - Ceresivalie Complied Mouration District, - Ceresivalie Complied Complied Complied Complied Wassensier Residation / Preug Commonth Mouration District, - Ceresivalie Complied Compl	NFOSS Individual Permit NFOSS	Municipal or Water District In Effect	2018-10-10 2019-11-07 2017-06-15	2018-13-01 2018-13-01 2017-07-01 2018-09-01 2018-09-01 2018-09-01 2018-08-01 2018-08-01 2018-08-01 2018-08-01 2018-08-01	2023-10-31 2022-11-30 2022-06-30 2021-08-31	4952 4952	4952 4952 9511	0.16 12.0	23.260704 24.505922 21.754145 22.450420 23.551561 24.57658 23.274340 22.171262 22.754671 23.278677 24.278687	-85.104861 -83.867517	488 S Never Rd. Franklin. George POTW/NIPOES 2641 Cld Flowwey Banchin Rd. G. POTW/NIPOES 267 Scale Microel SeadChawan POTW/NIPOES 100 Frank Sattleffeld Rd. Penrv. POTW/NIPOES Pretreatment
Dawson, City of (Dawson WPCP) Perry, City of (Frank Satterfield Road WWTF)	GA0021326 GA0021334	Dawson Perry	Terrell Houston	Southwest District - Albany Flint Wastewater Resulatory Proera Octrulgee	NPDES Individual Permit NPDES Municipal NPDES Individual Permit NPDES Municipal	Municipality in Effect		2017-07-01 2016-09-01	2022-06-30 2021-08-31			2.5 3.0	31.754145 32.439420	-84.444957 -83.716194	827 South Herod RoadDawson POTW,NPDES 100 Frank Satterfield Rd. Perry. POTW,NPDES,Pretreatment
Greenboro, City of (South WPCP) Ellips WPCP	GA0021351 GA0021369 GAG300098 GA0021377 GA0021385	Greensboro Ellipy	Greene Gilmer	Wastewater Resulatory Progras Oconee Mountain District - Cartersville Coosa	NOTICE Leditional Private NOTICE Multicipal Notice	Municipal or Waste Datarie in Fifteet Municipal or Waste Datarie Municipality Municipality Privately Queend Facility Municipality Munic	2025-01-21 2026-09-27 2021-08-01 2017-05-25 2029-06-21	2020-02-01 2016-10-01	2023-01-21 2021-09-30 2026-07-31 2022-06-30 2024-06-30 2026-08-31	4952 4952	4952 4952 3273 4952 4952	0.998 2.5	33.551951 34.676658	-83.198021 -84.491125	2005-Shan Si. Germanian, of PONYANDES 2005-Shan Si. Germanian, of PONYANDES 2005-Shan Si. Germanian, of PONYANDES Shan Si. Germanian, of PONYANDES Shan Si. Germanian, of PONYANDES 2015-Shan Si. Germanian, of PONYANDES
Argos Ready Mix LLC (Marietta) Gletwood, City of (Gletwood WPCP)	GAG300098 GA0021377	Marietta Gierwood	Cobb Wheeler	Mountain District - Cartenville Chattahoochee East Central District - Aususta Oconee	General Permit Covered Facility Minine and Processine Facilities Industrial NPDES Individual Permit NPDES Municipal	Privately Owned Facility in Effect Municipality in Effect	2021-08-01 2017-05-25	2021-08-01 2017-07-01	2026-07-31 2022-06-30	3273 4952	3273 4952		33.974340 32.171202	-84.555541 -82.667250	101 Marr Ave NWMarletta , GA 30060g and Processing Facilities Second Street, Hishway19 Sout POTW NPDES
Sylvania, City of (Sylvania WPCP) Newman Utilities (Mineral Sorines WPCP - NPDES)	GA0021423	Sylvania Newpan	Screwen Coweta	Coastal District - Brumswick Savannah Wastewater Regulatory Progras Chattahoochee	NYCEC individual Permit NYCES Municipal NYCES	Municipal or Water District In Effect Municipality In Effect	2021-08-25	2019-07-01 2021-09-01	2024-06-30 2026-08-31	4952 4952	4952	0.11 1.51 .75	32.764671 33.378371	-81.613985 -84.855121	624 Friendshio Rd. Sukunia. Ger POTW,NPDES SS Dernins Cirilinaman. GA 2021 POTW,NPDES
Royston, City of (Royston WPCP) Cornella, City of (Cornella WPCP)	GA0021491 GA0021504	Royston Comelia	Franklin Habenham	Wastewater Resulatory Proma: Sasannah Mountain District - Cartenyille: Chattahoochee	NPGES Individual Permit NPGES Municipal	Municipal or Water District In Effect Municipality In Effect	2020-09-21 2022-04-22	2020-10-01 2022-05-01	2022-09-30 2027-04-30	4952 4952	4952 4952	0.5	34.278867 34.522076	-83.116936 -83.556006	210 Spring Street ExtensionRow POTW,NPDES S14 Nicolan DriveComella . GA POTW,NPDES
Buchanan, City of (Buchanan WPCP) Brownick-Gunn County (MSC Saint Simons Island WBCP)	GA0021512	Buchanan Saint Simons Inland	Haralson	Mountain District - Cartersville Tallapoosa Coastal District - Boursaids Satilla		Municipality in Effect Municipal or Water District in Effect	2020-01-15 2022-01-20	2020-02-01	2025-00-21 2027-00-21	4952 4957	4952	0.400 4.0 14		-85.179842 -81.385366	1 Treatment Plant RoadBuchan POTW,NPDES 601 Palmattes St. Saint Simons 1 00TM NBDES
Enumoutic-Siyen County (MSC (Saint Simons Island WPCP) Athers-Clarke County (North Occase WRS) Atlanta Sand & Supply Company (Roberts Sand Mine)	GA0021521 GA0021725 GAG100028	Athens Enhants	Clarke Crawfood	Wastewater Regulatory Progras Occoree Waste Control District - Marcon - Elize	N PDES Individual Permit NPCES Municipal NPDES Individual Permit NPCES Municipal General Permit Covered Facility General Sand and Gravel industrial	Municipal or Water District In Effect Municipal or Water District In Effect Privately Owned Facility In Effect	2019-02-27 2020-07-14	2023-02-01 2029-03-01 2020-09-01	2023-11-30	6522 6522 2273 4522 4552 4552 4552 4552 4552 4552 4552 4552 4552 4562	4952 4952 1447	14	31.186831 33.937678 32.636300	-83.359541 -83.997700	150 North Ocone Access Rosc POTW 260 E Sand Dt Brilloharts GB 1 General Sand and Graud
Richland, City of (Richland WPCP) Comer, City of (Comer WPCP)	GA0021539 GA0021598	Richland Comer	Stewart Madison	Southwest District - Albany First Northwest District - Albany Sousansh	NPGCS individual Permit NPGCS Municipal NPGCS individual Permit NPGCS Municipal NPGCS Nunicipal NPGCS individual Permit NPGCS Municipal NPGCS individual Permit NPGCS Municipal NPGCS Municipal NPGCS individual Permit NPGCS Municipal NPGCS MUNICIPA	Municipal or Water District In Effect County Government In Effect County Government In Effect	2019-04-11	2019-05-01 2015-09-01 2015-08-01 2010-08-01 2019-07-01 2021-08-01	2024-04-30 2020-08-21	4952 4957	4952 4957	0.3	32.081491 34.052496	-84.650298 -83.119214	24 Milliam Avenue, Richland, G. POTW, NPDES, Pretreatment Markon Avenue Corner, GA 20, POTM NRDES
Rockdale County Water Resources (Almand Branch WPCP) Donnun, City of (Donnun WPCP) Atheno-Clarke County (Middle Oconee WPCP)	GA0021610 GA0021717 GA0021733	Conyers	Rockdale	Wastewater Resulatory Proerai Upper Consigne	NPDES Individual Permit NPDES Municipal	County Government in Effect	2019-04-11 2015-08-28 2016-07-15 2039-05-20 2019-06-17	2016-08-01	2021-07-31	4952	4952	0.3 0.09 1.25 0.15	33.627701	-84.032843 83.031041	280 Morris Dr SEConwers GA 33 POTW,NPDES
Athens-Clarke County (Middle Oconee WPCP) Gitson City of (Ghann WDCP)	GA0021723 GA0021849	Athens Ghenn	Clarke	Wastewater Regulatory Prograi Oconee	NPDES Individual Permit NPDES Municipal NPDES (Municipal NPDES Marriera)	Municipal or Water District In Effect	2019-06-17 2021-07-20	2029-07-01	2024-06-30	4952 4957	4952 4952	10 0.90	33.909315 33.737614	-83.390299 -87.586565	400 Will Hunter Rd, Athens, Ge: NPDES North Line Selbann, Ga 2001 C00TM NRDES
Gibeon, City of (Gibeon WPCP) Thomaston, City of Toccoa, City of (Toccoa Creek WPCP)	GAGI220057 GAGI221806	Thomaston Tocco*	Upson	Mourania District - Controville Tralipposes Casard District - Assessance Socialis Week Central District - Monoso Sint Socialismos Control District - Monoso Sint Socialismos District - Assess Sint Socialismos District - Assess Sint Socialismos District - Assess Sint Noticement Sendantion Prisera Ligare Corrulage Waterwater Regulatory Prings - Corone East Central District - Assessance Sint Waterwater Regulatory Prings - Corone Waterwater Regulatory		Municipal or Water Davisor. Castry Genomment Guildy Genomment Municipality Municipality Municipal or Water Datiset Municipality Municipal or Water Datiset Municipality Munic	2021-07-20 2021-07-20 2020-10-26	2021-08-01 2020-11-01	2024-04-30 2020-08-31 2021-07-31 2025-05-31 2024-06-30 2026-07-31 2026-07-31 2026-07-31	4959 4957	4959 4952 4952		22.081491 34.052496 23.427701 31.311603 23.909315 23.297614 22.886258 24.595049	-84.324685 -82.334680	1. Transmer Faret Sandarban (1971) (2015) 1. Transmer Faret Sandarban (1971) (2015) 1. Transmer Faret Sandarban (1971) 1.
Toccoa, City of (Eastanoline Creek WPCP)	G40021814	Toccos	Stephens	Wastewater Resulatory Proerai Savannah	NPDES Individual Permit NPDES Municipal	Municipality in Effect	2022-04-22			4952	4952	2.0		-83.299896 83.009678	6233 Rose LameToccos - GA 301 POTW,NPDES
Jackson, City of (fellow Water Creek WPCP) Wrens, City of (Wrens WPCP) Marginel Properties 11 C Manufack WPCP)	G40021831 G40021857 G40021873	Wrens Iranell	Jeffenon Hancon	East Central District - Augusta Savannah Northwart District - Alberta	NPDCS Individual Permit NPDCS Municipal NPDCS Individual Permit NPDCS Municipal NPDCS NPDC	Municipal or Water District in Effect	2017-05-03 2020-11-19 2021-09-23	2020-12-01	2022-05-31 2024-03-29 2026-09-30 2026-11-30	4952 652*	4952 4952 6531 6552	1.0	23.206850 23.206850	-0.000/1 -02.395003 -03.010000	235 Charlie Sheocard Roadiack POTW,NPDCS 415-W Walker St, Wrens, Georg POTW,NPDCS Hamburg State Dark Roadiacal NNDCS
Nieth District Opportunity, Inc (Nieth District WPCP)	GA0021873 GA0022225	MINERAL BLUFF	Fannin Date	Mountain District - Cartenville Tennessee	NPDES Individual Permit NPDES Municipal	Privately Owned Facility in Effect Privately Owned Facility in Effect	2029-11-20	2019-12-01	2024-11-30	6552	6552 6755	0.01	34.916924	-84.274069	Hamburs State Park Roadiewel NPDES 8731 LAKEWIDDO HIGHWAYMEN NPDES
Georgia Raptist Children's Home and Family Ministries, Inc. (Meansville Campus WP	CP) GA0022314	Meansille	Pike	West Central District - Macon Flint	NPDES Individual Permit NPDES Municipal	Privately Owned Facility in Effect	2017-11-15 2019-06-17	2019-07-01	2024-06-30	8361	8361	0.006	33.029412	-84.329302	218 Gales Kold, Inchicol GA, S. NPULS 2021 US Haw 19. Meanwille, Gr. NPDES
Allohoo, C. Leg of Petros Walter, Cente WAYS Marphild Programme, L. Callagheid World (2007) North Disnot Cappaneally, Inc. (2004) Anni Morco (2007) North Disnot Cappaneally, Inc. (2004) Anni Morco (2007) North Cappaneally, Inc. (2004) Anni Morco (2007) North Cappaneally, Inc. (2007) Anni Morco (2007) North Cappaneally, Inc. (2007) North Cappaneally, Inc. (2007) Allotare Landeally (Morco Mexico) (2007) And (2007) Anni Landeally (2007) Anni Lande	GA0022284 CPJ GA0022314 GA0022462 GA0022471 GA0022527	Social Serona Manda Alberta Abenta Menta Manda Abenta Manda Abenta Comer Compres Compres Gallerian Com	Gijne Clarke Coundroff Stewart Monfelou	Wisinewater Readstory Forum Sasamuh Nachhead Clarici. Adman Gording Nachhead Clarici. Adman Nachhead Clarici. Carthrolle Nachhead Clarici. Carthroll	MCCC Mulcipal MCCC	Protection of control	2017-11-15 2019-06-17 2017-02-24 2019-07-23 2018-01-23	2017-06-01 2027-06-01 2026-12-01 2021-10-01 2021-12-01 2027-12-01 2027-06-01 2028-08-01 2028-08-01 2028-02-01	2022-11-30 2024-06-30 2022-03-31 2024-07-31 2023-01-31	4902 4902 4902 4902 4902 4902 4902 6531 6531 6531 6902 7907 7011 7033	6515 8361 4852 7997 7011	0.41 2.0 0.75 1.0 0.06 0.01 0.03 0.006 0.24 0.0007 0.50 0.02 0.02	23.309572 23.309589 23.348581 24.916924 23.750366 23.252412 24.234521 24.234521 24.234521 24.27188 23.22952 21.22952 21.22952 21.22952	-8.1 195506 -8.0 205041 -8.0 205041 -8.0 205041 -8.0 205041 -8.0 205041 -8.0 205041 -8.0 205041 -8.1 205056 -8.1 205056 -9.1 2	PST Later before inschwerden berötet 2011 Life von 2014 bereite besche der den eine besche der der der der den eine besche der der den eine der der den der der der den der der den der der den der de
Callaway Gardens Resort, Inc. WPCP Allatoona Landing Marina Resort (Allatoona Campground WPCP)	GA0022527 GA0022616 GA0022632	Pine Mountain Cartersville	Rartow	West Central District - Macon Chattahoochee Mountain District - Cartenville Coosa	NPDES Individual Permit NPDES Municipal NPDES Individual Permit NPDES Municipal	Privately Owned Facility in Effect Privately Owned Facility in Effect	2019-12-17	2018-02-01 2020-01-01	2023-00-31 2024-12-31 2023-08-31	7011	7011 7033	0.90	32.835963 34.107188	-84.953694 -84.710738	GA Hathway 27. Pine Mountain. NPDES 24 Allatoons Landing Rd SE. Car. NPDES
Americas Best Value Inn WPCP Shady Acres GA 2016, LLC (Shady Acres Mobile Home Community WPCP) AKSHANA LLC (Shell Food Mat: WPCP)	GA0022489	Newman Brunswick	Glynn Glynn	Mountain District - Atlanta Chattahoochee Coastal District - Brunswick Satilla	N PDES Individual Permit NPDES Municipal N PDES Individual Permit NPDES Municipal	Private Institutional Developme in Effect Corporation in Effect	2018-07-31 2021-09-21	2018-09-01 2021-10-01	2026-09-30	7011 4952	7011 4952	0.039	33.328252 31.249278	-84.778005 -81.559555	1344 South Hathway 29, Newma NPDES 54 Hotts Roadilhunswick, GA 21 NPDES
AAGHANA, LLC (Shell Food Mart WPCP) Rockdale County Water Resources (Honey Creek WPCP)	G40022594 G40022659	Conyers	Rockdale	West Central District - Macon Ocmulgee Wastewater Regulatory Proma: Upper Ocmulgee	NPDES Individual Permit NPDES Municipal NPDES Individual Permit NPDES Municipal NPDES Individual Permit NPDES Municipal	Privately Owned Facility in Effect Municipal or Water District in Effect Privately Owned Facility in Effect	2021-11-18 2017-10-25	2021-12-01 2017-12-01	2022-12-31 2022-11-30	5541 4952 4952	5541 4952 4952	0.3	32.331939 33.580622 31.460203	-83.768194 -84.047915	5-75 AND GEORGIA HIGHWAY 2 NIPIES 4100 Trouse Smith Road. Conv. POTW, NIPIES Broach Avenue, Alban, Convil POTW, NIPIES
Rockdale County Water Resources (Honey Creek WPCP) Water Service Company of Georgia, Inc. (Holland's Folly Subdivision WPCP) Georgia Department of Corrections (Ragers State Prison WPCP)	GA0022675 GA0022900	Albany Reidwille	Rockdale Dougherty Tattrail	Wisstewater Resulatory Proera: Upper Comulgee Southwest District - Albany Flint Coastal District - Brunswick Albamaha	NPDES Individual Permit NPDES Municipal NPDES Individual Permit NPDES Municipal		2019-03-20 2022-08-22	2019-04-01 2022-09-01	2024-03-31 2027-08-31	4952 9223	4952 9223	0.3 0.045 0.85		-84.047915 -84.124391 -82.156504	1978 GA Hishway 147Reidsville NPDES
Jeffenson, City of (Central City WPCP) Madison, City of (Southaide WPCP) Statesborn, City of (Southaide WPCP) Buf ord, City of (Southaide WPCP) Buf ord, City of (Southaide WPCP) Buf ord, City of (Westalde WPCP)	G40023132 G40023141	Jefferson Madison Statesboro Buford Buford	Jackson Morgan Bulloch Gwinnett Gwinnett	Galazi Listorici - Haritavico C. Astamina Waterwaria Realaziono Yemon Gorone Northwast District - Athenia Cozone Costast District - Ratemia Cozone Castast District - Ratemia Cozone Waterwaria Realaziono Yemon Christinocohee Waterwaria Regulaziono Yemon Christinocohee Mourtain District - Ratesta Eliet Northwast District - Ratest Waterwaria Regulaziono Yemon Tallippocus Waterwaria Regulaziono Yemon Tallippocus	MISSES selected from MISSES (MARCH MARCH M	Manicipal or Water District Monicipal or Water District In Offect Privately Owned Facility STFect	2020-08-20 2019-02-11 2019-05-23 2019-08-21 2019-06-12	2020-05-01 2029-03-01 2029-06-01 2029-09-01 2029-07-01	2025-04-20 2022-09-30 2024-05-21 2024-08-21 2024-06-20 2024-04-20	4952 4952	4952 4952	1.0 0.66	34.107717 32.586798 32.412832 34.079398 34.124676 32.517030	-0.559151 -0.349317 -0.1761953 -0.05536 -0.027134 -0.452925	775 Prachine M. Leiferan. C. & OTIW_MODES_Petreatment 1611 Four Lake Orbidolon. C. & OTIW 201 Revenued M.E. Statesboon. & OTIW 201 Revenued M.E. Statesboon. POTIW LIDI Chathers R.E. Balons. Gen. & OTIW_MODES_Petreatment LIBI Scatch Richard Creek Box 970TW_MODES_Petreatment
Statesboro, City of (Statesboro WPCP) Buford, City of (Southside WPCP)	GA0023108 GA0023167	Statesboro Buford	Bulloch Gwinnett	Coastal District - Brumwick Ogeechee Wastewater Resulatory Proess Chattahoochee	NPDES Individual Permit NPDES Municipal NPDES Individual Permit NPDES Municipal	Municipal or Water District in Effect Municipal or Water District in Effect	2019-05-23 2019-08-21	2019-06-01 2019-09-01	2024-05-31 2024-08-31	4952 4952 4953	4952 4952	10 2.0 0.25	32.412832 34.079398	-81.761853 -84.015536	302 Brianwood Rd. Statesboro. POTW 1201 Chatham Rd. Bufood. Geo: POTW,NPDES,Pretreatment
Buford, City of (Westside WPCP) YES Companies EXP2, LLC (Four Seasons Mobile Home Community WPCP)	G40023175 G40023388	Buford Fayetteville	Gwinnett Fayette	Wastewater Regulatory Progra: Chattahoochee Mountain District - Atlanta Flint	NPDES Individual Permit NPDES Municipal NPDES Individual Permit NPDES Municipal	Municipal or Water District In Effect Privately Owned Facility in Effect	2019-06-12 2020-05-18	2020-06-01	2024-06-30 2024-04-30		4952 4952		34.124676 33.517030	-84.027124 -84.532825	100 Apollo DriveFavetteville , GANIDES
Shady Grove Mobile Home Park WPCP Bowdon, City of (Bowdon WPCP)	GA0023469 GA0023493	FLOWERY BRANCH Bowdon	Hall Carroll	Northeast District - Athens Chattahoochee Wastewater Regulatory Progra Tallapoosa	NPDES Individual Permit NPDES Municipal	Private Institutional Developme in Effect	2018-05-14 2020-12-14	2018-06-01 2021-01-01	2023-05-31 2025-12-31	6515 4952	6515 4952	0.0029	34.219234 33.532089	-83.868882 -85.282145	2542 WALLIS ROAD HALL COUP INFOES 1092 Brickyard Rd, Bowdon, Ge POTW,NPDES,Pretreatment
Winder City of Markeys Creek WDCD	G40023191 G40023337	Winder Stockbridge	Barrow Henry	Was bewater Highward y Forgia: I malapoola Northward Clastict - Afferen Conne Wastewater Renutation Proems Upper Comulgee Mountain District - Canterville Coola West Central Clastict - Macon - First Northward Clastict - Afferen Comulgee		Municipality in Effect Municipal or Water District in Effect	2022-03-21 2017-12-14	2022-04-01	2027-09-21 2022-12-31	4952 4952	4952 4952	1.5 1.5	23.960636	-83,720924	2024 Biologyan Ast, Booksock Lie Polity, MPORS, Symmerationer all Monrows servicioner. On a 3 Polity, MPORS 2005 Baselanto Efficience (SPCHIN, MPORS 2015 Baselanto Efficience (SPCHIN, MPORS 2014 Mar Frenzense C, Controval (SPCHIN, MPORS 2014 Mar Frenzense C, PORTIN, MPORS 2014 MAR FRE
Socialnidge, City of (Stephen D. Peurlfoy WPCP) Shi Panshva 1124, LLC (Crown Inn WPCP) Buena Vista, City of (Buena Vista WPCP)	GA0023337 GA0023540 GA0023710	Cartersille Buera Vista	Bartow Marion	Mountain District - Carteroville Coosa West Central District - Macon Flint	NPDES Individual Permit NPDES Municipal NPDES	Privately Owned Facility in Effect Municipal or Water District in Effect	2020-09-23 2029-11-15	2018-01-01 2020-10-01 2019-12-01	2022-12-31 2025-09-30 2024-11-30	7011 4952	4952 7011 4952	1.5 0.006 0.4 0.7	23.551630 34.190844 32.226748 33.271557 33.460846 32.551573 34.506602 33.007264 34.022182 30.873850 34.446636 34.417682	-84.20662 -84.80059 -84.516985 -81.96001 -81.10160 -81.75618 -84.86652 -82.70160 -81.979425 -84.80052 -84.80062 -84.80062 -84.80062 -84.80062 -84.80062 -84.80062 -84.80062	1214 N Ternessee St, Carteruil NPOES Burkhalter Ave, Buera Vista. Ge POTW,NPOES,Pretreatment
Jackson, City of (Southside WPCP) McDonough, City of (Mainst Creek WPCP)	G40023931	Jackson McDonnish	Butts	Northeast District - Athens Ocmulgee Wastewater Regulatory Program Linner Ocmulgee	NPDES Individual Permit NPDES Municipal NPDES Individual Permit NPDES Municipal NPDES NP	Municipality In Effect Municipality In Effect Municipal or Water District In Effect		2019-12-01 2017-06-01 2017-11-01	2022-05-31	4952 4957	4952 4952	0.7	33.271557 33.460686	-83.946201 -86.130140	800 Hickory Rider Rollackson C POTW,NPDES Turner Church Road, McDonou POTW,NPDES
Dudley, City of (Dudley WPCP) Grandley Transitional Properties 11 C Nightland Mehila New 1985	GA0023949 GA0023957 GA0024015	Dudley	Laurens	East Central District - Augusta Oconee Northeast District - Athers Ocone	NPDES Individual Permit NPDES Municipal NPDES Individual Permit NPDES Municipal NPDES NPDE	Municipal or Water District In Effect	2017-07-13	2017-08-01	2022-07-31	4952 6515	4952 6515	0.115	32.551573 34.369692	-83.056503 -83.775618	1108 Main St. Dudley, Georgia. POTW,NPDES 2325 Arbury ManGaleyardia. G. N2055
Jackson, City of Grantine WKP) McDrowegh, Livy of Molania Carles WKP) Daller, City of Molania Carles WKP) Daller, City of Molania Carles WKP) Colonial Information Physics, M. L. Cylighted Molan Islams Village WKP) Colonial Teachers Physics, M. L. Cylighted Molan Islams Village WKP) Colonial Carles Carles WKP, Colonial Carles Carles WKP, Thermore, City of Epidamic Carles WKP, Carles WKP, Cylif (Epidamic Carles WKP) Carles WKP, Cylif (Epidamic Carles WKP) Michael Modernia, McColonial WKP, Michael Modernia, McColonial Michael Modernia, McColonial Michael Modernia, McColonial Michael Modernia, McColonial MCColoni	G40024031 G40024031	Molena Codutere	Pike Dolk	Wastewater Resultation Process Upper Consulgee East Central District - Augusta Occoree Northwast District - Athense Occoree West Central District - Mascon Filter Mountain District - Cantervolle Cooks Wastewater Resultator Process Octhockonee	NOTICE Individual Permit NOTICE Multiplied NOTICE Individual Permit NOTICE PERMIT NOTICE INDIVIDUAL PERMIT NOTICE PERMIT NOTICE PERMIT NOTICE PERMIT NOTICE PER	Municipality Municipality Municipal or Whater Exterior Municipal or Whater Exterior Municipal or Whater Exterior Protestly Charmed Facility Privately Charmed Facility Municipality Municip	2017-10-16 2017-17-13 2022-08-22 2018-10-09 2021-09-21 2020-06-27	2017-11-01 2017-08-01 2022-09-01 2018-11-01 2021-10-01	2022-07-31 2022-07-31 2027-08-31 2023-03-31 2026-09-30	8051 8057	4952 4952 6515 8051 4952	2.0 0.115 0.0200 0.012 3.5 6.5	33.007264 34.033483	-04.496552 -05.270140	BILD VECKEY POINT AND
Thomasville, City of Diquina Creek WPCP)	G40024074 G40024082	Thomasville	Thomas Domas	Wastewater Resulatory Progra Ochlockonee	NPDES Individual Permit NPDES Municipal NPDES Individual Permit NPDES Municipal NPDES Individual Permit NPDES	Municipal or Water District in Effect	2020-04-27	2020-05-01		4952 497		6.5	30.873850	-83.979435	2299 County Line Rd.Thomassil POTW,NPOES
Cartemille, City of (Cartemille WPCF) Mohawk Industries, Inc. Rome, City of (Rome WRF)	GA0024091 GA0024104 GA0024112	Lyerly	Chatteoga	Mountain District - Carteraville Coosa Mountain District - Carteraville Coosa Mountain District - Carteraville Coosa	NPDES Individual Permit NPDES Municipal NPDES Individual Permit NPDES Industrial NPDES Individual Permit NPDES Municipal	Municipal or Water District in Effect Corporation in Effect Municipal or Water District in Effect	2018-02-13 2017-08-28 2019-02-11	2018-03-01 2017-09-01 2019-03-01	2023-02-28 2022-07-31 2023-08-31	2273 2007	2273 407-	**		-85.394501	502 Walnut Grove Rd St. Carter NPDES SDB1 Hishway 11-Likymir. GA 32 NPDES 222 Billack Bill FB. Ramen. Goo POTWN,PDES
Rome, City of (Rome WRF) General Electric Company - Rome Rochelle, City of (Southeast WPCP)	G40024155 G40024256	Rome Books**	Floyd Wilner	Mountain District - Cartersville Coosa	NPGES Individual Permit NPGES Municipal NPGES Individual Permit NPGES Industrial NPGES Individual Permit NPGES Municipal		2021-06-17	2019-03-01 2021-07-01 2020-03-01	2026-06-30	9999	4952 2273 4952 9999 4952 4952	1.0	34.281624	-85.223267 -85.223267	1935 Redmond Circle CircleRox NPOES 378 Tels from Control of Control NPOES
Rochelle, City of (Northwest WPCP)		Rochelle	Wicas	Southwest District - Albany Suwannee Southwest District - Albany Suwannee	NPGES Individual Permit NPGES Individual Permit NPGES Individual Permit NPGES Municipal NPGES Individual Permit NPGES Municipal		2020-02-14 2020-02-14		2025-02-28 2025-02-28	4952	4952	0.336	31.953623	-83.476174	10348 Cemetery Road, Rochella POTW, NPOES
Douglas, City of (Southeast WPCP) Fulton County Department of Public Works (Rig Creek WRF) Topic Chief (County WRF)	G40224333	Roswell Roswell	Fulton Flored	Coastal Unitrict - anunwick Satilla Wastewater Regulatory Progra: Chattahoochee	NPDES Individual Permit NPDES Municipal NPDES Municipal NPDES Municipal NPDES Municipal NPDES Municipal NPDES NPDE	Municipality in Effect County Government in Effect Municipal or Water District in Effect	2005-12-28 2022-01-21	2027-03-01 2022-02-01	2022-07-21	4952 4952	4952 4977	38.0	41.500788 34.002480	-82.923114 -84.390515	1020 Rosevil Marietti Highway POTW, NPDES
Futon County Department of Public Works (Big Creek WRF) Rome, City of (Cooss WRF) Sage Automotive Interest (Busion Plant) Vulcan Construction Materials, LLC - Lagrange Querry	GA0024431 GA0024333 GA0024341 GA0024368 GA0024422	Toccos	Barrow Henry Barrow Murico Murico Murico Murico Murico Murico Henry Murico Henry Murico Henry Murico	Northeast District - Athens Savannah	NPOCS Individual Permit NPOCS Municipal NPOCS individual Permit NPOCS Municipal NPOCS Individual Permit NPOCS Municipal NPOCS Individual Permit NPOCS	Corporation in Effect	2016-12-28 2022-01-21 2018-08-20 2020-08-21 2017-08-05	2020-09-01	2021-12-31 2022-07-31 2023-08-31 2025-08-31 2022-08-30	#852 #852 7011 70	4952 4952 4952 2292 3423	18.0 1.0 0.04 0.336 6.0 38.0 2.0 0.722614	34.506692	-83.219316 -83.209000	2008 Comment Vasual Excellent POTIVA/INDESS 2021 Comment Vasual Excellent POTIVA/INDESS 2021 District Market Selection (CALLESS POTIVA/INDESS 2020 District Market Selection Values y COTIVA/INDESS 2020 Alberton Market Selection Values y COTIVA/INDESS 2020 Alberton Market Names Alexander Values 2021 Alberton Market Names Alexander Values 2021 Alberton Market Names Alexander 2021 Alberton Market Names Alexander 2021 Alberton Market Names Alexander 2021 Alberton Values 2021 Alberton
	G40024422 G40024465 G40024503	CHULA	Tift	Southwest District Abany Southwest District Abany Southwest District Abany Castal District Tournewick Selfill Wassesser Regulatory Press Mountain District Careevolle Coosa Northwast Contrict Abane Was Certral District Abane Southwest District Abane Wassesser Resultancy Process Contraved District Abany Wassesser Resultancy Process Wassesser Resultancy Process Wassesser Regulatory Process Wasse	NYSSI, NSIVILAI PRIMIT NYSSI. NYSSI, NSIVILAI PRIMIT NYSSI. NYSSI SINIVALAI PRIMIT NYSSI. NYSSI SINIVALAI PRIMIT NYSSI. NYSSI. NYSSI SINIVALAI PRIMIT NYSSI. NYSSI. NYSSI SINIVALAI PRIMIT NYSSI. NYSS	Corporation in Effect Corporation in Effect Privately Owned Facility in Effect	2019-10-21	2017-01-01 2012-02-01 2018-09-01 2019-09-01 2017-05-01 2017-11-01 2012-08-01 2019-03-01	2024-10-31	7011 2011	7011	0.016	34.220382 34.281634 31.941836 31.953623 31.500788 34.202880 34.223712 34.506882 32.997055 31.550289 31.376581 30.802364	-83.532920	G29 Vulcan Materials RoseLage NPDES 104 CHILLA BROCKENDE RD.CH NPDES 803 Perimeter RECordele - GA 3 POTW.NPDES
Cordele, City of (Gum Creek WPCP) Bainbridge, City of (Bainbridge WPCP)	GA0024503 GA0024678	Lonzele Bainbridge	Decatur	Wastewater Regulatory Program First Wastewater Regulatory Program First	NPDES Individual Permit NPDES Municipal NPDES Individual Permit NPDES Municipal	Municipality in Effect Municipal or Water District in Effect	2022-07-22 2019-02-27	2029-03-01 2029-03-01	2027-07-31 2024-02-29	4952 4952 4952	4952 4952	5.0 2.5	#1.976591 30.892354	-84.597519	1200 Cox Ave, Bainbridge, Geor POTW/NPDES, Pretreatment
	GADDATA														
Macon Water Authority (Lower Poplar WRF) Macon Water Authority (Bocky Creek WRF) Miller & Company (Alma Plant)	GA0024538 GA0024546 GA0024619	Window Stock-Midgle General Vision Services And Control Vision McControl McC	Crisp Decatur Ribb Ribb Racon	Wisdowater Resulatory Process Octrudgee Wisdowater Resulatory Process Octrudgee Coastal District - Brunswick Satilla	MISSES Insideal and Misses (MISSES) MISSES Insideal and MISSES M	Macacipus or water carbon. La Ulfred. Caruny Government Manicapal or Water Dairel. Carporation La Uffered. La Uffered. La Uffered. La Uffered. La Uffered. Macacipul or Water Dairel. Manicapal or	2021-10-27 2021-10-27 2018-07-13	2021-11-01 2021-11-01 2018-08-01	2023-02-28 2023-02-28 2023-07-31	4952 4952 2273	4952 4952 2278	0.26	32.812296 32.769534 31.538916	-65, 272207 -82, 49555 -82, 476174 -82, 823114 -82, 82015 -83, 97725 -82, 29316 -84, 980806 -85, 517202 -81, 502306 -84, 597719 -82, 602303 -82, 60230 -82,	1101 Lower Poolar St. Macco. 4 POTW_MPDES 4705 Minad Rd. Macco. Georgia POTW_MPDES 2410 GM Highway 23 W, Afm., 1 NPDES

Comment On 2020

Moultrie, City of (Moultrie WPCP)	GA0024660 GA0024732	Moultrie	Colquitt	Wastewater Regulatory Prograi Ochlockonee	NPDES Individual Permit NPDES Municipal	Municipal or Water District In Effect	2021-02-19	2021-03-01 2018-02-01	2026-02-28	4952 4952	4952	4	21.160562	-83.908374 83.034869	1307 West Blvd, Moultrie, Geor POTW,NPDES
Fornyth, City of (Substant WFCP) Adel, City of (Adel WPCP) Cobb County Water System (Noorday Creek WRF)	GA0024911 GA0024988	Moultrie Forsyth Adel Kennesaw	Cook	Wastewater Regulatory Progra: Ochlockonee Wastewater Resulatory Proera: Ocruigee Wastewater Resulatory Proera: Savannee Mountain District - Cartenville: Coosa	NPDES Individual Permit NPDES Municipal NPDES Municipal	Municipal or Water District In Effect Municipal or Water District In Effect Municipal or Water District In Effect County Government In Effect	2018-01-23 2020-03-19 2022-06-24	2020-04-01 2022-07-01	2023-01-31 2025-03-31 2027-06-30	4952 4952	4952 4952 4952 4952	4.32 20.0	33.011203 31.123254 34.072986	-81,934859 -81,389185 -84,536622	1307 West Blvd, Moultrie, Geor POTW,NPDES 789 Monteeller Rd. Forusti. Ge. POTW,NPDES 3235 Honewincon Ln. Adel. Gas POTW,NPDES,Pretreatment 415 Shallowford Rd. REtemess POTW,NPDES
	GA0024791 GA0025305	LaGrange	Troup Snaiding	Windowater Regulatory Proess Chattahoochee Mountain District - Affanta Ormolese	NPDES Individual Permit NPDES Industrial NPDES Municipal	Corporation in Effect Brigately Demont Cor-Sity in Effect	2017-04-05	2017-05-01 2018-08-01	2022-04-30 2023-07-31	2273 6515	2279.3069			-84.945719 -84.292953	714 Stewart RELAGrance - GA 3 NPDES S201 Old Millarin Bri 8230 Mary NRDES
CE MH II South Humpton, LLC (South Humpton Mobile Home Community WPCP) Brunswick-Gynn County Init: Water & Sewer Commission (Academy Creek WPCP) Concert (Cay of [Nam-WRCP] Concert, City of [South WPCP]	G40025313 G40025461	Indication of the control of the con	Glynn Pike	Williamsware Residence Pearse Contributions Mourant District Anabass Configure Cases (District Demonstel). Self-self-self-self-self-self-self-self-s	MCSC Studies for MCSC MCSC MCSC MCSC MCSC MCSC MCSC MCS	Compared to the Compared to the Compared to the Compared to the Compared for Compared for Compared for Compared to the Compare	2008-06-14 2009-06-16 2008-12-18 2008-12-18 2008-12-07 2008-10-21 2009-08-21 2007-09-01 2009-08-22 2008-08-14 2009-09-12 2008-08-12 2008-08-12 2008-08-12 2008-08-12 2008-08-12	2020-07-01 2019-01-01	2025-06-30 2023-12-31	2273 6515 6952 4952 4952 4952 4952 4952 4952 4952	6515 4952 4952	0.10 13.5 0.048 0.125	33.352594 31.167513 33.097082	-84.96779 -84.29263 -81.593136 -84.446038 -84.446038 -84.47206 -81.069173 -84.644693 -82.072417 -82.286905 -84.922658 -83.392241 -82.887777 -82.288766 -85.45068	734 Owner Hall-Grame CA 2 MINES 2010 Call Arisin S Edit Jahren MOST 2010 Call Arisin S Edit Jahren MOST Calles Most Carrier German J. POTTI, MOST Calles M. Carror German J. POTTI, MOST Calles M. Carror German J. POTTI, MOST 2010 Carrier J. Carror German J. MOST 2010 Carror J. Carror German J. MOST 2010 Carror German J. MOST 2010 Carror German J. MOST 2010 Carror German J. Carror German 2010 Carror German J. Carror German 2010 Carror German J. Carror German 2010 Carrol German J. Carror German 2010 Carrol German J. Carror German 2010 Carrol 2010 Carrol German 2010 Carrol 2010 Car
Concord, City of (South WPCP) Sourcesh City of (Southfact Street WBCP)	G40025470	Concord	Pike	West Central District - Macon Fliet County District - Sourceach	NPDES Individual Permit NPDES Municipal NPDES Municipal NPDES Municipal	Municipal or Water District In Effect Municipal or Water District In Effect	2019-02-11		2024-02-29	4952 4957	4952 4957	0.125		-84.432036 -81.069173	100 Spring Rd. Concord. Georgic POTW/NPDES
Fulton County Department of Public Works (Camp Cneek WPCP) Union Point. City of (Union Point WPCP)	GA0225388 GA0225381 GA0225429 GA0225569 GA0225585	Atlanta Union Point	Fulton Greene	Wisdewater Resulatory Proera: Chattahoochee Northeast District - Athers Ozerchee	N POCS Individual Permit NPOCS Municipal NPOCS Individual Permit N POCS Municipal NPOCS Individual Permit NPOCS Municipal NPOCS Individual Permit NPOCS Municipal NPOCS Individual Permit NPOCS Municipal NPOCS Individual Permit NPOCS Municipal	Municipal or Water District In Effect Municipality In Effect	2019-10-21 2020-08-21	2019-01-01 2019-11-01 2020-09-01 2017-09-01 2029-09-01	2022-11-30 2022-01-31 2025-08-31 2022-08-31 2024-08-31	4952 4952	4952 4952	27.0 24 0.56	23.678256 23.609559	-84.634493 -83.072417	7520 Cochran RdAtlanta - GA 31 POTW,NPDES South Hilland StreetUnion Point POTW,NPDES
Dublin, City of (Dublin WPCP) Blakels, City of (Blakely WPCP)	GA0025569 GA0025585	Dublin Blakely	Laurens Early	Wastewater Resulatory Proess Oconee Wastewater Resulatory Proess Flint	NPDES Individual Permit NPDES Municipal NPDES Individual Permit NPDES Municipal	Municipal or Water District In Effect Municipal or Water District In Effect	2017-09-01 2019-08-22	2017-09-01 2019-09-01	2022-08-31 2024-08-31	4952 4952	4952 4952	9 20	32.517157 31.372130	-82.890926 -84.922658	250 Riverview Dr. Dublin. Georg POTW,NPDES Plant Street. Blakely. Georgia. 3 POTW.NPDES.Pretreatment
Concert, City of Household State WHCh) Solvances, City of Production State WHCh) Robins County Department of Holds Works (Carry Creek WHCh) Robins County Department of House Whch) Distin, City of Enables WHCh) Blakes, City of Blakes (WHCh) Blayers (Mills and Elparamille WHCh) Blayers (Mills and Elparamille WHCh) Elberton, City of Blossey (WHCh) White, City of Elparamille WHCh) White, City of Elparamille WHCh)	G40025623 G40025621	Byromville Elberton	Dooly Elbert	West Central District - Macon Flint Wastewater Regulatory Program Savannah	NPDCS Individual Permit NPDCS Municipal	Municipal of Waster Dates of the STReet Municipal of Waster Dates of the STReet Municipal of Waster Dates of the STReet Municipality of STREET Municipal of Waster Dates of the STReet Municipal of Waster Dates of the STReet Municipal of Waster Dates of STReet Municipal of Waster Dates of STReet Municipal of Waster Dates of STReet Municipality in STReet Municipality in STReet	2018-08-14 2020-09-22	2018-09-01 2020-10-01	2023-08-31	4952 4952	4952 4952 4952	0.104 0.600 1.88	22.074049 23.079256 23.092559 23.517157 21.372150 22.197180 24.121477 22.244685 24.482656	-83.899241 -82.847271	489 Central Ase. Buromville, Ge POTW,NPDES 1099 Campbell Stillberton , GA : POTW,NPDES
Vidalia, City of (Swift Creek WPCP) Shows Best Glove, Inc.	GA0025488 GAP050267	Vidalia Menio	Toombs Chattoora	Coastal District - Brumwick Altamaha Mountain District - Carterwille Coosa	NPDES Individual Permit NPDES Municipal Individual IU Permit (Non-NPDI Pretreatment Industrial	Municipality in Effect industrial in Effect	2017-11-15 2018-02-27	2017-12-01 2018-03-01	2025-09-30 2022-11-30 2023-02-28	2381	4952 2381,3069		32.264685 34.483656	-82.383766 -85.450980	2505 Vann Rdvidalia - GA 30474 POTW,NPDES,Pretreatment 2029 Hishway 327, Menlo, Geo. Pretreatment
Ty Ty, City of (Ty Ty WPCP) Trion, Town of (Trion WPCP)	GA0025500 GA0025607	Ty Ty Trion	Tift Chattooga	Castal Ground. General Control Services Confined Ground - American Services Market District - Certain Control Market	NPDES Individual Permit NPDES Municipal NPDES Individual Permit NPDES Municipal	Municipality in Effect Municipal or Water District in Effect	2017-02-17	2017-03-01 2019-03-01	2022-02-28 2024-02-29	4952 4952	4952 4952	0.078 5.0 4.0	31.465194 34.541929	-83.656056	146 S Pickett StTvTv . GA 31795 POTW,NPDES
	G40025674	Canton Elberton	Cherokee Elbert	Mountain District - Carteroville Coosa Wilstewater Regulatory Program Savannah		Municipality in Effect Municipality in Effect	201-04-20 202-04-20 202-05-22 2020-03-26 2021-10-21 2028-10-00 2027-08-25 2027-08-24 2021-05-28 2028-01-22			3254	4952 4952 2354 4952 4952 4952 4952	4.0	21.465394 34.511529 34.23726 34.075727 34.11937 20.970163 22.85896 34.455677 21.685461 21.13304 23.385636 33.185636	-84.501094 -82.880512 -85.327353 -84.25562 -84.860210 -85.347871 -82.630538 -82.698657 -82.046218	TO LES HARMAN J.Y. HOU, GARDIN PULIN, WINDLE, PROTESTATION 1007 Marrier Salve, Cartino C. & POTTIN, MINOS S. 1158 Jack McNahl Dickberton - POTTIN, MINOS S. 1000 MS Estewar Soften, G. A. 2012 D. POTTIN, MINOS S. 6th Street SWCallon , G.A. 2022 D. POTTIN, MINOS S. 4TO Red Case S. S. Americanillo, S. POTTIN, MINOS S. 4TO Red Case S. S. Americanillo, S. POTTIN, MINOS S. 4TO Red Case S. S. Americanillo, S. POTTIN, MINOS S. 4TO Red Case S. S. Americanillo, S. POTTIN, MINOS S.
Literia, Cylir (Literia WVC) Elemino, Cyry (Faller, Crist WVC) Canc, Cyr of Cales WCC) Fel World (Cales WCC) Fel World (Cales WCC) Fel World (Cales WCC) Arban, Cyr of Cales WCC) Arban, Cyr of Germania WCC) Malanta, Cyr of Germania WCC) Malanta, Cyr of Germania WCC) Malanta, Cyr of Germania WCC) Cales, Cyron (Cales WCC) Malanta, Cyr of Germania WCC)	GA0025682 GA0025721 GA0025771 GA0025691 GA0025704	Cave Spring Cairo	Floyd Grady	Mountain District - Cartenville Coosa Wastewater Regulatory Progra Ochlockonee	NPGCS Individual Permit NPGCS Municipal NPGCS Individual Permit NPGCS Municipal	Municipality in Effect Municipal or Wister Classifict Municipality Munici	2020-03-06 2021-10-21	2020-10-01 2020-04-01 2021-11-01 2018-11-01 2017-09-01	2025-09-30 2025-03-31 2026-10-31 2022-08-31 2022-08-31	8552 8552 8552 8552 8552 8552 8552 8552	4952 4952	0.900 0.22 3	34.119357 30.870163	-85.337353 -84.215863	100 MII StCave Spring, GA 301: POTW,NPDES 9th Street SWCairo, GA 38628 POTW,NPDES
Pine Mountain, Town of (Pine Mountain WPCP) Summerville, City of (Summerville WPCP)	GA0025691 GA0025704	Pine Mountain Summerville	Harris Chattooga	West Central District - Macon Chattahoochee Mountain District - Cartersville Coosa	NPDES Individual Permit NPDES Municipal NPDES Individual Permit NPDES Municipal	Municipal or Water District In Effect Municipal or Water District In Effect	2018-10-09 2017-08-25	2018-11-01 2017-09-01	2023-10-31 2022-08-31	4952 4952	4952 4952	0.3	32.858896 34.459577	-84.860210 -85.347871	955 W Harris St. Pine Mountain POTW,NPDES 470 Red Oak Rd, Summerville, 6 POTW,NPDES
Ashbum, City of (Airport WPCP) Moultrie, City of (Samor Field WPCP)	GA0025852 GA0025870	Ashbum Moultrie	Turner Colouitt	Wastewater Regulatory Progras Suwannee Wastewater Regulatory Progras Suwannee	NPDES Individual Permit NPDES Municipal NPDES Individual Permit NPDES Municipal	Municipal or Water District In Effect Municipal or Water District In Effect	2017-08-14 2021-05-28	2017-09-01 2021-06-01 2020-11-01	2022-08-31 2026-05-31 2025-30-31	4952 4952	4952 4952 4952 4952	1.16 0.2 0.048	31.685461 31.133904	-83.630538 -83.698457	410 Rockhouse Rd. Anhaum, Ge POTW, NPOES Somor Field, Moutrin, Georgia POTW, NPOES 1006 Coleman StCadwell, GA 3 POTW, NPOES
Cadwell, Town of (Cadwell WPCP) Rutledge, City of (Rutledge WPCP)	GA0025887 GA0025895	Cadwell Rutledge	Laurens Montan	East Central District - Augusta Ocmulgee Northeast District - Athens Oconee	NPDES Individual Permit NPDES Municipal NPDES Individual Permit NPDES Municipal NPDES Individual Permit NPDES Municipal	Municipal or Water District In Effect Municipal or Water District In Effect	2020-10-26 2018-01-23	2020-11-01 2018-02-01	2025-10-31 2023-01-31	4952 4952	4952 4952	0.048	32.339526 33.616983	-83.046318 -83.606255	1006 Coleman StCadwell , GA 3 POTW,NPDES 219 Centennial Rd. Rutledee. Gr POTW,NPDES
Jesup, City of (Jesup WPCP) Toccos Falls College (Toccos Falls College WPCP) Rockmart, City of (Rockmart WPCP)	GA0025000 GA0025798	Jesup Toccoa Falls	Wayne Stephens	Coastal District - Brunswick Altamaha Northeast District - Athens Sayannah	NPDES Individual Permit NPDES Municipal NPDES Individual Permit NPDES Individu	Municipality in Effect Privately Owned Facility in Effect	2017-10-02 2021-05-26	2017-11-01 2021-06-01	2022-10-31 2026-04-30	4952 8221	4952 8221	2.5 0.2	31.615791 34.592575 34.011936 33.195113	-81.867517 -83.351083	216 Centerwisi M. Rusilenius, G. 2017/W, MODES 240 No Noth Cheese Sizienus, G. 2017/W, MODES 250 N. Nomen Rusilification Self 2015 NOTE 251 N. Nomen Rusilification Self 2015 NOTE 251 No. 100.00 MINISTRUM. Self 2015 NOTE 251 No. 100.00 MINISTRUM. Self 2015 NOTE 251 Nomen Self 2015 No. 2015 NOTE NOTE 251 Nomen Self 2015 No. 251 NOTE NOTE NOTE 251 Nomen Self 2015 No. 251 NOTE NOTE NOTE NOTE NOTE 251 No. 100.00 MINISTRUM. Self 2017/W, MODES 251 No. 251 No. 251 NOTE NOTE NOTE NOTE NOTE NOTE NOTE NOTE
Rockmart, City of (Rockmart WPCP) Georgia Bruser (Common (Blant Breach))	G40026062 G40026051	Rockmart Milledeville	Polk Dutnam	Mountain District - Carteroville Coosa Northeast District - Athera Octobre	NPDES Individual Permit NPDES Municipal NPDES Individual Permit NPDES Individu	Municipality in Effect Corporation in Effect	2017-10-10	2017-11-01	2022-10-31		852 822 4952 8911 8852 8952 4952 4952 4952	2.5 0.2 3.0 32.54 1.44 0.4 0.65 0.45 1.0	34.011936	-81.8675.17 -82.510.003 -85.04985.7 -82.249095.7 -82.249090.2 -82.511799 -82.759199 -84.750779 -84.851719 -84.659174 -84.5371919	865 Nathan Dean ByoRockmart POTW,NPDES 800 Boy 988Afflades/lin, CA 31 NRDES
Rockmark, Clay of Blackmark, WICP) Google Priver Company (Print Barbol) Google Priver Company (Print Barbol) Google Priver Company (Print Barbol) Google Clay of Barbol Priver WICP) Extension, Clay of Printy (Print WICP) Extension, Clay of Printy (Print WICP) Extension (Print Barbol) Extension (Print Barbol	GA0026077 GA0026085	Dahlonega Grav	Lumpkin	Mountain District - Cartenville Chattahoochee Wast Central District - Marcon Occasion	NPDES Individual Permit NPDES Municipal NPDES Municipal NPDES Municipal	Corporation in Street Municipality in Street County Government in Street County Government in Street Municipal or Water Datriet in Street State Government in Street State Government in Street	2017-06-26	2017-07-01 2022-03-01 2022-05-01 2022-05-01 2022-12-01 2022-03-01	2022-06-30 2027-02-28 2027-03-31 2027-06-30 2026-11-30 2027-02-28	4952 4957	4952 4957	1.44	34.528850 33.003988	-83.969902 -83.511798	464 Mechanicoville Rd. Dahlone POTW,NPDES 163 Momentaed ReGrey, GA 31 POTW NRDES
Social Circle, City of (Little River WPCP)	GA0226077 GA0226085 GA0226107 GA0226115 GA0226123	Social Circle	Walton	Wastewater Regulatory Progras Oconee	N POCS Individual Permit NPCCS Municipal N POCS Individual Permit NPCCS Municipal NPCCS Individual Permit NPCCS Municipal NPCCS Individual Permit NPCCS Municipal NPCCS Individual Permit NPCCS Municipal NPCCS Individual Permit NPCCS Municipal	Municipal or Water District In Effect	2022-03-18	2022-06-01	2027-03-31	4952 4952 4952 4952 4952 4952 4952 4952	4952	0.65	34.52850 33.04508 33.64600 34.112154 31.028731 33.82280 33.775019 34.127349	-83.709100 84.709200	187 Vine Circle. Social Circle. Gr POTW,NPDES,Pretreatment
Donalscoulle, City of (H. M. Shingler WPCP) Crish County Water System (R.) System WRD	GA0026123 GA0026140	Donalsonville Smena	Seminole Cobb	Southwest District - Albany Fliet Washawsher Remistron Prograw Chambron has	NPDES Individual Permit NPDES Municipal NPDES Individual Permit NPDES Municipal	Municipal or Water District In Effect	2021-11-19	2021-12-01	2026-11-30	4952 4953	4952 4957	1.0	31.028731	-84.891731 -84.450178	1200 S Morris Ave. Donalsonali POTW,NPDES 5175 Arlanta Bradforarra, GA, BOTW NRDES
Cobb County Water System (South Cobb WRF) Bulled Treat Hatrhany	GA0026158 GA0026174	Austell	Cobb	Wastewater Regulatory Progras Chattahoochee Wastewater Regulatory Progras Chattahoochee	NPDES Individual Permit NPDES Municipal NPDES Individual Permit NPDES Industrial	Municipal or Water District In Effect State Government In Effect	2022-06-23	2022-07-01 2018-09-01	2027-06-30 2023-08-31	4952 0921	4952 0921	40	33.775929 34.137349	-84.537819 -84.099917	490 Lee Industrial Blvd. Austell. POTW,NPDES 3204 Trout Place Rd. Cummine. NPDES
	GA0026182 GA0040023	Aragon	Polk Deaths	Mountain District - Cartenville Coosa	NPDES Individual Permit NPDES Municipal Individual State Issued Permit II Land Application System Municipal	County Government in Effect	2020-03-06	2020-04-01 2017-04-01	2025-03-31 2022-03-31	4952		0.17	34.047103		SO Taylorsville RdArason . GA 31 POTW,NPDES
Banks County Golf, LLC (Chimney Oaks WPCP) Fort Galines, City of Fort Galines WPCP)	GA0026191 GA0026212	Fort Gaines	Clay	Waterwater Randstorn Pressa Christoloches Mourtan Clierter - Cutermole Cooss Northwat Clierter - Abress Southwat Clierter - Abress Mourtan Clierter - Carrenter Southwater Randstorn Press Waterwater Randstorn Press Waterwater Randstorn Press Waterwater Randstorn Press Waterwater Randstorn Press Gerater Clierter Southwater Clierter Southwater Mourtan Clierter Southwater Mourtan Clierter Southwater Southwater Mourtan Clierter Southwater Mourtan Clierter Southwater Mourtan Clierter Southwater Sou	Indicidud Exter Issued Fermet 1 Land Application System Municipal NOSC Indicidud Permit NOSC Indicidud Permit NOSC Indicidud Permit NOSC Indicidud Permit NOSCS Municipal NOSCS Indicidud Permit NOSCS Ind	Municipal or Water District In Effect Municipal or Water District In Effect Municipal or Water District In Effect	2021-06-19	2021-05-01 2029-06-01	2026-04-30	4952 7997 4952 4952	9852 7997 9852 9852 9852 9852 9952 1952 1953	0.17 0.072 0.30 0.1 0.95 0.22 1.05 0.057 149.7 0.0388	34.047103 34.25667 31.64644 31.42746 34.97200 33.500774 34.218344 34.09627 32.298666 34.096794 33.961065 31.52847	-85. 05.5469 -82. 486026 -85. 05.5514 -84. 599047 -85. 49-8227 -84. 029516 -82. 47785 -84. 729646 -85. 034701 -82. 108785 -84. 599066 -84. 5987707 -84. 599066 -84. 5987707	CO Tubervalle Biocheans. C. 42 DOTON/BOSCS. CO Tubervalle Biochean Inne Spignation Spiern 202 Island Ans. Lance Gazenia. 7 DOTON/BOSCS. Preventment Indicated Principles Tubervalle Conference Spiernary. 22 Doton, Curpers, G. 7070W/DOSCS. Preventment Indicated Principles Tubervalle Conference Gazenia. 23 DOTON/BOSCS. DOTON/BOSCS. 23 DOTON/BOSCS. 24 DOTON/BOSCS. 25 DOTON/BOSCS. 26 DOTON/BOSCS. 26 DOTON/BOSCS. 26 DOTON/BOSCS. 26 DOTON/BOSCS. 27 DOTON/B
Leany, Cut of Energ WICF] Tremton, Cuty of Energ WICF] Rockeller Cleanly Witter Resources (South Creek WIFC) Rockeller Cleanly Witter Resources (South Creek WIFC) Rockeller Cleanly Witter Resources (South Creek WIFC) Georgia Power Company (Wint Workeley) Rossource Cleanly, since (Seagny Workeleys WIFC) Woodcook, Cuty of (Buller Creek WIFC) Georgia Cleanly Cleanly Witter Resources (Southead Creek WIFC) Georgia Cleanly Cleanly Witter Resources (Southead Creek WIFC)	G40026221	Trenton	Dade	Mountain District - Carterville Tennessee	NPDES Individual Permit NPDES Municipal	Multicipal or Water Clarket Privately Owned Facility Privately Owned Facility Privately Owned Facility	2018-08-03	2018-09-01	2022-08-31 2022-06-30 2024-09-30 2025-08-31 2025-93-31 2025-93-31	4952	4952	0.95	34.878000	-85.494337 -84.000015	Industrial Park Drive, Trenton, 6 POTW,NPDES,Pretreatment
Commerce, City of (Northide WPCP)	GA0026239 GA0026247 GA0026611 GA0026778	Commerce	Jackson	Wastewater Regulatory Progra Savannah	NPDES Individual Permit NPDES Municipal	Municipal or Water District In Effect	2019-09-13	2018-09-01 2018-07-01 2019-10-01 2020-09-01 2020-11-01	2024-09-30	4952 4952 4952 1623 4911	4952	1.05	34.218344	-83.437835	578 WE Kine Rd. Commerce. Ge POTW,NPDES
Georgia Power Company (Plant Wansley)	GA0026778 GAG278086	Roopville	Carroll	Wastewater Regulatory Progra Chattahoochee	NPDES Individual Permit NPDES Industrial	Privately Owned Facility In Effect	2020-10-15	2020-11-01 2020-02-01	2025-10-21	4911	4911	149.7	33.410963	-85.034701	RO. Box 150, Liberty Church Ro. NPDES
Woodstock, City of (Rubes Creek WPCP)	GA0026263 GA0026433	Woodstock	Cherokee	Mountain District - Cartenville Coosa	NUMBER OF STREET CONTROL SERVICE SUBSECTION NUMBER OF STREET SUBSECTION NUMBER SUBSECTIO	Municipality in Effect Municipal or Water District in Effect	2021-05-20	2021-06-01 2022-01-01	2026-05-31 2026-12-31	4952 4952	4952 4952	2.5	34.098704	-84.509864	228 Amold Mill RdWoodstock - POTW,NPDES
Lee County Utilities Authority (Kinchafoonee Creek WPCP)	G40026603	Leesburg	Lee	Southwest District - Albany First	NPDES Individual Permit NPDES Municipal	Municipality In Effect	2017-07-13		2022-07-31	4952		0.7	31.633447	-84.181093	1576 US Hahway 19 Scientura POTW, NPOES
Leesburg, City of [Leesburg WPCP] Deksib County (Injentiment of Watershed Management (Foliebridge Creek WPCP) Solenke LLC Vogile Electric Generating Plant, Links 1 & 2 Leesburg, March Leesburg, Plant, Links 1 & 2 Leesburg, Lee	GA0026638 GA0026816	Leesburg Lithonia	DeKalb	Southwest District - Albany Flint Mountain District - Atlanta Upper Ocmulgee	NPDES Individual Permit NPDES Municipal NPDES individual Permit NPDES Municipal NPDES individual Permit NPDES individual Permit NPDES individual NPDES individual Permit NPDES	Municipality In Effect County Government In Effect	2020-10-15 2017-02-07	2020-11-01 2017-03-01 2018-10-01	2025-10-31 2021-12-31 2023-09-30	9511	4952 9511	1.2 20	31.717162 33.637972	-84.143310	GA Harbury 23Leesburg - GA 31 POTW,NPDES 4664 Flat Bridge RoLithonia - GJ POTW,NPDES
Solenis LLC Vogtle Electric Generating Plant, Units 1 & 2	GA0026867 GA0026786	Savannah Waynesboro	Chatham Burke	Coastal District Savannah Wastewater Regulatory Progras Savannah	NPDES Industrial NPDES Industrial NPDES Industrial NPDES Industrial	Privately Owned Facility in Effect Privately Owned Facility in Effect	2019-09-05 2019-08-29		2023-09-30 2024-07-31	2999 4911	2999 4911	74.26	32.088057 33.141899	-81.761923	3000 Louisville Rd. Savannah. G. NPDES 7821 River Rd. Wavnesboro. Ge. NPDES
Vogga servic Animating mark, Union 1 at 2 v. 1 Utilities has, (Animating mark, Union 1 at 2 v. Nettely lydon Paul: General International Paul and Color Mobile International Paul Finder Back Hodelmin, Int., Clipson Paul Gourny Finder Back Hodelmin, Int., Clipson Paul Gourny Finders Back Hodelmin, Int., Clipson Paul Finders, Corp. (Follows Finder WICE) 100. 100. 100. 100. 100. 100. 100. 100	GA0026891 GA0026948 GA0026956	Leedburg Leedburg Lethonia Savarenia Waynebono Albarry Sava Ridge Salarsella Gonesalla Forest Park Foliation Cartersulle Villa Rica Villa Rica Villa Rica	Worth Fannin	Witerward Registery Prage Centributories Gouthwest District - Abary Elect Gouthwest District - Centrovial Electronic Microsometh Resident Prage Commission Conference District - Centrovial Electronic Conference District - Centrovial	MICHIGAN	Managable of Line Managa	2017-20-02 2017-20-10-10 2017-20-10 2017-20 2017	2018-05-01 2020-01-01 2020-01-01 2019-06-01 2017-07-01	2034-07-21 2023-04-30 2004-12-31 2004-12-31 2024-05-31 2022-06-30	4952 4952 9511 2899 4911 6552 4911 4911 4911 5555 1472 4952 7032 4952 4952	4952 4952 9511 2899 4911 6552 4911 4911 5515 1423 4852 7032 4952	74.26 0.075 4.36 2.5 0.018	31.717162 31.617972 22.080057 23.141899 24.82250 34.823867 34.906402 34.326977 23.590028 30.821056 34.100550 32.788678	-84.191003 -84.191202 -84.191210 -81.198503 -81.198503 -81.798503 -84.20006 -84.20006 -84.20006 -84.20006 -84.20006 -84.20006 -84.20006 -84.20006 -84.20006 -84.20006 -84.20006 -84.20006 -84.20006 -84.20006 -84.20006 -84.20006 -84.20006	SCHICUS Halfware SE SLandarder POTTWANDERS SA Hallware SLandarder GAT 18 OFTWANDERS 2000 Lesianife Inf. Same and GAT 18 OFTWANDERS 2000 Lesianife Inf. Same and GAT 18 ONGES COLLES ROCK, ALRBOW, CA, ELT 28 MORES COLLES ROCK, ALRBOW, CA, ELT 28 MORES CALLES ROCK, ALRBOW, CA, ELT 28 MORES CALLES ROCK, ALRBOW, CA, ELT 28 MORES CALLES ROCK, ALRBOW, CA, ELT 28 MORES 2015 C. Calles COLLEGE TIME, CA, 1905 C. 2015 C. Calles COLLEGE TIME, CA, 1905 C. 2015 C. Calles COLLEGE TERM, CA, 1905 C. 2015 C. Calles C. Calles C. MORES 2015 C. Calles C. Calles C. MORES
nottely Hydro Plant Gneenleaf Inwestment Partners LOSZ, LLC (Baker & Glover Mobile Home Park WPCP)	GA0026956 GA0027089	Blairwille Gaineruille	Union Hall	Northeast District - Cartersville Tennessee Northeast District - Athens Chattahoochee	NYDES Individual Permit NPDES Industrial NPDES Individual Permit NPDES Municipal	Federal Facility IU.S. Governme in Effect Privately Owned Facility in Effect	2019-12-06 2019-05-20	2020-01-01 2019-06-01	2024-12-31 2024-05-31	4911 6515	4911 6515	2.5 0.018	34.959492 34.383977	-84.088120 -83.801428	ue vietway 255tairmille - GA : NPDES 2515 Causer Dr. Gainerville. Ge: NPDES
Florida Rock Industries, Inc. (Forest Park Quarry) Folkston, City of (Folkston Fond WPCP)	GA0027073 GA0027189	Forest Park Foliation	Clayton Charlton	Mountain District - Atlanta Flint Coastal District - Brumwick Saint Mary's	NPDES Individual Permit NPDES Industrial NPDES Individual Permit NPDES Municipal	Corporation in Effect Municipal or Water District in Effect	2017-06-26 2019-10-21	2017-07-01 2019-11-01		1423 4952	5423 4952		33.599028 30.821056	-84.295953 -82.023177	225 Lees Mill RdForest Park . GJ NPDES Gowen Drive Extension. Foliats POTW,NPDES
YMCA of Metropolitan Atlanta (Lake Allatoona Recreational Facility WPCP) Villa Rica, City of (West WPCP)	GA0027456 GA0027162	Cartersille Villa Rica	Bartow Carroll	Mountain District - Cartenville Coosa Wastewater Resulatory Proera Tallapoosa	NPDES Individual Permit NPDES Municipal NPDES Individual Permit NPDES Municipal	Privately Owned Facility in Effect Municipality in Effect	2019-08-21 2020-09-01	2019-11-01 2019-09-01 2020-10-01	2024-08-31 2025-04-30	7092 4952	7032 4952	0.28 0.025 2.15 0.52	34.100550 33.738678	-84.709688 -84.949298	ZS Less Mil Moderat Park La Modes Gowen Drive Extension, Folkste POTW,NPDES 40 Cld Sandtown Rd St. Cartern NPDES 185 Rarber Industrial Cristia Ric POTW,NPDES
Villa Rica, City of (North Sweetwater WPCP) United States Army Hunter Army Airfield WWTP		Villa Rica Fort Stewart	Carroll	Wastewater Regulatory Progra Chattahoochee Coastal District - Brunswick Savannah	NPDES Individual Permit NPDES Municipal NPDES Individual Permit NPDES Industrial	Municipal or Water District in Effect Federal Facility (U.S. Governme in Effect Federal Facility (U.S. Governme in Effect	2019-02-27 2018-06-29	2019-03-01	2024-02-29 2023-07-31	4952 9711	4952 9711 9711		33.742368 32.023780	-84.879158 -81.133398	800 Mirror Lake Plowy, Villa Rics POTW,NPDES
United States Army Hunter Army Airfield WVWTP Georgia Garrison Training Center Lake Burton Hatchery	GA0027588 GA0027685 GA0029840	Fort Stewart Clarkesville	Liberty Rabun	Coastal District - Brumwick Ogeechee Mountain District - Cartersville Savannah	NPOES individual Permit NPOES Industrial NPOES individual Permit NPOES Industrial NPOES individual Permit NPOES Industrial		2021-02-19 2020-08-21	2018-08-01 2021-03-01 2020-09-01	2023-07-31 2026-02-28 2024-02-29	9711 0273	0273,0921	0.72 10.1	31.876234 34.964123	-81.582141 -83.588702	HD 3rd InfantryOvision, 1557 F. NPDES East 18th Street and Troube Aw. NPDES 3695 History 197 N. Clarkevill NPDES
Lake Auton Washinny Mortesta Causely MOCO) Davacrafie, City of (Gald Creal WIF) Davacrafie, City of (Gald Creal WIF) Solve URISE, City of (Gald Creal WIF) Solve URISE, City of (Gald Creal WIF) Solve URISE, City of (Gald Creal WIF) 1050 (City of C	GA0029874 GA0029823	Villa Rica Fort Stewart Fort Stewart Clarkerstille Townsend Dawscowille Carterstille Valdosta Fayettrolle Jasper Cahoun Cobert	McIntosh Dawson	Coastal District - Brunswick Ogeechee Mountain District - Cartenville Coosa		State Coverment in STRect	2019-00-37 2018-06-29 2021-00-19 2020-08-21 2021-01-22 2017-06-16 2020-01-15 2020-01-15 2020-01-16 2020-10-26 2020-01-16 2020-01-16	2021-02-01 2027-08-01 2020-02-01 2026-09-01 2020-08-01	2026-01-31 2022-07-31 2025-01-31 2021-08-31 2025-07-31	4952 4952	4952 4952 5479 4952 6515	0.72 10.1 0.03 0.5 7.61 0.10 0.06 0.250	22.022780 31.874234 34.854123 21.536600 34.450760 34.156411 10.854219 21.440039 34.436038 34.506400 34.906600	-84.179158 -81.151244 -81.581244 -81.581240 -81.46213 -84.175048 -82.277014 -84.25582 -84.289992 -84.98600 -81.191000	East 60th Tower and Towards And MINESE Control of the Control of
New Riverside Octore Company, Inc. Stoker Littliner 11 C (Day Street Substitution WDCD)	G40029823 G40020104	Carterselle Valdouts	Bartow	Mountain District - Carteroville Coosa Southwart District - Albany Southware	Individual State Insued Femili G. Land Application System Manicipal NPOSS Individual Permit NPOSS Individual Permit NPOSS Individual Permit NPOSS Manicipal NPOSS Individual Permit NPOSS Indi	Privately Owned Facility in Effect Drivately Channel Earlity in Effect	2020-01-15	2020-02-01	2025-01-21	1479	1479 4957	7.61	34.158411	-84.770148 -83.277014	75 Old River Road SECartersville NPDES Next to Carnellia Drive and Oak NRDES
YES Communities DRP2 WFC, LLC (Mannelle Mobile Home Estates WPCP) 115 Title Inc. of Georgia (Bir Caron WBCB)	GA0030198 GA0030252	Fayetteville Incorr	Fayette Dirkens	Mountain District - Atlanta Filet Mountain District - Castarpolile Cooks	NPDES Individual Permit NPDES Municipal NPDES Municipal NPDES Municipal	Privately Owned Facility in Effect Shinately Owned Facility in Effect	2020-07-16	2020-08-01 2020-11-01	2025-07-31 2025-20-31	6515 4957	6515 4952	0.06	23.440839	-84.525583 -84.289997	1512 Hwy 54 West, Lot 1-A, Fay NPOCS Trother Lane, Jacobs CA 20143 NPOCS
Calhoun, City of (Calhoun WPCP) GDD Medium Research Facility 11 C	GA0030323 GA0050283	Calhoun	Gordon Marlinon	Mountain District - Cartervelle Coosa Northwart District - Athera Supposeh	NPDES Individual Permit NPDES Municipal NPDES Individual Permit NPDES Municipal NPDES Individual Permit NPDES Municipal NPDES Individual Permit NPDES Individual Permit NPDES Individual Permit NPDES Individual N	Municipal or Water District In Effect	2006-02-10 2023-02-16	2016-03-01 2022-03-01	2021-02-28 2027-02-28	4952 4911	4952 4952 4911	16 3.79	34.508400	-84.965400 -83.193000	205 Kirbs Road, Calhoun, Georg POTW,NPDES 269 Office Debut Calhott, GA 30, NRDES
Taylor Farms	GAG940037 GA0030121	Mount Vernon	Montgomery	East Central District - Augusta Oconee		Privately Owned Facility In Effect	2009-02-11		2024-09-31	0291	0291		32.270876	-82.598802 84.353863	2528 US Hav 221 N Mount Ven General LAS AFO (> 1000 AU)
Warner Robins, City of (Sandy Run Creek WPCP)	GA0030325 GA0030350	Warner Robins	Houston	Wastewater Regulatory Prograi Octoulgee	NPDES Individual Permit NPDES Municipal NPDES Municipal NPDES Individual Permit NPDES MUNICIPAL NPDES INDIVIDUAL NPD	Municipal or Water District In Effect Municipal or Water District In Effect Municipal or Water District In Effect	2018-06-14 2018-06-14	2018-06-01 2018-07-01 2021-03-01	2023-05-31 2023-06-30 2026-02-28	4952	4952	2.0 12 0.6 3.0 5.5 10.5 0.0865	32.578574	-83.595121 04.700048	250 Industrial Boulevard, Warm POTW
Griffin, City of [Potato Creek WPCP]	G40030791	Griffin	Lamar	Wastewater Resulatory Program Fliet	NPDES Individual Permit NPDES Municipal	Municipality in Effect	2019-10-21	2029-11-01	2024-10-21	4952	4952	3.0	33.185224	-84.227806	1150 County Line RdGriffin - GA POTW,NPDES
Miledgruille, City of (Miledgruille WPCP)	G40030775	Miledgeville	Raldwin	Wastewater Regulatory Progra Occinee	NPDES Individual Permit NPDES Industrial NPDES Individual Permit NPDES Municipal	Municipal or Water District In Effect	2017-10-02	2017-01-01	2022-10-21	4952	4952	10.5	22.047045	-83.195206	211 Hishview Rd SE, Milledanull POTW,NPDES
Colors & Effects USA, LLC	GA0010048 GA0010775 GA0010945 GA0011011 GA0011038	Hartwell Contra Chi	Hart	Wastewater Resulatory Proera Savannah	NPOCS individual Permit NPOCS Industrial NPOCS (Musicipal NPOCS industrial NPOCS Musicipal NPOCS Industrial NPOCS Musicipal NPOCS Musici	Privately Owned Facility in Effect	2022-01-12	2029-11-01 2017-09-01 2017-11-01 2020-02-01 2022-01-15 2019-05-01 2022-09-01	2004-10-31 2002-08-31 2002-08-31 2002-08-31 2003-08-31 2003-08-30	1411	1411	20	34.325706	-82.941888 81.1468341	29 Pinciaro LaneHartwell, GA 3 NPOES
Trajet Tame Thomass, Crysle (Tame Sarca Wild) Thomass, Crysle (Tame Sarca Wild) Douglassies, Copie (Tame Sarca Wild) Douglassies, Copie (Tame Sarca Variotic) Douglassies, Copie (Tame Sarca Variotic) Douglassies, Copie (Tame Sarca Variotic) Millingsysle, Crysle (Tame Sarca Variotic)	G40031046 G4003101	Colbert Mount Vernon Thomswoon Warner Robins Onglavolle Cettin Cry Rancch Millingeville Evenan Hattwell Carden City Fart Valley Washington Wavenington Wavenington Invitton Invitton Invitton Invitton	Peach	Westerland Readmin Februs Management (CASE District November 2012)		Control Commented Control Cont	2699-03-11 2698-05-14 2698-06-14 2698-06-14 2699-10-21 2697-10-22 2692-01-12 2692-01-12 2692-01-12 2692-01-12 2692-01-12 2692-01-12 2692-01-12 2692-01-12 2692-01-12 2692-01-12 2692-01-12	2022-09-01	2027-08-31	9711 9711 9711 9711 9711 9722 9722 9722	0391 4952 4952 4952 4952 1455 4952 4613 1411 4952 4952 4952 4952 8955	2.0 2.2 4.0 0.014 0.022	22.770876 23.82779 23.578274 23.782565 23.185224 23.801800 23.047045 23.701775 34.725706 23.17258 23.568928 23.568928 23.688158 23.688158 23.688158	-82.598802 -84.2595121 -84.700318 -84.470972 -82.470972 -82.1470972 -82.140904 -82.141888 -81.168741 -82.872205 -82.7409027 -84.740602 -82.212205 -83.212205 -83.212205 -83.212205 -83.212205 -83.212205	MODIFICATION CONTROLLED, CAS DISSOST, CASTIGNIC CONTROLLED CONTROL
Oak View Home, Inc (Oak View Home WPCP)	GA0031208	Waverly Hall	Harris	West Central District - Macon Chattahoochee	NPDES Individual Permit NPDES Municipal NPDES individual Permit NPDES Municipal NPDES individual Permit NPDES Municipal		2029-01-16	2021-08-01 2019-02-01 2017-12-01	2026-07-31 2023-11-30 2022-11-30	8051	8051 8211	0.014	32.688158	-84.740462	119 Oukview St. Waverby Hall, C NPDES 119 Oukview St. Waverby Hall, C NPDES 11481 Hay S7, Invitato, Georal POTW.NPDES
Wikimon County Board of Education (Wikimon County Senior High School WPCP) Wikimon County Board of Education (Wikimon County Elementary School WPCP)	G40091291 G40091305	Irwinton Irwinton	Wikinson	East Central District - Augusta Oconee East Central District - Augusta Oconee	N PDCS Individual Permit NPDCS Municipal N PDCS Individual Permit NPDCS Municipal N PDCS Individual Permit NPDCS Municipal Municipal		2017-11-15 2017-11-15	2017-12-01 2017-12-01 2020-02-01	2022-11-30 2022-11-30 2025-01-31	8211 8211 4952	8211 8211	0.022	32.923466 32.911773	-83.211270 -83.186278 -83.917812	12516 GA Hishway S7. Inwinton POTW,NPDES
ABP Enterprises, LLC (Arbor Village WPCP)	GA0031313 GA0031526	Douglawille	Douglas	Mountain District - Cartestyste - Temessee Mountain District - Atlanta Chattahoochee	NPDES Individual Permit NPDES Municipal	Privately Owned Facility In Effect	2018-08-22			6515	8211 4952 6515	0.021	32.811773 34.770190 33.755327	-84.708645	405 Midway Road, Lot 29, Doy NPDES
Johnson County LTC, LLC (Scott Health & Rehabilitation WPCP) Newman Utilities (Wahoo Creek WPCP)	GA0031551 GA0031721	Adrian Newran	Johnson Cowets	East Central District - Augusta Altamaha Wastewater Regulatory Progra Chattahoochee	NPOCS Individual Permit NPOCS Municipal NPOCS Individual Permit NPOCS Municipal NPOCS Individual Permit NPOCS Municipal Individual State Issued Permit I Land Application System Municipal NPOCS Individual Permit NPOCS Municipal	Privately Owned Facility in Effect Municipality in Effect	2019-05-20 2020-12-09	2019-06-01 2021-01-01 2019-02-01 2021-08-01 2022-07-01	2024-05-31 2025-12-31	9051 7389	9051,8361 7389 4952 4952 4952	0.0067 3.0	32.548366 33.402033	-82.666737 -84.784952	12 Smith St. Adrian. Georgia. 11 NPDES 291 Millard Farmer Industrial BI NPDES
Forsyth, City of (Northeast WPCP) Bryan County Board of Commissioners (Interstate Centre Water Pollution Control Plan	GA0031801 e) GA0220229	Forsyth Pembroke	Monroe Bryan	Wastewater Regulatory Progras Occulgee Coastal District Ogeochee	NPDES Individual Permit NPDES Municipal	Municipal or Water District In Effect Municipal or Water District In Effect	2019-01-17	2019-02-01	2024-01-31	4952	4952	1.4	33.046710	-83.921229	282 Town Creek Road, Forsyth. POTW,NPDES,Pretreatment
Howery Branch, City of (Howery Branch WPCP)	GA0031950		Hall		Individual state Ittued Permit II Land Application system Municipal				2008-03-31	4952	4952	0.095	32.167290	-81.437732	Oracal Parkway, Pembroke, Ger Land Application System
Lenax, City of (Lenax WPCP)		Lenox	Cook	Northeast District - Athens Chattahoochee Southwest District - Albany Suwannee	Individual State Hused Hermit II Land Application System Municipal NPDCS Municipal NPDCS Municipal NPDCS Municipal NPDCS Municipal	Municipal or Water District In Effect Municipality In Effect	2022-06-24 2006-10-17	2022-07-01 2016-11-01	2027-06-30 2021-10-31	4952 4952	4952 4952 4952	0.021 0.065 0.021 0.0067 3.0 1.4 0.095 0.91	32.167290 34.179307 31.269949	-81.437732 -83.930088 -83.479238	Oracal Parkway, Pembroke, Ger Land Application System SS72 Adanta HwyFlowery Brain POTW/NPOES Ole Union RoadLenox . GA 216: POTW/NPOES
Lenox, Cup or (Lenox WorLe) Three Cedars Mobile Home Park WPCP Cochran, City of (Cochran WPCP)	GA0032042 GA0032107	Lenox Powder Springs Cochran	Cook Paulding Bleckley	Northeast District - Athens Chattahoochee Southwest District - Atheny Suwannee Mountain District - Carteroville Coosa Wastewater Regulatory Progras Octologee	Isolokasa Sata sisuae Permit II. Listo Apputation System Municipal NPOSS Individual Permit NPCGS Municipal NPOSS Individual Permit NPCGS Municipal NPOSS Individual Permit NPCGS Municipal NPCGS Individual Permit NPCGS Municipal NPCGS Individual Permit NPCGS Municipal	Associated are Water Classified in Effect Manicipated or Water Classified in Effect Manicipated or Water Classified in Effect Protectively Downed Facility in Effect Protectively Downed Facility in In Effect Manicipated or Water Classified in In Effect I	2022-06-24 2006-10-17 2020-01-15 2027-09-27	2016-11-01 2020-02-01 2017-11-01	2027-06-30 2021-10-31 2025-01-31 2022-10-31	4952 4952 4952 6515 4952	4952 4952 4952 6515 4952	0.095 0.91 0.17 0.014 1.0	32.167290 34.179307 31.269949 33.944087 32.382282	-81.437732 -83.93008 -83.479238 -84.739306 -83.373584	Criscal Parkwaw. Peribrokis. Ge. Land Application System 5572 Adriant NeyGlowery Jann POTW, APPOIS Cite Union Roadcances. Ge. 236: 90TW, APPOIS 2027 Hizen-Acovorth RoadClulla NIPOES 215 W Ballmad Ave, Cochran, G POTW, NIPOES
Wilmons Coarsy found of Endorson (Wilmons Coarsy found to My Action WOY) Wilmons Coarsy found of Endorson (Wilmons Coarsy found to My Action WOY) Wilmons Coarsy found of Endorson (Wilmons Coarsy found on Endorson My Action Work) All Energiess, LC (Mont Finds good Endorson My Action Work) All Energiess, LC (Mont Finds good Endorson My Action Work) Found, Coard Finds and WOY) Found, Coard Finds and WOY) Found, Coard Finds and WOY) Found Coardy Endorson (Wilmons Millor) Coards Coardy (Wilmons Millor) Coards Coardy (Wilmons Millor) Found Coards (Wilmons Millor) Coards Coardy (Wilmons Millor) Found Coards (Wilmons Millor) Found		Lenox Powder Springs Cochran Alma Commerce	Cook Paulding Bleckley Bacon Banks	Northwest District - Albamy Chatshoochee Southwest District - Albamy Soutennee Moursale District - Careeville Cooks Wastewaster Regulatory Progra Cornalgee Coastal District - Beruswick Satilla Wastewaster Resulatory Progra Saussmah	INDIVIDUAL PORTE I ILLIANO PIETRE E LI SICH ADDICENDOS VYUEREN MAINICIPAL INDIVIDUAL PORTE I INDIVIDUALI PORTE I INDIVIDUAL POR	Municipal or Water District in Effect Municipality in Effect Privately Owend Facility in Effect Municipal or Water District Municipality in Effect County Government in Effect	2017-11-15 2017-11-15 2010-01-14 2018-08-22 2009-05-20 2009-01-17 2019-01-17 2019-01-17 2019-01-15 2019-01-15 2019-01-15 2019-01-15 2019-08-13 2019-08-13 2019-05-20	2016-11-01 2020-02-01 2017-11-01 2021-09-01	2024-05-21 2025-12-31 2026-02-21 2026-03-21 2027-06-30 2021-30-21 2027-06-31 2027-30-31 2026-07-31 2026-07-31	4952 4952 4952 6515 4952 4952	4952 6515 4952 4952	0.014 1.0	23.586366 23.402033 23.966730 22.567280 24.179207 23.269280 23.36949 23.36949 23.282282 23.522139 24.362132	-0.7 200-65 -02.665727 -0.7 200-65 -0.3 291229 -0.1 427732 -0.3 293008 -0.2 479228 -0.2 77558 -0.2 2354725 -0.3 24775	ACT Young East Fac Rollshared WINGS ACT Movement of Life Tab on WINGS III Short R. Admin. Carrier, 3.1 MOVES III Short R. Admin. Carrier, 3.1 MOVES III Short R. Admin. Carrier, 3.1 MOVES ACT Town Carrier, 3.1 Movement of Life Tab of L
Leno, L. eg er [Janio W. ev. Cr) There c'en an Modelle House Tark WICE There c'en an Modelle House Tark WICE Alma, City of Jania WICE Alma, City of Jania WICE Sandar County Sound of Commissioners: (Nuclean River WICE) Sanderville, City of Sanderville WICE)	G40050215 G40032051 G40032204	Lenox Powder Springs Cochran Alma Commerce Sandersville Jasper	Cook Paulding Bleckley Bacon Banks Washington Pickens	Northeast District - Albrem Chartahochee Southwest District - Albrem Southwest Montain District - Carteroville Coosa Wastewaster Regulatory Pregra Corrulgee Coastal District - Renweick Satilia Wastewaster Regulatory Progra Occoree Montain District - Casteroville Coosa Montain District - Casteroville Coosa	Nocional Marie Illustra Premior Labo Applicazion-Vystem Municipal Monicipal Marie Illustra Premior Labo Applicazion-Vystem Municipal Monicipal Mon	Municipal or Water Chartet Municipality Privately Danned Facility Privately Danned Facility Municipality Municipality In Office In Office Municipality In Office In O	2022-06-36 2006-10-17 2020-01-15 2027-09-27 2021-08-12 2028-05-14 2021-06-22 2027-09-29	2016-11-01 2020-02-01 2017-11-01 2021-09-01 2021-07-01 2021-07-01	2023-05-31 2026-06-30 2022-03-31	6515 3051 7389 4652 4652 4852 4852 4852 4852 4852 4852 4852 48	4952 6515 4952 4952	0.014 1.0	32,567280 34,179367 31,369949 33,944687 32,362282 31,522139 34,360112 23,991462 34,454623	-81.427722 -81.930088 -82.479228 -84.739306 -82.779584 -82.432727 -82.354715 -82.841469 -84.415855	Cracul Parkwaw, Perst Darks, Gel. Land Application Systems 5372 Addition Heapflowery Bass (2014) 2005 Constitution Residences, Go. 5185 POTOS (2015) Constitution Residences, Go. 5185 POTOS (2015) 2155 Wallenda Alex, Sections, G. FOTWANDES 8184 Radio Station Robbins. G. FOTWANDES 8184 Radio Station Robbins. G. FOTWANDES 5123 Ducana Rd. Ecomerce, G. FOTWANDES 5123 Ducana Rd. Ecomerce, G. FOTWANDES 5124 Ducana Milliance, G. S. FOTWANDES 6140 Northwest Milliance, G. S. FOTWANDES 6150 Northwest Milliance, G. S. FOTWANDES 6150 Northwest Milliance, G. S. FOTWANDES
Lens, c, sy of picols WV-CP Then Cafe Maddle literal Park WPCP Alm, C, by of (Ama WPCP) Bank County (Bank WPCP) Bank County (Bank WPCP) Bank County (Bank WPCP) Bank County (Bank WPCP) Cataloston - Parkawa Wilson & Benne Authority (Bankside WPCP) Cataloston - Parkawa Wilson & Benne Authority (Bankside WPCP) Cataloston - Bankawa Wilson & Benne Authority (Bankside WPCP)	GA0050215 GA0032051 GA0032204 GA0032263	Lenox Powder Springs Cochran Alma Commerce Sanderaville Jasper Extonton Extonton	Cook Paulding Blackley Bacce Banks Washington Pickens Putnam Putnam	Northeast District - Ahams Chatthhoschee Southwest District - Ahams Nawarnee Mourtain District - Ahams Coosa Wastewarter Regulation / Prega Coosa Wastewarter Regulation / Prega Condigee Castal District - Brannevick Salfilla Wastewarter Regulation / Prega Cocone Mourtain District - Cartervoille Coosa Northeast District - Ahams Coonee Northeast District - Ahams Coonee	Norticulus dest Hause Fermin Land Gegensels years Municipal Machigae March 1985 Manipal March 1985 Manipal MSCS Manipal MSCS Studiedael Permit MSCS Manipal MSCS MSCS MSCS MSCS MSCS MSCS MSCS MSC	Municipal or Whiter Chinric In 18 feet in 18 feet Municipality and Seculity in 18 feet in 18 feet Privately Cannel Seculity in 18 feet Municipality in	2022-06-24 2006-10-17 2005-01-15 2007-09-27 2021-08-13 2008-05-14 2021-06-22 2027-09-29 2027-00-10 2027-10-10	2016-11-01 2020-03-01 2017-11-01 2021-09-01 2018-06-01 2021-07-01 2017-11-01	2028-07-21 2028-06-30 2022-20-31 2022-20-31	4952	4952 6515 4952 4952 4952 4952 4952 4952	0.014 1.0	32.991402 34.454623	-82.841469 -84.415855	Closural Parlaman, Premiorito, Can Land Application System Clos Lines Readmanns. Can Allis C Physiol 1995 2017 When American Can Allis C Physiol 1995 2017 When American Baselinia MOSS 2017 When American Baselinia MOSS 2017 When American Baselinia MOSS 2017 When American Commerca C POTRY MOSIS 2013 Chances Ma Commerca C POTRY MOSIS 2013 Chances Ma Commerca C POTRY MOSIS 2013 Chances Ma Commerca C POTRY MOSIS 2014 Chances Confession Commercial C POTRY MOSIS 2014 Montroller Michaelman, C POTRY MOSIS 2014 MO Commerce Commercial Michaelman, C POTRY MOSIS 2014 M
Liston, C. by if Jacks Mr-Cy Allow, C. by if Jacks Mr-Cy Jacks, C. by if Jacks Mr-Cy Selfield, C. by if Jacks Mr-Cy Collesson, C. by if Jacks Mr-Cy Chiston, C. by if Jacks Mr-Cy J	GA0050215 GA0032051 GA0032204 GA0032263	Lenox Powder Springs Cochran Alma Commerce Sanderoville Jasper Estocton Estocton Scotland Chatsworth	Cook Paulding Bleckley Bacon Banks Washington Pickens Putnam Putnam Putnam Autruy	Northwest District - Albers Southwest District - Albers Mounted District - Albers Mounted District - Centrology Mounted District - Centrology Control Mounted District - Centrology Control Mounted District - Centrology Mounted District - Albers Mounted District - Centrology Mounted District - Centrology Mounted District - Albers Mounted District - Mounted Di	Notice 1997	Municipal or Water Charles Municipal or Water Charles Municipal or Water Facility Water Grant Facility Water Grant Facility Municipal or Water Grant Municipal or Water Grant Municipal or Water Charles Municipal or Wate	2022-06-24 2006-10-17 2006-01-15 2017-09-37 2012-08-13 2018-05-14 2018-05-22 2017-08-29 2017-10-10 2017-10-10 2017-10-10 2017-10-10	2016-11-01 2020-03-01 2017-11-01 2021-09-01 2018-06-01 2021-07-01 2017-11-01	2028-07-21 2028-06-30 2022-20-31 2022-20-31		4952 6515 4952 4952 4952 4952 4952 4952	0.014 1.0	32.991402 34.454623	-82.841469 -84.415855	Casa Si Antona. Membraio. An Lind Application System Casa Simon Services. A SIEL POTRY MODEL 2021 Filtram - Assembline Sieder SIEV Wallande Aus, Cectures, COTRY MODEL SIEV Wallande Aus, Cectures, COTRY MODEL SIEV Wallande Aus, Cectures, COTRY MODEL SIEV SIEV SIEVE
Banks Courty Storet of Commissioners (Bushann Risser WOCT) Sanderswitz, Cory of Eastherswitz (WOCT) 100940; City of Unaper WOCT) 100140; City of Unaper WOCT 1001400; City of Unaper WOCT 10014000; City of Unaper WOCT 100140000; City of Unaper WOCT 100140000; City of Unaper WOCT 100140000; City of Unaper WOCT 1	GA050215 GA0322051 GA032204 GA0322203 GA0322271 GA0322244 GA0322402 GA032206 GA032206	Lenox Powder Springs Cochran Alma Commerce Sanderwille Jasper Estorison Estorison Scotland Chatsworth Democest Shellman	Cook Pauding Blacking Blacking Blacking Blacking Blanks Washington Pickens Pickens Pickens Pickens Pickens Telfals Murray Habensham Randolph	Northwest District - Albers Southwest Oberts' - Abary Southwest Oberts' - Abary Moutan's District - Carevoille Cossa Moutan's District - Carevoille Cossa Castad District - Sammerk Southwester Resolution Press Searnan's Waterwarter Resolution Press Searnan's Waterwarter Resolution Press Searnan's Waterwarter Resolution Press Searnan's Montration District - Abars Southwest Costeller - Abars Southwest Costeller - Abars Southwest Costeller - Abars Southwest Costeller - Abars Moutan's District - Abars Moutan's District - Abars Moutan's District - Carevoille Cossa Moutan's District - Carevoille Cossa Moutan's District - Carevoille Costelle Costell	1000 1000	Municipal or Water Children Municipal or Water Children Privately Owned Facility Municipal water Children Municipal water Children Municipal water Children Country Government In Offset Municipality In Offset Municipality Munic	2022-06-24 2006-10-17 2006-01-15 2017-06-27 2012-06-13 2018-06-14 2018-06-22 2017-08-29 2017-10-10 2017-10-10 2017-10-16 2017-10-16 2017-10-16 2017-10-16	2016-11-01 2020-03-01 2017-11-01 2021-09-01 2018-06-01 2021-07-01 2017-11-01	2023-65-21 2023-65-20 2022-85-31 2022-85-31 2022-85-31 2022-85-31 2022-85-31 2022-25-31 2022-25-31	4952 4952 4952 4952	6952 6952 4952 4952 4952 4952 4952 4952,0431 4952,0431 4952 4952 4952	0.014 1.0 0.125 1.75 0.80 0.29 0.275 0.18 1.0 0.4	32.991402 34.454623	-82.841469 -84.415855	Character Section Control Cont
Banks Courty Storet of Commissioners (Bushann Risser WOCT) Sanderswitz, Cory of Eastherswitz (WOCT) 100940; City of Unaper WOCT) 100140; City of Unaper WOCT 1001400; City of Unaper WOCT 10014000; City of Unaper WOCT 100140000; City of Unaper WOCT 100140000; City of Unaper WOCT 100140000; City of Unaper WOCT 1	GA0010215 GA0012051 GA0012204 GA0012271 GA0012244 GA0012065 GA0012065 GA0012065 GA0012065 GA0012065 GA0012065	Lenox Powder Springs Cochran Alma Commerce Sanderwille Jasper Basedon Sasteton Scatland Chatsworth Democrats Swillenan Wigitaulie Clarkscalile	Cook Paulding Blickley Blacco Blanks Washington Pickams Putram Putram Putram Halbenham Randdigh Johnson Halbenham Halbenham	Norhand District - Ahama Southers - A	MICE Student From 19928 . White Student From 199	Macripular invasor District Macripular Macripul	2022-06-24 2066-10-17 2020-01-15 2020-01-15 2021-06-27 2021-06-27 2021-06-27 2021-06-22 2021-06-22 2021-16-10-10 2021-16-10-10 2021-16-10-10 2021-16-10-10 2021-16-10-10 2021-16-10-10 2021-16-10-10 2021-16-10-10 2021-16-10	2006-11-01 2007-02-01 2017-11-01 2017-01-01 2018-06-01 2017-07-01 2017-11-01 2017-11-01 2017-11-01 2017-01-01 2017-01-01 2017-01-01 2017-01-01 2017-01-01 2017-01-01 2018-01-01 2018-01-01	2023-05-21 2026-05-20 2022-35-21 2022-35-21 2022-35-21 2022-35-21 2022-35-21 2022-35-21 2022-12-21 2026-10-31	4952 4952 4952 4952 4959	6952 6952 4952 4952 4952 4952 4952 4952,0431 4952,0431 4952 4952 4952	0.014 1.0 0.125 1.75 0.80 0.29 0.275 0.18 1.0 0.4	32.991402 34.454623	-82.841469 -84.415855	SSI Distracts Mr. Communes. A: POTIVA/JUDGS Fall Limit Foressign Endemails II, 19 (1974) JUDGS Fall Limit Foressign Endemails II, 19 (1974) JUDGS FALL STATE STATE STATE STATE STATE STATE STATE FALL STATE
Basis Courty East of Commissioners (Johan Stew WDC) states, Court (Johan WDC) Lastes, Court (Johan WDC) Lastes, Court (Johan WDC) Lastes, Court (Johan WDC) Lastes, Courty (Johan WDC) Lastes, La	GA0000215 GA0002051 GA0002204 GA0002203 GA0002204 GA0002040 GA0002060 GA0002060 GA0002061 GA0002061 GA0002061 GA0002061 GA0002061 GA0002061 GA0002061	Lenox Powder Springs Cochran Alma Commerce Sandervolle Jasper Estection Gatestion Gatestion Gatestion Gatestion Gatestion Commerce Swightsulle Commerce Commerce Commerce Commerce	Cook Paulding Blickley Blacon Blanks Washington Pickers Pickers Hollan H	Richards Datics: Albami Richards Datics: Albami Richards Datics: Camerolla Richards Datics: Camerolla Richards Datics: Camerolla Richards Datics: Camerolla Richards Datics: Albami Richards Datics: Albami Richards Datics: Albami Richards Datics: Camerolla Richards	WEST Scholar Free Wilder Wild Wilder Wild Wilder Wild Wilder Wild Wilder Wild Wilder W	Managing or Water District Managing or Water Dis	2018-05-14 2013-06-22 2017-06-22 2017-06-20 2017-10-10 2017-10-10 2017-10-10 2017-10-10 2017-12-14 2011-10-20 2009-08-29 2018-12-14 2021-07-19 2021-07-19	2006-11-01 2007-31-01 2007-31-01 2007-31-01 2001-06-01 2001-77-01 2007-31-01 2007-31-01 2007-31-01 2007-31-01 2007-31-01 2007-31-01 2007-31-01 2007-31-01 2007-31-01 2007-31-01 2007-31-01 2007-31-01 2007-31-01 2007-31-01 2007-31-01 2007-31-01 2007-31-01 2007-31-01 2007-31-01	2023-65-21 2023-65-21 2023-23-21 2022-23-21 2022-23-21 2022-23-21 2022-23-21 2022-23-21 2024-23-21 2025-23-21 2025-23-21 2025-23-21 2025-23-21 2025-23-21 2025-23-21 2025-23-21 2025-23-21 2025-23-21 2025-23-21	4952 4952 4952 4952 4952 4959 4952 7011	#952 6515 4852 4852 4852 4853 4853 4853 4853 4853 4853 4853 4853	0.014 1.0 0.125 1.75 0.80 0.29 0.275 0.18 1.0 0.4 1.5 0.745 0.75	34.360132 20.991402 34.464623 32.048110 34.758265 34.579662 31.788233 32.718796 34.611089 34.256357 34.312106	-02.812466 -08.415855 -02.812465 -08.764222 -03.54800 -04.586556 -02.712433 -03.525633 -03.459122	SSI Distracts Mr. Communes. A: POTIVA/JUDGS Fall Limit Foressign Endemails II, 19 (1974) JUDGS Fall Limit Foressign Endemails II, 19 (1974) JUDGS FALL STATE STATE STATE STATE STATE STATE STATE FALL STATE
Basin Carey Board of Commissioning Sindan-Basin WCO) Isalments, Guy (Deligements) WCO) Isalments, Guy (Deligements) WCO) Isalments - Nation Wiles & Earth Audron (Sindan-Basin WCO) Isalments - Nation Wiles & Earth Audron (Sindan-Basin WCO) Isalments - Nation Wiles & Earth Audron (Sindan-Basin WCO) Chrismon, Care of Lindan-Villa WCO) Chrismon, Care of Lindan-Villa WCO) Chrismon, Care of Lindan-Basin WCO) Wiles (Sindan-Basin WCO) Wiles (Sindan-Basin WCO) Chrismon, Care of Maccales WCO) Careston, Care of Maccales WCO) Careston, Care of Maccales WCO) Careston, Care of Maccales WCO) Wiles (Sindan-Basin WCO)	GA0002256 GA00022051 GA00322053 GA00322053 GA0032207 GA0032206 GA0032206 GA0032206 GA0032206 GA0032206 GA0032206 GA0032206 GA0032206 GA0032206 GA0032206 GA0032206 GA0032206 GA0032206 GA0032206 GA0032206 GA0032206	Lenox Powder Springs Cochran Ainna Commerce Sandervolle Jasper Eatenton Eatenton Extention Contraver Contraver Contraver Contraver Contraver Contraver Contraver Contraver Commerce Commerce Eat Dublin Commerce Eat Dublin Commerce	Cook Paulding Blackley Blacco Blanks Washington Pickens Putnam Putnam Putnam Halannham Blanks	Sear Control Offices - August - Owner - Sear Control Offices - August - Owner	WEST Scholar From 19928 - William Scholar Fro	Maclogiaty owns source in other of maclogiaty owns source in other of maclogiaty owns of the maclogiaty in officer of Maclogiaty in other officer of other of other other officer of other other officer of other other other officer of other oth	2018-05-14 2013-06-22 2017-06-22 2017-06-20 2017-10-10 2017-10-10 2017-10-10 2017-10-10 2017-12-14 2011-10-20 2009-08-29 2018-12-14 2021-07-19 2021-07-19	2016-11-01 2017-11-01 2017-11-01 2017-11-01 2017-11-01 2018-06-01 2017-11-01	2013-65-12 2012-65-13 2012-65-13 2012-39-31 2012-39-31 2012-39-31 2012-39-31 2012-39-31 2012-39-31 2016-39-31 2016-39-31 2016-39-31 2016-39-31 2016-39-31 2016-39-31 2016-39-31 2016-39-31 2016-39-31 2016-39-31 2016-39-31	4952 4952 4952 4952 4952 4952 4952 7011 7011 2621	#952 6515 4852 4852 4852 4853 4853 4853 4853 4853 4853 4853 4853	0.014 1.0 0.125 1.75 0.80 0.29 0.275 0.18 1.0 0.4 1.5 0.745 0.75	34.360132 20.991402 34.464623 32.048110 34.758265 34.579662 31.788233 32.718796 34.611089 34.256357 34.312106	-02.812466 -08.415855 -02.812465 -08.764222 -03.54800 -04.586556 -02.712433 -03.525633 -03.459122	SSI Distracts Mr. Communes. A: POTIVA/JUDGS Fall Limit Foressign Endemails II, 19 (1974) JUDGS Fall Limit Foressign Endemails II, 19 (1974) JUDGS FALL STATE STATE STATE STATE STATE STATE STATE FALL STATE
Basin Carey Board of Commissioning Sindan-Basin WCO) Isalments, Guy (Deligements) WCO) Isalments, Guy (Deligements) WCO) Isalments - Nation Wiles & Earth Audron (Sindan-Basin WCO) Isalments - Nation Wiles & Earth Audron (Sindan-Basin WCO) Isalments - Nation Wiles & Earth Audron (Sindan-Basin WCO) Chrismon, Care of Lindan-Villa WCO) Chrismon, Care of Lindan-Villa WCO) Chrismon, Care of Lindan-Basin WCO) Wiles (Sindan-Basin WCO) Wiles (Sindan-Basin WCO) Chrismon, Care of Maccales WCO) Careston, Care of Maccales WCO) Careston, Care of Maccales WCO) Careston, Care of Maccales WCO) Wiles (Sindan-Basin WCO)	GA0002015 GA0002005 GA0002005 GA0002005 GA0002005 GA0002004 GA0002006 GA0002006 GA0002006 GA0002006 GA0002006 GA0002006 GA0002006 GA0002006 GA0002006 GA0002006 GA0002006 GA0002006 GA0002006 GA0002006 GA0002006 GA0002006	Lenox Powder Springs Cochran Alma Alma Alma Cochran Co	Cook Paulding Birckley Birckley Birckley Birckley Birckley Birckley Pickens Putrann Putrann Teifalt Habenham Runddigh Johnson Habenham Birdk Bir	Northwest Collects - Allow Collectorations of the Collects - Allow Collectoration - Allowers Desired - Collectoration - Colle	MICES Selected and Preset 19925. MICES	Maclogiaty owns source in other of maclogiaty owns source in other of maclogiaty owns of the maclogiaty in officer of Maclogiaty in other officer of other of other other officer of other other officer of other other other officer of other oth	2006 05-14 2011 06-52 2 2017 06-29 2017 16-20 2017 16-20 2017 16-20 2017 16-20 2017 16-20 2017 16-20 2018 16-2	2016-11-01 2010-02-01 2017-11-01 2017-11-01 2018-06-01 2018-06-01 2017-11-01 2017-11-01 2017-11-01 2017-11-01 2017-11-01 2017-11-01 2017-11-01 2017-11-01 2017-01-01 2018-01 2018-01 2018-01 2018-01 2018-01 2018-01 2018-01 2018-01 2018-01 2018-01 2018-01 2018-01 2018-01 2018-01 2018-01 2	2013-65-11 2013-65-12 2012-95-11 2012-95-11 2012-95-11 2012-95-11 2012-95-11 2012-95-11 2013-95-11 2013-95-11 2013-95-11 2013-95-11 2013-95-11 2013-95-11 2013-95-11 2013-95-11 2013-95-11 2013-95-11 2013-95-11	4952 4952 4952 4952 4952 4952 4952 7011 7011 7011 7021	#952 6515 4852 4852 4852 4853 4853 4853 4853 4853 4853 4853 4853	0.014 1.0 0.125 1.75 0.80 0.29 0.275 0.18 1.0 0.4 1.5 0.745 0.75	84. 360112 20.901402 34.454623 32.048110 34.75836 34.57661 31.758333 32.718786 34.611089 34.26157 34.363105 35.302757 34.464415 33.302411	-02.812466 -08.415855 -02.812465 -08.764222 -03.54800 -04.586556 -02.712433 -03.525633 -03.459122	SSI Distracts Mr. Communes. A: POTIVA/JUDGS Fall Limit Foressign Endemails II, 19 (1974) JUDGS Fall Limit Foressign Endemails II, 19 (1974) JUDGS FALL STATE STATE STATE STATE STATE STATE STATE FALL STATE
Basin Carey Board of Commissioning Sindan-Basin WCO) Isalments, Guy (Deligements) WCO) Isalments, Guy (Deligements) WCO) Isalments - Nation Wiles & Earth Audron (Sindan-Basin WCO) Isalments - Nation Wiles & Earth Audron (Sindan-Basin WCO) Isalments - Nation Wiles & Earth Audron (Sindan-Basin WCO) Chrismon, Care of Lindan-Villa WCO) Chrismon, Care of Lindan-Villa WCO) Chrismon, Care of Lindan-Basin WCO) Wiles (Sindan-Basin WCO) Wiles (Sindan-Basin WCO) Chrismon, Care of Maccales WCO) Careston, Care of Maccales WCO) Careston, Care of Maccales WCO) Careston, Care of Maccales WCO) Wiles (Sindan-Basin WCO)	GA0002015 GA0002005 GA0002005 GA0002005 GA0002005 GA0002004 GA0002006 GA0002006 GA0002006 GA0002006 GA0002006 GA0002006 GA0002006 GA0002006 GA0002006 GA0002006 GA0002006 GA0002006 GA0002006 GA0002006 GA0002006 GA0002006	Lenco Powder Springs Coulcas Aliza Aliza Aliza Coulcas Aliza Coulcas Aliza Coulcas Cou	Cosk Paddey Backey Backey Backey Backey Backey Backey Backey Pictern P	Member General American Commission Member General Commission Commi	MICES CARRIAGE AND MICES A	Maclogiaty owns source in other of maclogiaty owns source in other of maclogiaty owns of the maclogiaty in officer of Maclogiaty in other officer of other of other other officer of other other officer of other other other officer of other oth	2006 05-14 2011 06-52 2 2017 06-29 2017 16-20 2017 16-20 2017 16-20 2017 16-20 2017 16-20 2017 16-20 2018 16-2	2016-11-01 2010-02-01 2017-11-01 2017-11-01 2018-06-01 2018-06-01 2017-11-01 2017-11-01 2017-11-01 2017-11-01 2017-11-01 2017-11-01 2017-11-01 2017-11-01 2017-01-01 2018-01 2018-01 2018-01 2018-01 2018-01 2018-01 2018-01 2018-01 2018-01 2018-01 2018-01 2018-01 2018-01 2018-01 2018-01 2	2013-65-11 2013-65-12 2012-95-11 2012-95-11 2012-95-11 2012-95-11 2012-95-11 2012-95-11 2013-95-11 2013-95-11 2013-95-11 2013-95-11 2013-95-11 2013-95-11 2013-95-11 2013-95-11 2013-95-11 2013-95-11 2013-95-11	4952 4952 4952 4952 4952 4952 4952 7011 7011 7011 7021	#952 6515 4852 4852 4852 4853 4853 4853 4853 4853 4853 4853 4853	0.014 1.0 0.125 1.75 0.80 0.29 0.275 0.18 1.0 0.4 1.5 0.745 0.75	84. 360112 20.901402 34.454623 32.048110 34.75836 34.57661 31.758333 32.718786 34.611089 34.26157 34.363105 35.302757 34.464415 33.302411	-02.812466 -08.415855 -02.812465 -08.764222 -03.54800 -04.586556 -02.712433 -03.525633 -03.459122	SSI Distracts Mr. Communes. A: POTIVA/JUDGS Fall Limit Foressign Endemails II, 19 (1974) JUDGS Fall Limit Foressign Endemails II, 19 (1974) JUDGS FALL STATE STATE STATE STATE STATE STATE STATE FALL STATE
Basin Carey Board of Commissioning Sindan-Basin WCO) Isalments, Guy (Deligements) WCO) Isalments, Guy (Deligements) WCO) Isalments - Nation Wiles & Earth Audron (Sindan-Basin WCO) Isalments - Nation Wiles & Earth Audron (Sindan-Basin WCO) Isalments - Nation Wiles & Earth Audron (Sindan-Basin WCO) Chrismon, Care of Lindan-Villa WCO) Chrismon, Care of Lindan-Villa WCO) Chrismon, Care of Lindan-Basin WCO) Wiles (Sindan-Basin WCO) Wiles (Sindan-Basin WCO) Chrismon, Care of Maccales WCO) Careston, Care of Maccales WCO) Careston, Care of Maccales WCO) Careston, Care of Maccales WCO) Wiles (Sindan-Basin WCO)	Geographic	Lence Prouder Springs Coulces Management Commerce Sandervalle Salegare Sandervalle Salegare Sandervalle Salegare Sandervalle Salegare Sandervalle Salegare S	Cosk Paudog Paudog Race Race Race Race Race Race Race Race	Member Gerick - About Member Destrick - Gerardin Gerardin Member Destrick - Gerardin	WEST School and Free To 1992 Service S	Maclogiaty owns source in other of maclogiaty owns source in other of maclogiaty owns of the maclogiaty in officer of Maclogiaty in other officer of other of other other officer of other other officer of other other other officer of other oth	2006 05-14 2011 06-52 2 2017 06-29 2017 16-20 2017 16-20 2017 16-20 2017 16-20 2017 16-20 2017 16-20 2018 16-2	2016-1-01 (2016-1-01) (2016-1-	2013-65-11 2013-65-12 2012-95-11 2012-95-11 2012-95-11 2012-95-11 2012-95-11 2012-95-11 2013-95-11 2013-95-11 2013-95-11 2013-95-11 2013-95-11 2013-95-11 2013-95-11 2013-95-11 2013-95-11 2013-95-11 2013-95-11	4952 4952 4952 4952 4952 4952 4952 7011 7011 7011 7021	4952 6515 4952 4952 4952 4952 4952 4952 4952,6611 4952 4952 4952 4952 4952 4952 4952 4952	0.014 1.0 0.125 1.75 0.80 0.29 0.275 0.18 1.0 0.4 1.5 0.745 0.75	84. 360112 20.901402 34.454623 32.048110 34.75836 34.57661 31.758333 32.718786 34.611089 34.26157 34.363105 35.302757 34.464415 33.302411	-02.812466 -08.415855 -02.812465 -08.764222 -03.54800 -04.586556 -02.712433 -03.525633 -03.459122	SSI Distracts Mr. Communes. A: POTIVA/JUDGS Fall Limit Foressign Endemails II, 19 (1974) JUDGS Fall Limit Foressign Endemails II, 19 (1974) JUDGS FALL STATE STATE STATE STATE STATE STATE STATE FALL STATE
Bank Carey Board of Commissions (miles New WCV) Leaders (A., Ord Board of Commissions (Miles New WCV) Leaders (A., Ord Board of Commissions (Miles New WCV) Leaters - Passen Niew & Science Andrew) (miles allow WCV) Leaters - Passen Niew & Science Andrew) Commission (Care of Discharity (Miles New WCV) Leaters (Care of Discharity (Miles New WCV) Leaters (Care of Discharity (Miles New WCV) Miles (Care of Miles New WCV) Miles (Care of Miles New WCV) Commission (Care of Mi	Geodozoris (2005) Geodozoris (Lenco Prouder Springs Coulters Moderate Contract Anderson	Cosk Padding Padding Baron Baron Baron Pichem Piche	MISSINGUES REMARKED YEARS LICENSE Northeast Distort - Albams Cartalhouchee Northeast Distort - Albams Cartalhouchee Castal Distort - Missing Cartalhouchee Mourtain Distort - Albams Cartalhouchee	WEST School and Forms 19925 . White she will be she wi	Maclogiaty owns source in other of maclogiaty owns source in other of maclogiaty owns of the maclogiaty in officer of Maclogiaty in other officer of other of other other officer of other other officer of other other other officer of other oth	2006 05-14 2011 06-52 2 2017 06-29 2017 16-20 2017 16-20 2017 16-20 2017 16-20 2017 16-20 2017 16-20 2018 16-2	2016-1-01 2016-1	2012-66-51 2012-66-51 2012-36-51	4952 4952 4952 4952 4952 4952 4952 7011 7011 2621	6952 6952 6952 6952 6952 6952 6952 6952	0.014 1.0 0.125 1.75 0.80 0.29 0.275 0.18 1.0 0.4 1.5 0.745 0.75	84. 360112 20.901402 34.454623 32.048110 34.75836 34.57661 31.758333 32.718786 34.611089 34.26157 34.361316 35.302757 34.464415 33.302411	-02.812466 -08.415855 -02.812465 -08.764222 -03.54800 -04.586556 -02.712433 -03.525633 -03.459122	SSI Distracts Mr. Communes. A: POTIVA/JUDGS Fall Limit Foressign Endemails II, 19 (1974) JUDGS Fall Limit Foressign Endemails II, 19 (1974) JUDGS FALL STATE STATE STATE STATE STATE STATE STATE FALL STATE
Basic Lorde Board of Commissioning Spalant Base WHO) Lance Court Board (Spalant Base) Lance Court Board (Lance Base)	GeoGODIS GEOCODIS GEO	Lence Pouder Strings Content C	Cosk Paudor Paudor Paudor Bacon Bacon Bacon Bacon Putram P	MISSINGUES REMARKED YEARS LICENSE Northeast Distort - Albams Cartalhouchee Northeast Distort - Albams Cartalhouchee Castal Distort - Missing Cartalhouchee Mourtain Distort - Albams Cartalhouchee	WEST School and Freeze WEST School work with a Washington West School and Freeze WEST Schoo	Money Bay 2015 - 1 miles -	2001 05 24 20 20 20 20 20 20 20 20 20 20 20 20 20	2016-11-01 2016-11-01 2016-11-01 2017-01-01 2017-01-01 2017-01-01 2017-01-01 2017-11-01 2017-11-01 2017-11-01 2017-11-01 2017-11-01 2017-11-01 2017-11-01 2017-11-01 2017-11-01 2017-01 2017-0	3003-66-51 1002-66-50 1002-36-31 1002-3	6952 6952 6952 6953 6959 6959 6952 7011 7011 7011 7011 8952 6952 6952 6953 6953 6953 6953 6953 6953 6953 6953	6152 6152 6152 6152 6152 6152 6152 6152	0.014 1.0 0.135 1.75 0.80 0.37 0.075 0.08 1.0 0.75 0.075 0.075 0.011 0.04 0.07 0.04 0.04 0.04 0.05 0.05 0.05 0.05 0.05	32 0.661423 31 2.664623 31 7.664623 34 7.66465 34 7.76566 31 7.76566 32 7.76666 34 7.76666 34 7.76667 34 7.7667 34 7	-84.24776 -84.41265 -84.41265 -84.74222 -81.54802 -81.54802 -81.54802 -81.55613 -81.55613 -81.65612	THE THE WAS AND ADDRESS OF THE STATE OF THE
Basic Lorde Board of Commissioning Spalant Base WHO) Lance Court Board (Spalant Base) Lance Court Board (Lance Base)	GeoGODIS GEOCODIS GEO	Lence Product Services Control of Communication Communicat	Golden Go	MISSINGUES REMARKED YEARS LICENSE Northeast Distort - Albams Cartalhouchee Northeast Distort - Albams Cartalhouchee Castal Distort - Missing Cartalhouchee Mourtain Distort - Albams Cartalhouchee	WEST School and Preserve 19928 - 19928	Money Bay 2015 - 1 miles -	2001 05 24 20 20 20 20 20 20 20 20 20 20 20 20 20	2016-11-01 2016-11-01 2016-11-01 2017-01-01 2017-01-01 2017-01-01 2017-01-01 2017-11-01 2017-11-01 2017-11-01 2017-11-01 2017-11-01 2017-11-01 2017-11-01 2017-11-01 2017-11-01 2017-01 2017-0	3003-66-51 1002-66-50 1002-36-31 1002-3	6952 6952 6952 6953 6959 6959 6952 7011 7011 7011 7011 8952 6952 6952 6953 6953 6953 6953 6953 6953 6953 6953	6152 6152 6152 6152 6152 6152 6152 6152	0.014 1.0 0.135 1.75 0.80 0.37 0.075 0.08 1.0 0.75 0.075 0.075 0.011 0.04 0.07 0.04 0.04 0.04 0.05 0.05 0.05 0.05 0.05	32 0.661423 31 2.664623 31 7.664623 34 7.66465 34 7.76566 31 7.76566 32 7.76666 34 7.76666 34 7.76667 34 7.7667 34 7	-84.24776 -84.41265 -84.41265 -84.74222 -81.54802 -81.54802 -81.54802 -81.55613 -81.55613 -81.65612	THE THE WAS AND ADDRESS OF THE STATE OF THE
Basic Lorde Board of Commissioning Spalant Base WHO) Lance Court Board (Spalant Base) Lance Court Board (Lance Base)	GeoGO325 GeOGO326 GeOGO3276 GEOGO	Limon Poude Springs Committee Commit	Golden Go	MISSINGUES REMARKED YEARS LICENSE Northeast Distort - Albams Cartalhouchee Northeast Distort - Albams Cartalhouchee Castal Distort - Missing Cartalhouchee Mourtain Distort - Albams Cartalhouchee	WEST School and Freeze St. 1992 School and School and Market St. 1992 School and Freeze St. 1992 Schoo	Modelship of the control of the cont	2001 05 24 20 20 20 20 20 20 20 20 20 20 20 20 20	2006-0-1-0-01 2006-0-0-0-0 2007-0-0-0-0 2007-0-0-0-0 2007-0-0-0-0 2007-1-1-0-0 2007-1-1-0-0 2007-1-1-0-0 2007-1-1-0-0 2007-1-1-0-0 2007-1-1-0-0 2007-1-1-0-0 2007-1-1-0-0 2007-0-0-0-0 2007-0-0-0-0 2007-0-0-0-0 2007-0-0-0	3003-6-0-14 2003-6-0-10 2003-6-0-10 2003-3-9-11 2003-3	6952 6952 6952 6953 6959 6959 6952 7011 7011 7011 7011 8952 6952 6952 6953 6953 6953 6953 6953 6953 6953 6953	6152 6152 6152 6152 6152 6152 6152 6152	0.014 1.0 0.135 1.75 0.80 0.37 0.075 0.08 1.0 0.75 0.075 0.075 0.011 0.04 0.07 0.04 0.04 0.04 0.05 0.05 0.05 0.05 0.05	32 0.661423 31 2.664623 31 7.664623 34 7.66465 34 7.76566 31 7.76566 32 7.76666 34 7.76666 34 7.76667 34 7.7667 34 7	-84.24776 -84.41265 -84.41265 -84.74222 -81.54802 -81.54802 -81.54802 -81.55613 -81.55613 -81.65612	THE THE WAS AND ADDRESS OF THE STATE OF THE
Basic Lorde Board of Commissioning Spalant Base WHO) Lance Court Board (Spalant Base) Lance Court Board (Lance Base)	GeoGODIS GEOCODIS GEOGODIS GEOGODIS GEOGODIS GEOGODIS GEOGODIS GEOGODIS GEOCODIS GEOGODIS GEOGODIS GEOCODIS GEO	Limote Production of Production of Production of Africa Community	Gaste Service	MISSINGUES REMARKED YEARS LICENSE Northeast Distort - Albams Cartalhouchee Northeast Distort - Albams Cartalhouchee Castal Distort - Missing Cartalhouchee Mourtain Distort - Albams Cartalhouchee Mourtain Distort - Cartalhouchee Mourtain Distort - Albams Cartalhouchee	WEST School and Free To 1992 Service South Workshop of Machania Montain Montai	Modelship of the control of the cont	2001 05 24 20 20 20 20 20 20 20 20 20 20 20 20 20	2006-0-1-0-01 2006-0-0-0-0 2007-0-0-0-0 2007-0-0-0-0 2007-0-0-0-0 2007-1-1-0-0 2007-1-1-0-0 2007-1-1-0-0 2007-1-1-0-0 2007-1-1-0-0 2007-1-1-0-0 2007-1-1-0-0 2007-1-1-0-0 2007-0-0-0-0 2007-0-0-0-0 2007-0-0-0-0 2007-0-0-0	3003-6-0-14 2003-6-0-10 2003-6-0-10 2003-3-9-11 2003-3	6952 6952 6952 6953 6959 6959 6952 7011 7011 7011 7011 8952 6952 6952 6953 6953 6953 6953 6953 6953 6953 6953	6152 6152 6152 6152 6152 6152 6152 6152	0.014 1.0 0.135 1.75 0.80 0.37 0.075 0.08 1.0 0.75 0.075 0.075 0.011 0.04 0.07 0.04 0.04 0.04 0.05 0.05 0.05 0.05 0.05	32 0.661423 31 2.664623 31 7.664623 34 7.66465 34 7.76566 31 7.76566 32 7.76666 34 7.76666 34 7.76667 34 7.7667 34 7	-84.24776 -84.41265 -84.41265 -84.74222 -81.54802 -81.54802 -81.54802 -81.55613 -81.55613 -81.65612	THE THE WAS AND ADDRESS OF THE STATE OF THE
Basic Lorde Board of Commissioning Spalant Base WHO) Lance Court Board (Spalant Base) Lance Court Board (Lance Base)	GeoGO325 GeOGO326 GeOGO3276 GEOGO	Lemon and Company Control of	Gaste Services of Control of Cont	MISSINGUES REMARKED YEARS LICENSE Northeast Distort - Albams Cartalhouchee Northeast Distort - Albams Cartalhouchee Castal Distort - Missing Cartalhouchee Mourtain Distort - Albams Cartalhouchee Mourtain Distort - Cartalhouchee Mourtain Distort - Albams Cartalhouchee	WEST School and Freeze 1992 1992 1992 1992 1992 1992 1992 199	Modelship of the control of the cont	2001 05 24 20 20 20 20 20 20 20 20 20 20 20 20 20	2006-0-1-0-01 2006-0-0-0-0 2007-0-0-0-0 2007-0-0-0-0 2007-0-0-0-0 2007-1-1-0-0 2007-1-1-0-0 2007-1-1-0-0 2007-1-1-0-0 2007-1-1-0-0 2007-1-1-0-0 2007-1-1-0-0 2007-1-1-0-0 2007-0-0-0-0 2007-0-0-0-0 2007-0-0-0-0 2007-0-0-0	3003-6-0-14 2003-6-0-10 2003-6-0-10 2003-3-9-11 2003-3	##51 ##52 ##52 ##52 ##55 ##55 ##55 ##50 ##50	600 4 600 4	0.014 1.0 0.135 1.75 0.80 0.37 0.075 0.08 1.0 0.75 0.075 0.075 0.011 0.04 0.07 0.04 0.04 0.04 0.05 0.05 0.05 0.05 0.05	32 0.661423 31 2.664623 31 7.664623 34 7.66365 34 7.76366 31 7.76363 32 7.76366 34 7.76365 34 7.7636 34 7.	-84.24776 -84.41265 -84.41265 -84.74222 -81.54802 -81.54802 -81.54802 -81.55613 -81.55613 -81.65612	THE THE WAS AND ADDRESS OF THE STATE OF THE
Basic Lorde Board of Commissioning Spalant Base WHO) Lance Court Board (Spalant Base) Lance Court Board (Lance Base)	GeoGO325 GeOGO326 GeOGO3276 GEOGO	Lemon of Europe Contract Contr	Cash Section Sectio	MISSINGUES REMARKED YEARS LICENSE Northeast Distort - Albams Cartalhouchee Northeast Distort - Albams Cartalhouchee Castal Distort - Missing Cartalhouchee Mourtain Distort - Albams Cartalhouchee Mourtain Distort - Cartalhouchee Mourtain Distort - Albams Cartalhouchee	WEST School and Present 1992 1992 1992 1992 1992 1992 1992 199	Modelship of the control of the cont	2001 05 24 20 20 20 20 20 20 20 20 20 20 20 20 20	2006 61-001 2007 2007 2007 2007 2007 2007 2007 2	3001-65-14 3002-65-10 3002-65-10 3002-65-10 3002-65-10 3002-65-11	##51 ##52 ##52 ##52 ##55 ##55 ##55 ##50 ##50	6152 6152 6152 6152 6152 6152 6152 6152	0.014 1.0 0.135 1.75 0.80 0.37 0.075 0.08 1.0 0.75 0.075 0.075 0.011 0.04 0.07 0.04 0.04 0.04 0.05 0.05 0.05 0.05 0.05	32 0.661423 31 2.664623 31 7.664623 34 7.66365 34 7.76366 31 7.76363 32 7.76366 34 7.76365 34 7.7636 34 7.	-84.24776 -84.41265 -84.41265 -84.74222 -81.54802 -81.54802 -81.54802 -81.55613 -81.55613 -81.65612	THE THE WAS AND ADDRESS OF THE STATE OF THE
Basic Lorde Board of Commissioning Spalant Base WHO) Lance Court Board (Spalant Base) Lance Court Board (Lance Base)	GROSSIDE	Leann of Long and Lon	Coat Service of Coat Service o	MISSINGUES REMARKED YEARS LICENSE Northeast Distort - Albams Cartalhouchee Northeast Distort - Albams Cartalhouchee Castal Distort - Missing Cartalhouchee Mourtain Distort - Albams Cartalhouchee Mourtain Distort - Cartalhouchee Mourtain Distort - Albams Cartalhouchee	WEST School and Present 1992 1992 1992 1992 1992 1992 1992 199	Modelship of the control of the cont	2001 05 24 20 20 20 20 20 20 20 20 20 20 20 20 20	260-1-100 261-1-		##51 ##52 ##52 ##52 ##55 ##55 ##55 ##50 ##50	600 cm	0.014 1.0 0.135 1.75 0.80 0.37 0.075 0.08 1.0 0.75 0.075 0.075 0.011 0.04 0.07 0.04 0.04 0.04 0.05 0.05 0.05 0.05 0.05	32 0.661423 31 2.664623 31 7.664623 34 7.66365 34 7.76366 31 7.76363 32 7.76366 34 7.76365 34 7.7636 34 7.	-0.4 (1205) -0.4 (ISST Does not A Common C. 6 (1970) (ACM) STATE CONTROL OF THE CON
Base Cacer Bearing of Commissioning injusted laws WHO) Lancetts: A laws and laws WHO Lancetts: A laws in time & Execut Analysis (Institute WHO) Lancetts: A laws in time & Execut Analysis (Institute WHO) Lancetts: A laws in time & Execut Analysis (Institute WHO) Lancetts: Cacer Information WHO) Lancetts: C	GROSSICS GRO	possible of the control of the contr	Galle See See See See See See See See See	MISSINGUES REMARKED YEARS LICENSE Northeast Distort - Albams Cartalhouchee Northeast Distort - Albams Cartalhouchee Castal Distort - Missing Cartalhouchee Mourtain Distort - Albams Cartalhouchee Mourtain Distort - Cartalhouchee Mourtain Distort - Albams Cartalhouchee	Micros M	Manager Mana	2010 40 54 4 54 54 54 54 54 54 54 54 54 54 54 5	2001-1-1-10 2011-10 2011-1-10 2011-1-10 2011-1-10 2011-1-10 2011-1-10 2011-1-10 2011-1-10 2011-1-10 2011-1-10 2011-1-10 2011-1-10 2011-1-10 2011-1	0001-05-13 0001-05-10	602 602 603 603 603 603 603 603 603 603 603 603	600 4 600 4	0.046 1.0 0.135 0.	30.05460 34.66601 32.66602 34.65603 34.575604	-0.4 (1205) -0.4 (SET I Security Control of Communic C. (2017) (2015)
Basic Core Bearing of Commissioning injustice like widt() service Core of pages 45(1) Factories - Assem time & Science Anthrop (Immails 40(1) Factories - Assem time & Science Anthrop (Immails 40(1) Factories - Assem time & Science Anthrop (Immails 40(1) Factories - Assem time & Science Anthrop (Immails 40(1) Factories - Assembly of Commission (Immails 40(1) Factories - Assembly of Commission (Immails 40(1) Factories - Commission (Immails 40(1) Fa	GOODSTATE	ices of Control Contro	Cauching Sealing Seali	MISSINGUES REMARKED YEARS LICENSE Northeast Distort - Albams Cartalhouchee Northeast Distort - Albams Cartalhouchee Castal Distort - Missing Cartalhouchee Mourtain Distort - Albams Cartalhouchee Mourtain Distort - Cartalhouchee Mourtain Distort - Albams Cartalhouchee	NPDES Individual Permit NPDES Municipal General Permit Covered Facility Mining and Processing Facilities Industrial	Money Bayes and Service Control Contro	200 - 60 - 60 - 60 - 60 - 60 - 60 - 60 -	200 - 100 -	100 0 0 0 1 1 1 1 1 1 1 1 1 1 1 1 1 1 1	##51 ##52 ##52 ##52 ##55 ##55 ##55 ##50 ##50	600 cm	0046 1.0 0.15 0.15 0.15 0.15 0.15 0.15 0.15	2. 265400 2. 2654000 2. 2654000 2. 265400 2. 265400 2. 265400 2. 265400 2. 265400 2. 265400 2. 265400 2. 265400 2. 265400 2. 265400 2. 265400 2. 265400 2. 2	-0.4 (1205) -0.4 (SELECTION AND COMMON C. PROPOSITION CONTROL CO
Basic Core Bearing of Commissioning injustice like widt() service Core of pages 45(1) Factories - Assem time & Science Anthrop (Immails 40(1) Factories - Assem time & Science Anthrop (Immails 40(1) Factories - Assem time & Science Anthrop (Immails 40(1) Factories - Assem time & Science Anthrop (Immails 40(1) Factories - Assembly of Commission (Immails 40(1) Factories - Assembly of Commission (Immails 40(1) Factories - Commission (Immails 40(1) Fa	GOODSTATE	Icens of Control Contr	Gaste Service of Control of Contr	MISSINGUES REMARKED YEARS LICENSE Northeast Distort - Albams Cartalhouchee Northeast Distort - Albams Cartalhouchee Castal Distort - Missing Cartalhouchee Mourtain Distort - Albams Cartalhouchee Mourtain Distort - Cartalhouchee Mourtain Distort - Albams Cartalhouchee	NPDES Individual Permit NPDES Municipal General Permit Covered Facility Mining and Processing Facilities Industrial	Money Bayes and Service Control Contro	200 - 60 - 60 - 60 - 60 - 60 - 60 - 60 -	200 - 100 -	100 0 0 0 1 1 1 1 1 1 1 1 1 1 1 1 1 1 1	602 602 603 603 603 603 603 603 603 603 603 603	600 cm	0046 1.0 0.15 0.15 0.15 0.15 0.15 0.15 0.15	2. 265400 2. 2654000 2. 2654000 2. 265400 2. 265400 2. 265400 2. 265400 2. 265400 2. 265400 2. 265400 2. 265400 2. 265400 2. 265400 2. 265400 2. 265400 2. 2	-0.4 (1205) -0.4 (SELECTION AND COMMON C. PROPOSITION CONTROL CO
Basic Core Bearing of Commissioning injustice like widt() service Core of pages 45(1) Factories - Assem time & Science Anthrop (Immails 40(1) Factories - Assem time & Science Anthrop (Immails 40(1) Factories - Assem time & Science Anthrop (Immails 40(1) Factories - Assem time & Science Anthrop (Immails 40(1) Factories - Assembly of Commission (Immails 40(1) Factories - Assembly of Commission (Immails 40(1) Factories - Commission (Immails 40(1) Fa	GOODSTATE	ices of Control Contro	Cashing Services of the Cashin	MISSINGUES REMARKED YEARS LICENSE Northeast Distort - Albams Cartalhouchee Northeast Distort - Albams Cartalhouchee Castal Distort - Missing Cartalhouchee Mourtain Distort - Albams Cartalhouchee Mourtain Distort - Cartalhouchee Mourtain Distort - Albams Cartalhouchee	NPDES Individual Permit NPDES Municipal General Permit Covered Facility Mining and Processing Facilities Industrial	Money Bayes and Service Control Contro	200 - 60 - 60 - 60 - 60 - 60 - 60 - 60 -	200 - 100 -	100 0 0 0 1 1 1 1 1 1 1 1 1 1 1 1 1 1 1	602 602 603 603 603 603 603 603 603 603 603 603	600 cm	0046 1.0 0.15 0.15 0.15 0.15 0.15 0.15 0.15	2. 265400 2. 2654000 2. 2654000 2. 265400 2. 265400 2. 265400 2. 265400 2. 265400 2. 265400 2. 265400 2. 265400 2. 265400 2. 265400 2. 265400 2. 265400 2. 2	-0.4 (1205) -0.4 (SELECTION AND COMMON C. PROPOSITION CONTROL CO
Same Care Search of Commissioning Signature Search (1997) Facinities Assess Search (1997) Facinities (1997) Fac	GROSTICAL	ices of Control Contro	Combined of the combined of th	MISSINGUES REMARKED YEARS LICENSE Northeast Distort - Albams Cartalhouchee Northeast Distort - Albams Cartalhouchee Castal Distort - Missing Cartalhouchee Mourtain Distort - Albams Cartalhouchee Mourtain Distort - Cartalhouchee Mourtain Distort - Albams Cartalhouchee	NPDES Individual Permit NPDES Municipal General Permit Covered Facility Mining and Processing Facilities Industrial	Moneyallay and an office of control of contr	200 - 60 - 60 - 60 - 60 - 60 - 60 - 60 -	200 - 100 -	193 - 5-1 (193 - 5-1) (193 - 5	602 602 603 603 603 603 603 603 603 603 603 603	600 cm	0046 1.0 0.15 0.15 0.15 0.15 0.15 0.15 0.15	2. 265400 2. 2654000 2. 2654000 2. 265400 2. 265400 2. 265400 2. 265400 2. 265400 2. 265400 2. 265400 2. 265400 2. 265400 2. 265400 2. 265400 2. 265400 2. 2	4-2 (2008) 4-3 (2008)	SELECTION AND COMMON C. PROPOSITION CONTROL CO
Base (Lover Board of Commissions of pulsate Base WHO) Factors: A feet of great WHO Factors: A	GOODSTATE GOODST	Eldorado Midand Dalbon Forsyth Canton Athens Dalbonega Athens Pineview Savannah Warreston	Chatham Warren	Member 1961; Alam. Member	MOCIS Indicatal Permit MCCIS MCCIS Marcipal Activities (Service Studies of Section Sec	Management	2010-0-10 2010-0	200 - 100 -	200 - 20 m	#823 #823 #824 #825 #8	400 H	South State of the	20 95-560 38 46-6612 32 548110 36 7-6652 31 7-6655 34 1-56642 32 7-1710 34 1-56642 34 1-	4.0 (1996) 4.0 (1996)	SET TOWN AND ADMINISTRATION OF THE PROPERTY OF
Base (Lover Board of Commissions of pulsate Base WHO) Factors: A feet of great WHO Factors: A	GOODSTATE GOODST	Eldorardo Middard Dalton Forsyth Carton Athens Dalfocnega Athens Ploeview Savannah Warrerdon SUMMERVELLE	Chatham Warren	Member 1961; Alam. Member	MOCIS Modelal Permit MOCIS MOCIS Marcipal Acute Comment Permit Convert Excellent Mocis and efforcation for Eclina Mocis Mocis MoCIS Mocis Modelal Permit MoCIS Modelal Permit MOCIS Modelal Permit MOCIS Mocis Mocis Mocis Mocis Modelal Permit MOCIS Mocis Mocis Mocis Mocis Modelal Permit MOCIS	Management	2010-0-10 2010-0	200 - 100 -	193 - 5-1 (193 - 194 - 1	##21 ##22 ##22 ##22 ##22 ##22 ##22 ##22	400 H	Solid 1.11 1.15 1.10 1.15 1.10 1.15 1.10 1.15 1.15	20 50-500 3	-0.2 (1995) -0.3 (1995) -0.4 (1995) -0.5 (SELECTION AND CONTROL OF PROPERTY AND CONTROL OF PROPE
Base (Lover Board of Commissions of pulsate Base WHO) Factors: A feet of great WHO Factors: A	GOODSTATE GOOD	Eldorardo Middard Dalton Forsyth Carton Athens Dalfocnega Athens Ploeview Savannah Warrerdon SUMMERVELLE	Chatham Warren	Member 1961; Alam. Member	MOCIS Modelal Permit MOCIS MOCIS Marcipal Acute Comment Permit Convert Excellent Mocis and efforcation for Eclina Mocis Mocis MoCIS Mocis Modelal Permit MoCIS Modelal Permit MOCIS Modelal Permit MOCIS Mocis Mocis Mocis Mocis Modelal Permit MOCIS Mocis Mocis Mocis Mocis Modelal Permit MOCIS	Management	2010-0-10 2010-0	2001-101 (2001-201-201-201-201-201-201-201-201-201	200 - 20 m	##23 ##23 ##24 ##	400 H	Solid 10 10 10 10 10 10 10 10 10 10 10 10 10	20 50-500 3	-0.2 (1995) -0.3 (1995) -0.4 (1995) -0.5 (SELECTION AND CONTROL OF PROPERTY AND CONTROL OF PROPE
Same Care Search of Commissioning (Salach Sear WOV) Facilities: A Search Search (Salach Search Sear	GOODSTATE GOODST	Eldorardo Middard Dalton Forsyth Carton Athens Dalfocnega Athens Ploeview Savannah Warrerdon SUMMERVELLE	Chatham Warren	Member 1961; Alam. Member	MOCIS Modelal Permit MOCIS MOCIS Marcipal Acute Comment Permit Convert Excellent Mocis and efforcation for Eclina Mocis Mocis MoCIS Mocis Modelal Permit MoCIS Modelal Permit MOCIS Modelal Permit MOCIS Mocis Mocis Mocis Mocis Modelal Permit MOCIS Mocis Mocis Mocis Mocis Modelal Permit MOCIS	Management	2010-0-10 2010-0	200-100 (200-200))))))))))))))))))))))))))))	193 - 5-1 (193 - 194 - 1	##23 ##23 ##24 ##	400 H	Solid 10 10 10 10 10 10 10 10 10 10 10 10 10	20 50-500 3	-0.2 (1986) -0.4 (SELECTION AND COMMENT OF PROPERTY OF THE PROPE
Same Care Search of Commissioning (Salach Sear WOV) Facilities: A Search Search (Salach Search Sear	GOODSTATE GOODST	Eldorardo Middard Dalton Forsyth Carton Athens Dalfocnega Athens Ploeview Savannah Warrerdon SUMMERVELLE	Chatham Warren	Member 1961; Alam. Member	MOCIS Modelal Permit MOCIS MOCIS Marcipal Acute Comment Permit Convert Excellent Mocis and efforcation for Eclina Mocis Mocis MoCIS Mocis Modelal Permit MoCIS Modelal Permit MOCIS Modelal Permit MOCIS Mocis Mocis Mocis Mocis Modelal Permit MOCIS Mocis Mocis Mocis Mocis Modelal Permit MOCIS	Management	2010-0-10 2010-0	200-100 (200-200))))))))))))))))))))))))))))	193 - 5-1 (193 - 194 - 1	##23 ##23 ##24 ##	400 H	Solid 10 10 10 10 10 10 10 10 10 10 10 10 10	20 50-500 3	-0.2 (1986) -0.4 (SELECTION AND COMMENT OF PROPERTY OF THE PROPE
Base Carrier Based of Commissioning Spalant Base WICH) Factors: A Carrier Based of Commissioning Spalant Based WICH Factors: A Patent Based Ba	GOODSTATE GOODST	Eldorardo Middard Dalton Forsyth Carton Athens Dalfocnega Athens Ploeview Savannah Warrerdon SUMMERVELLE	Chatham Warren	Member 1961; Alam. Member	MOST Selection for Permit MOST Most Selection	Management	2010-0-10 2010-0	200-100 (200-200))))))))))))))))))))))))))))	193 - 5-1 (193 - 194 - 1	##23 ##23 ##24 ##	400 H	Solid 10 10 10 10 10 10 10 10 10 10 10 10 10	20 50-500 3	-0.2 (1998) -0.3 (1998) -0.4 (1998) -0.5 (SELECTION AND COMMENT OF PROPERTY OF THE PROPE
Base (Core Burst of Commissions (pulsate Burs 1987) France, Core of Burst 1987 Franc	GOODSTATE GOOD	Eldorardo Middard Dalton Forsyth Carton Athens Dalfocnega Athens Ploeview Savannah Warrerdon SUMMERVELLE	Chatham Warren	Member 1961; Alam. Member	MOST Selection for Permit MOST Most Selection	Management	2010-0-10 2010-0	200-100 (200-200 (200	200 - 20 m	##23 ##23 ##24 ##	400 H	Solid 1.1 1.15 1.15 1.15 1.15 1.15 1.15 1.15	20 50-500 3	-0.2 (1998) -0.3 (1998) -0.4 (1998) -0.5 (SELECTION AND COMMENT OF PROPERTY OF THE PROPE
Base (Lover) Burstle of Commissions of Spalant Burstle of Strip Files (Lover) Burstle of Strip Factors: A strip burstle of Strip Factors: Carl of Enement WOO! Fac	GOODSTATE GOOD	Eldorardo Middard Dalton Forsyth Carton Athens Dalfocnega Athens Ploeview Savannah Warrerdon SUMMERVELLE	Chatham Warren	Member (1964) August (1964) Au	MOST Selection for Permit MOST Most Selection	Management	2010-0-10 2010-0	200 - 100 -	200 - 20 m	##23 ##23 ##24 ##	400 H 100 H	Solid 1.1 1.15 1.15 1.15 1.15 1.15 1.15 1.15	20 50-500 3	-0.01469 -0.01469	SET I COMMAND AND AND AND AND AND AND AND AND AND
Base (Lover) Burstle of Commissions of Spalant Burstle of Strip Files (Lover) Burstle of Strip Factors: A strip burstle of Strip Factors: Carl of Enement WOO! Fac	GOODSTATE OF THE PROPERTY OF T	Eldorardo Middard Dalton Forsyth Carton Athens Dalfocnega Athens Ploeview Savannah Warrerdon SUMMERVELLE	Chatham Warren	Member (1964) August (1964) Au	MOST Selection for Permit MOST Most Selection	Management	2010-0-10 2010-0	200 - 100 -	200 - 20 - 20 - 20 - 20 - 20 - 20 - 20	##23 ##23 ##24 ##	400 H 100 H	Solid 1.1 1.15 1.15 1.15 1.15 1.15 1.15 1.15	20 50-500 3	-0.01469 -0.01469	SELECTION AND COMMENT OF PROPERTY OF THE PROPE
Base (Core Bearl of Commissions (mighted bear 987)) Factors: A core Bearl of Commissions (mighted bear 987) Factors: A core Bearl of Commissions (mighted bear 987) Factors: A core Bearl of Commissions (mighted bear 987) Factors: A core Bearl of Commissions (mighted bear 987) Factors: Core Bearl of Commissions (mighted bear 987) Factors: Core Bearl of Commissions (mighted bear 987) Factors: Core Bearl of Education (mighted bear 987) Factors: Cor	GOODSTATE	Eldorardo Middard Dalton Forsyth Carton Athens Dalfocnega Athens Ploeview Savannah Warrerdon SUMMERVELLE	Chatham Warren	Member (1964) August (1964) Au	MOST Selection for Permit MOST Most Selection	Management	2010-0-10 2010-0	201-10-10-10-10-10-10-10-10-10-10-10-10-1	1900 - 50 1 1 1 1 1 1 1 1 1 1 1 1 1 1 1 1 1 1	682 662 662 662 662 662 662 662 662 662	400 H	Solid 1.1 1.15 1.15 1.15 1.15 1.15 1.15 1.15	20 50-500 3	-0.20/08/0 -0.20/08/0 -0.20/08/0 -0.20/08/0 -0.20/08/0 -0.20/08/08/08/08/08/08/08/08/08/08/08/08/08	SET TOWN AND ADMINISTRATION OF THE PROPERTY OF
Base (Core Bearl of Commissions (mighted bear 987)) Factors: A core Bearl of Commissions (mighted bear 987) Factors: A core Bearl of Commissions (mighted bear 987) Factors: A core Bearl of Commissions (mighted bear 987) Factors: A core Bearl of Commissions (mighted bear 987) Factors: Core Bearl of Commissions (mighted bear 987) Factors: Core Bearl of Commissions (mighted bear 987) Factors: Core Bearl of Education (mighted bear 987) Factors: Cor	GOODSTATE	Eldorardo Middard Dalton Forsyth Carton Athens Dalfocnega Athens Ploeview Savannah Warrerdon SUMMERVELLE	Chatham Warren	Member (1964) August (1964) Au	MOST Selection for Permit MOST Most Selection	Management	2010-0-10 2010-0	201-10-10-10-10-10-10-10-10-10-10-10-10-1	1900 - 50 1 1 1 1 1 1 1 1 1 1 1 1 1 1 1 1 1 1	682 662 662 662 662 662 662 662 662 662	400 H	Solid 1.1 1.15 1.15 1.15 1.15 1.15 1.15 1.15	20 50-500 3	-0.20/08/0 -0.20/08/0 -0.20/08/0 -0.20/08/0 -0.20/08/0 -0.20/08/08/08/08/08/08/08/08/08/08/08/08/08	SET TOWN AND ADMINISTRATION OF THE PROPERTY OF
Base Carbon Based of Commissioning oligiants laws 1967) Francisco Carbon Based (1989) Francisco National Residential Professional Profess	GOODSTATE GOOD	Eldorardo Middard Dalton Forsyth Carton Athens Dalfocnega Athens Ploeview Savannah Warrerdon SUMMERVELLE	Chatham Warren	Member (1964) August (1964) Au	MOST Selection for Permit MOST Most Selection	Management	2010-0-10 2010-0	201-10-10-10-10-10-10-10-10-10-10-10-10-1	1900 - 50 1 1 1 1 1 1 1 1 1 1 1 1 1 1 1 1 1 1	682 662 662 662 662 662 662 662 662 662		Solid 10 10 10 10 10 10 10 10 10 10 10 10 10	20 50-500 3	-0.20/08/0 -0.20/08/0 -0.20/08/0 -0.20/08/0 -0.20/08/0 -0.20/08/08/08/08/08/08/08/08/08/08/08/08/08	SELECTION AND CONTROL OF PROPERTY OF THE PROPE
Base Carbon Based of Commissioning oligiants laws 1967) Francisco Carbon Based (1989) Francisco National Residential Professional Profess	GOODSTATE GOOD	Eldorardo Middard Dalton Forsyth Carton Athens Dalfocnega Athens Ploeview Savannah Warrerdon SUMMERVELLE	Chatham Warren	Member (1964) August (1964) Au	MOST Selection for Permit MOST Most Selection	Management	2010-0-10 2010-0	2001-101 (1997)	1920 - 5 - 10	682 662 662 662 662 662 662 662 662 662	400 H	Solid	20 50-500 3	-0.20/08/0 -0.20/08/0 -0.20/08/0 -0.20/08/0 -0.20/08/0 -0.20/08/08/08/08/08/08/08/08/08/08/08/08/08	SELECTION CONTROL CONTROL CONTROL SELECTION CONTROL CONTROL CONTROL SELECTION CONTROL CONTROL SELECTION CONTROL SELECTION CONTROL SELECTION CONTROL SELECTION CONTROL SELECTION CONTROL SELECTION SE
Base (Core Burst) of Commission (pulsars bere 1967) Faces (Core Burst) (1969) Faces (Core Burst) (19	GOODSTATE	Eldorardo Middard Dalton Forsyth Carton Athens Dalfocnega Athens Ploeview Savannah Warrerdon SUMMERVELLE	Chatham Warren	Member (1964) A. Marian Control (1964) A. Mari	MOST Selection for Permit MOST Most Selection	Management	2010-0-10 (200 - 100 -	1920 - 5 - 10	682 662 662 662 662 662 662 662 662 662		Solid School Sch	20 50-500 3		SELECTION CONTROL CONTROL CONTROL CONTROL SELECTION CONTROL CONTROL CONTROL SELECTION CONTROL CONTROL CONTROL SELECTION CONTROL CONTROL SELECTION
Same Current Court Section of Commissioning organization (1994). Facilitation: A section of the commission of the commi	GOODSTATE GOOD	Eldorado Midand Dalbon Forsyth Canton Athens Dalbonega Athens Pineview Savannah Warreston	Chatham	Membrand Stock J. Albary. Membrand Stock J. Albary. Gardan Stock J. Albary. Gardan Stock J. Albary. Gardan Stock J. Albary. Market Stock J. Carterion	Modern M	Course (Section 2014) Course (Section 2014) Associated 2014 Associated	2010-0-10 2010-0	201-10-10-10-10-10-10-10-10-10-10-10-10-1	200 - 20 m	##23 ##23 ##24 ##		Solid	20 95-560 38 46-6612 32 548110 36 7-6652 31 7-6655 34 1-56642 32 7-1710 34 1-56642 34 1-	-0.21/00/00 A4 (1975) A5 (SELECTION AND CONTROL OF PROPERTY OF THE PROPE

Cushbert, City of (Cushbert WPCP) Covia Clay LiC Molntyne Facility Bromson, City of (Buck Creek WPCP) Philips Seafood	GA0037269 GA0037257 GA0037435 GA0037320	Cuthbert Mcinture	Randolph Wilkinson	Southwest District - Albany Flint East Central District - Augusta Oconee Mountain District - Carterville Tallapooss Castal District - Bunswick Ogenchee East Central District - Augusta Altamaha	NPDES Individual Permit NPDES Municipal NPDES Individual Permit NPDES Indiutrial	Municipal or Water District in Effect Corporation in Effect Municipal or Water District in Effect Corporation in Effect	2021-11-17 2018-08-15	2021-12-01 2018-09-01	2026-11-30 2022-09-30	4952	4952 1455	0.6	31.765738 32.842027	-84.779075 -83.195423	200 Wall St, Cuthburt, Georgia, POTW,NPDES 107 Macon Balkichten, GA 23 MPDES 512 Pine Brook Dr. Bermen, GA 24 MPDES 5418 Spage Awn NT Tomassed, APOCES
Siremen, City of (Buck Creek WPCP) Phillips Seafood	G40037435 G40037320	Cuthbert McIntyre Enemen Townsend	Randolph Wilkinson Haralson McIntosh	Mountain District - Cartenville Tallapoosa Coastal District - Snanswick Ogsechee	NPGCS Individual Perms NPGCS Municipal NPGCS Individual Perms NPGCS Individual Perms NPGCS Individual Perms NPGCS Municipal NPGCS Individual Perms NPGCS Indiv	Municipal or Water District in Effect Corporation in Effect	2018-08-15 2019-10-21 2017-11-20	2018-09-01 2019-11-01 2017-12-01	2022-09-30 2024-90-31 2022-11-30	4952 2092	4952 2092.5146	0.9 0.0022 0.065	32.942027 33.696190 31.535766	-83.195423 -85.116142 -81.362619 -82.712206	S12 Pine Brook Dr. Bremen. Ger POTW,NPDES 1418 Sapelo Ave NETownsend , NPDES
	G40037338		Washington	East Central District - Augusta Altamaha Southwest District - Albany Filet		Municipal or Water District In Effect Municipal or Water District In Effect				4952 4952	4952 4952 4911	0.065 0.25		-82.712206 -84.725474	GA Havy 231. Hamison, Geomia. POTW, NPOES Lower Rd. Edison. Geomia. 2004 POTW, NPOES
Edison, City of (Edison WPCP) Department of Army, Sasannah District Corps of Engineers (Hartwell Power Plant) Department of the Army. Sasannah District Corps of Engineers (Richard & Russell Power	GA0037427 GA0037516 or Plant GA0037524	Edison Hartwell Elberton Sycamore	Calhous Harr Elbert Turner Decator Fanolin Charkbon Richmond Bartow Laurens Bigun Mitchell Addrous Wheeler Canden Floyd	Southwest District - Albany Fliet Wastewater Regulatory Progras Sasannah Wastewater Regulatory Progras Sasannah Wastewater Regulatory Progras Savannee	N POES Individual Permit NPGES Municipal NPGES Individual Permit NPGES Indiustrial NPGES Individual Permit NPGES Indiustrial	Municipal or Water District In Effect Municipal or Water District In Effect Federal Facility (U.S. Governme in Effect Federal Facility (U.S. Governme in Effect	2003-02-05 2003-05-04 2003-05-04 2003-05-04 2003-05-04 2003-11-12 2003-05-04 2003-11-12 2003-05-06 2003-03-26 2003-03-26	2017-03-01 2029-06-01 2029-06-01 2029-06-01 2029-06-01 2021-03-01 2021-03-01 2021-03-01 2021-03-01	2024-02-29 2025-05-31 2025-05-31 2025-05-31 2025-05-31 2025-05-31 2025-05-31 2025-05-31 2026-05-31 2026-05-31 2026-05-31	4952 2000 4952 4952 4952 4952 4952 4952 4952 4952	4911 4911	0.25 0.828 0.21	31.568849 34.357111 34.025153 31.664522	-84.75/6474 -02.921301 -02.95/54/6 -03.439991 -04.612/54 -04.012/54 -04.012/54 -04.75/202 -01.97/53/0 -02.927/422 -01.36/002 -03.022/66 -03.022/66 -03.022/66 -03.022/66	Galle 12.2 St. Immino Contras (1970/2005) SEEL Adversors Implication (1970/2005) SEEL Adversors Implication (1970/2005) SEEL Adversors Implication (1970/2005) SEEL SEEL SEEL SEEL SEEL SEEL SEEL SEE
	GA3020067 GA0037486	Sycamore Bainbridge	Turner Decatur	Wastewater Resulatory Proera: Suwannee Southwest District - Albany Flint	Individual State Issued Permit II Land Application System Municipal	Municipality In Effect Corporation In Effect	2022-01-20 2020-05-04	2022-02-01 2020-06-01	2027-01-31 2025-05-31	4952 5171	4952 5171,2951	0.092	31.664522 30.896921	-83.638941 -84.613554	College StreetSucamore - GA-21 Land Application System 1601 Spring Creek RoadBainbris NPDES
BECT Measurist, LLC (Balebridge, CA) Blue Ridge, City of Blue Ridge WPCP) Folkstor, City of Folkston, WPCP Welsands) Augusta, City of Is. Measurity WPCP) Bastow County Walson Experiment (Fouthwast WPCP) Bastow County Walson Experiment (Fouthwast WPCP)	GA0027486 GA0027583 GA0027613 GA0027621 GA0027664 GA0027630	Bainbridge Blue Ridge Folkston Augusta Carteruille Rentz Richand Hill Baconton	Fannin Charlton	No stream's resolution virtual substitute in Southwest District. About 19 February Mountain Contact. Canterville Temmune Cantast Control. Canterville Temmune Cantast Control. Canterville Temmune Mountain Control. Canterville Cooks Sair Centrol Chitrict. Augusta Cocone Cantast Control. Southwest Cocone Cantast Control. Southwest Cocone Waterwards Resolution Virtual Rice Cantast Control. Southwest Cocone Cantast Control. Southwest Cocone Cantervilla Cocone Cantervilla Cocone Cantervilla Cocone Cantervilla Cocone Cantervilla Cocone Cantast Cocone Cantast Cocone Cantervilla Cocone Cantast Cocone Cantervilla Cocone Cantast Cocone Cocone Cantast Cocone	Indicate of the Interference Int	Municipality in STRect Courty Construence of STRect in STRect Municipality in STRect States of STRect STRect STREET	2020-11-12 2017-01-31	2020-12-01 2017-03-01	2025-11-30 2022-02-28	4952 4952	5171,2951 4952 4952 4952 4952	1.0 0.8	20.896921 24.892912 20.820408 23.304667 24.122089 22.822475 21.909952 21.366300	-84.305761 -82.023822	242 Windy Riden Ridere - POTW/NPDES Gowen Drive ExtensionFolkstor POTW/NPDES
Augusta, City of (I.B. Messerly WPCP) Bartow County Water Department (Southeast WPCP)	GA0037621 GA0037664	Augusta Cartersille	Richmond Bartow	Wastewater Resulatory Proetal Savannah Mountain District - Cartenville Coosa	NPDCS Individual Permit NPDCS Municipal NPDCS Individual Permit NPDCS Municipal NPDCS Individual Permit NPDCS Municipal	Municipal or Water District in Effect County Government in Effect	2019-05-20 2021-03-26	2019-06-01 2021-04-01	2024-05-31 2026-09-31	4952 4952	4952 4952	46.1 0.1	23.394867 34.132089	-81.975292 -84.789375	1820 Door Barnard Plox. Ausust. NPDES Pass Mine Rd SECartervalle . G. POTW,NPDES
Bartow Courty Water Department (Southwast WPCP) Rectz, Town of (Sectz WPCP) Richmand HB, City of (Serling Creek WRF) Racorton, City of (Baconton WPCP)	GA0037648 GA0037748 GA0037737	Rentz Richmond Hill	Bryan	East Central District - Augusta Oconee Coastal District - Brunswick Ogeechee	NPDES Individual Permit NPDES Municipal NPDES Individual Permit NPDES Municipal NPDES Individual Permit NPDES Municipal	Municipality in Effect Municipality in Effect	2017-04-04 2022-01-20 2019-06-17	2017-05-01 2022-02-01 2029-07-01	2022-04-30 2027-01-31 2024-05-30	4952 4952	4952 4952 4952	0.12 3.0 0.1	32.382475 31.909952	-82.997422 -81.316202	900 Rentz Deoter RdRentz - GA - POTW,NPDGS 1701 Elbow Swamp RdRichmor POTW,NPDGS
	GA0037745		Adkinson	Coastal District - Brumwick Suwannee	NPDES Individual Permit NPDES Industrial		2018-02-27			2493	2493			-83.038268	Sell Landboard Rd. Willacooche NPDES
Alamo, City of (Alamo WPCP) Kingsland, City of (Kingsland WPCP)	GA0037753 GA0037800 GA0037761	Kingsland Engel	Camden	East Central District - Augusta Ocroulgee Coastal District - Brumwick Saint Mary's Mountain District - Carteriville Coosa	N POCS Individual Permit NPOCS Municipal NPOCS Individual Permit NPOCS Municipal NPOCS Individual Permit NPOCS Indiustrial	Municipal or Water District in Effect Municipal or Water District in Effect Corporation in Effect	2022-08-22 2017-08-08 2019-07-23	2017-05-01	2027-08-21 2022-04-30 2024-07-24	4952 4952	4952 4952	0.375 2.2 16.9	32.130726 30.783581	-82.754079 -81.682745	960 S Grove Blud. Kinnsland. Gen NPDCS, Protreatment
Warner Rolling, City of Consigne River WPCP) We're Construction Materials 11.0 (Illian County)	GA0037796 GA0037918	Warner Robins	Houston Girner	Wastewater Resultatory Process Occusigee	NPDES Individual Permit NPDES Municipal NPDES Individual Burnit NPDES Individual Burnit NPDES Individual Burnit NPDES	Municipal or Water District In Effect Brisstells Demod Exciling In Effect	2018-05-30 2017-12-11	2018-07-01 2018-01-01	2023-06-30	4952	4952 4952 4911 4952 5423 3089 8211 4911	3.0 3.61	32.653652 34.745667	-83.597083 -84.417256	100 Perimeter Road, Warner Rr. NPOES 131 Back Champ Bradfillian C NROES
Custom Profiles, Inc. Gordon Crusts Board of Education (Barl Barl Middle School WBCD)	G40037842 G4G278059	Fitzgerald Calbour	Ben Hill Gordon	Southwest District - Albany Suwannee Mountain District - Carterpolite Consu	NPDES Individual Permit NPDES Industrial General Dermit Coursed Section General School Section Municipal	Municipal or Water District in Effect Privately Owned Facility in Effect Corporation in Effect School District in Effect Privately Owned Facility in Effect	2017-12-11	2018-01-01	2022-12-31	E211	3089 8211	0.025	31.702611 34.539887	-83.240583 -84.939127	256 Benjamin H HII Dr SEFitzen NPDES 4153 Berl Burd Road N E Callous General Schaudern
Acquiside. Carry of (Designated and POST) Ophersomy before compared to place of four-source of Correspond Ophersomy before compared to place of Correspond Ophersomy before compared to the Correspond Values of Correspond Control Profiled (L.C. (E) (E) (Correspond Self (L.C. (E)	G4032796 G40327818 G40327842 G40327843 G40327893 G40327993	Alone Inguised Inguis	Houston Gilmer Ben Hill Gordon Heard Chatham Camden Lowndes Tattnall	Montania District Controlle Const Waterstania Saudrich Province Druging Domination District Allery Domination District Allery Saudrich Construction of Construction of Construction of Materstania Saudrich Propie Childronicos Materstania Saudrich Propies Childronicos Materstania Saudrich Propies Materstania Sau	MSCS Indicated and MSCS MSCS MSCS MSCS MSCS MSCS MSCS MSC	Monogule resource Desire Limited Companies on Companies in Billion Compa	2018-05-30 2017-12-11 2017-12-11 2017-12-11 2020-01-15 2021-08-20 2018-06-11 2020-01-14 2017-06-15	2018-03-01 2027-09-01 2027-05-01 2028-03-01 2028-07-01 2028-07-01 2028-07-01 2028-07-01 2028-07-01 2028-07-01 2028-07-01 2028-07-01 2028-07-01	2022-02-28 2027-08-21 2022-08-20 2024-07-21 2022-08-20 2022-12-21 2022-12-21 2025-08-21 2022-08-20 2022-08-20	8211 4911 4226 4952 4952 4952 4911 4911	4911 4226	0.025 0.0748 1.0 0.5 0.174	34. 755096 32. 575092 34. 745091 34. 745091 34. 745091 34. 745091 34. 3733300 35. 0751392 36. 0751392 36. 0751392 37. 085090 37. 1546665 38. 166005 38. 1674564 38. 101577 28. 166005 38. 166005 38. 1674564 38. 101577 28. 166005 38. 166005 38. 166005 38. 166005	-12.7/6079 -11.64776 -13.50766 -13.50766 -14.1725 -14.1725 -14.1725 -14.1725 -14.1725 -14.1725 -14.1726 -14.172	Sell authorized Microsoft MICES, CONT. Sell Science Microsoft MICES, CONT. Sell Science Microsoft Cont. MICES, Contractioned (Edit Sell Seal Microsoft Microsoft MICES, CONT. Edit Sell Science MICES, CONT. Zilla Send Courty Prefix (201) Zilla Send C
Saint Manys, City of (Scrubby Bluff WPCP) Habira, City of (Habira WPCP)	GA0037931 GA0037974	Saint Marys Hahira	Camden Lowndes	Coastal District - Brumwick Saint Mary's Wastewater Regulatory Progra: Suwannee	NPDES Individual Permit NPDES Municipal NPDES Individual Permit NPDES Municipal	Privately Owned Facility In Effect Municipality In Effect Municipality In Effect Municipal or Water District In Effect	2020-01-14 2017-06-15	2020-02-01 2017-07-01	2025-06-31 2022-06-30	4952 4952	4226 4952 4952 4952	0.5 0.174	30.751785 30.982812	-81.645036 -83.276849	Haddock Road Saint Marve . GJ POTW,NPDES SSR S Hall St, Hahira, Georgia, 2 POTW,NPDES
Glennville, City of (Glennville WPCP) Oglethorpe Power Corporation (Smarr Energy Facility)	GA0037982 GA0038059 GA0038067	Glennville Forsyth	Tattnall Monroe	Coastal District - Brunswick Altamaha Wastewater Regulatory Proess Octologee	NPDES Individual Permit NPDES Municipal NPDES Individual Permit NPDES Industrial	Municipal of water Lattert in street Municipality in Stiffect Privately Owend Facility in Stiffect Privately Owend Facility in Stiffect Municipality in Stiffect Privately Owend Facility in Stiffect In Stiffect Privately Owend Facility in Stiffect	2022-06-23 2020-09-22	2022-07-01 2020-11-01	2027-06-30 2025-30-31	4952 4911	4952 4911		31.907905 32.983998	-81.921880 -83.847050	600 Pecan Religionnylle - GA 30 - POTW/NPDES 1077 Rumble Referrath - GA 31 - NPDES
Generals, Cup of James and WCJ Generals Parker (Copper and Speech Sering Sealing) Performance, Cup of Personal Sering Sealing (Sealing Sealing Sea	GA0038067 GA0038075	Cedartown Pinehunt	Microne Polik Doolly Mitchell Jeff Davis Gwinnett Coffee Addragon Evans Chatharn Addragon Columbia	Mountain District - Cartenville Coosa West Central District - Macon Ocrosigne	NECT SINIMALAR PRINTE NOTCS Assembly NECT SINIMALAR PRINTE NOTCS ASSEMBLY NECT SINIMALAR PRINTE NOTCS ASSEMBLY	Privately Owned Facility In Effect Municipality In Effect	2003-06-22 2003-06-22 2003-06-22 2003-06-14 2003-06-06 2003-12-37 2007-06-36 2003-07-11 2003-03-06 2003-11-19	2005-03-01 2005-18-01 2005-05-01 2008-05-01 2008-06-01 2007-06-01 2007-06-01 2007-06-01 2007-08-01 2008-08-01	2025-30-31 2025-30-31 2025-30-31 2022-00-30 2025-00-31 2025-31-31 2026-31-31 2026-65-31 2026-65-31 2026-65-31		4911 4911 4952 4911 2421 4952 2668 2673,2293 4952	0.0096 0.0218 0.12 0.792 0.00250 60	33.950801 32.194665	-85.279784 -83.748174	GET THE AND
Sawega Energy Resources LLC Thompson Harwoods, Inc.	GA0038075 GA0038083 GA0038113	Baconton Hazlehurst	Mitchell Jeff Davis	Wastewater Regulatory Program Flint Coastal District - Brumswick Satilla	NPDES Individual Permit NPDES Industrial NPDES Individual Permit NPDES Industrial	Privately Owned Facility In Effect Corporation In Effect	2018-09-14 2020-08-20	2018-10-01 2020-09-01	2023-09-30 2025-08-31	4911 2421 4952 2548 2673 4952 4952 4952 4952 4952 4952 4952 4952	4911 2421	0.792 0.00250	31.386925 31.849551	-84.081111 -82.550241	2237 Hatcher Hill Rd. Bacceton NPDES 600 Baxley HwyHazlehumt . GA. NPDES
Gwinnett County Board of Commissioners (F. Wayne Hill WRC) Pilgrim's Pride Corporation (Feed Mill)	GA0038130 GA0038296	Buford Ambrose	Gwinnett Caffee	Wastewater Resulatory Proera Chattahoochee Coastal District - Brunswick Satilla	NPDES Individual Permit NPDES Municipal NPDES Individual Permit NPDES Indiustrial	Municipal or Water District In Effect Corporation In Effect	2021-12-17 2017-06-26	2022-01-01 2017-07-01	2026-12-31 2022-06-30	4952 2048	4952 2548		34.058903 31.574264	-84.016176 -82.984597	3276 Buford Dr. Buford, Georei POTW,NPDES 1025 Ambrose RdAmbrose , GA. NPDES
Cady Bag Company, LLC Claston, City of (Claston WPCP)	G4038113 G4038130 G4038296 G4038318 G4038351 G4038356	Pearson Claxton	Adkinson Evens	Coastal District - Snunswick Satilia Coastal District - Snunswick Ogeechee	NPDES Individual Permit NPDES Industrial NPDES Individual Permit NPDES Municipal	Priviletary Lorents Scaleby in Effect Corporation in Effect in Effect Municipality in Effect i	2021-05-11 2021-02-09	2021-05-01 2021-03-01	2026-05-31 2026-02-28	2673 4952	2673,2393 4952	0.1338 0.52 3.0	31.301572 32.174837	-82.853257 -81.904407	41 Project CirclePearson - GA 2: NPDES 204 West Railroad StreetClasto POTW/NPDES
Savannah, City of (Crossroads WPCP) Pearson, City of (Pearson WPCP)	GA0038334 GA0038342	Savannah Pearson	Chatham Atkinson	Coastal District Savannah Coastal District - Brunswick Satilla	NPDES individual Permit NPDES Municipal NPDES individual Permit NPDES Municipal	Municipal or Water District in Effect Municipality in Effect	2020-11-19 2021-08-13 2017-05-25	2020-12-01 2021-09-01 2017-06-01	2024-05-31 2026-08-31 2022-05-31	4952 4952	4952 4952 4952	0.90 0.3	32.149735 31.285602	-81.182207 -82.865221	Guittream Road, Savannah, Ge POTW,NPDLS 482 Waste Water LanePearson POTW,NPDLS
Clayton County Water Authority (Shoal Creek WRF)	G40038369	Apping Hampton	Clayton	Wastewater Resulatory Proeral First	NPDES Individual Permit NPDES Municipal	Municipal or Water District In Effect	2016-08-15		2021-08-31	4952		4.4	33.408627	-84.383121	
Clayton County Water Authority (W.R. Casey WRF & Hule Constructed Wetlands) Atlanta Sand & Supply Company (Hudson Sand Mine)	GA0038423 GAG100029	Syron	Peach	West Central District - Macon Occulgee	NPDES Individual Permit NPDES Municipal General Permit Covered Facility General Sand and Gravel Industrial	Municipality in Effect Privately Owned Facility in Effect Privately Owned Facility in Effect	2021-02-19 2020-07-14	2021-03-01 2020-09-01 2029-06-01	2026-02-28 2025-08-31	9652 9842	4952 1442 0291 4952 4911 259,2819	24 8.6	32.685429	-80.271975 -83.720375	688 Flint River Risionexboro . G. POTW,NPDES,Pretreatment 1220 Smith Roselliunon . GA 215 General Sand and Gravel
Tom Meeks O'Steen Farm Pembroke, City of (Pembroke WPCP)	GAG920003 GA0038377	Pembroke Fembroke	Bryan Markinston	Coastal District - Brusswick Ogeochee	General Permit Covered Facility General LAG AFO (200 to 2000) industrial NPDCS Induskual Permit NPDCS Municipal NPDCS Induskual Permit NPDCS	Privately Owned Facility in Effect Municipality in Effect	2017-09-18 2017-09-18	2017-10-01	2022-09-30		4952 4952	0.35	32.172161 32.172161	-82.983662 -81.623662	1794 State Petrologia, GA 21: POTENTIAN STATE ST
Ten Medic O'Clean Sam Herbisch, CCP of Phenbask WHO! Service Service	GA0038377 GA0038407 GA0038458 GA0038512 GA0038521	Suwanee	Forsyth Carroll	Wisinewater Readstory Norma State Wisinewater Readstory Norma State Wisinewater Readstory Norma Consigne Cassal States - Summit Seate Cassal States - Summit Seate Gassal States - Summit Seate Mayoran States - Cassal States - Summit Seate Mayoran States - Aparts Seate Mayoran States - Summit Seate Mayoran	General Free Learner Learner Learner Learner Learner Learner	Privately Custed a Scalety Municipality Acidity Privately Custed Scalety Privately Custed Scalety In Stiffect Privately Custed Scalety Privately Custed Scalety Privately Custed Scalety In Stiffect Privately Custed Scalety In Stiffect Municipality Municipality Municipal or Whater Classific Municipal or Whater Classific Municipal or Whater Classific In Stiffect Municipal or Whater Classific In Stiffect	2009-02-11 2017-09-18 2022-01-11 2021-08-20 2028-03-10 2028-03-10 2028-03-27 2021-05-19 2028-03-20 2028-03-20	2017-30-01 2022-23-01 2021-29-01 2018-10-01 2018-04-01 2018-04-01 2018-05-01 2018-03-01	2024-03-31 2022-08-30 2027-08-21 2026-08-31 2022-03-31 2022-03-31 2023-03-31 2024-05-31 2023-03-21 2023-03-21	3589 6515	3589,2819 6515	0.35 0.088 0.0125 0.033 0.0095	33.515169 32.665439 31.624709 32.177361 33.09661 34.067133 35.52668 32.113412 34.099428 33.087154 31.795991 34.087482	-84.159141 -85.063380	D2000M beddern CALL Commit date of order D100 Committee CALL Commit date of order D100 Committee CALL Committee CALL Committee CALL D100 COMMITTEE CALL COMMITTEE CALL COMMITTEE CALL D100 COMMITTEE CALL COMMITTEE CALL COMMITTEE CALL D100 COMMITTEE CALL COMMITTEE CALL COMMITTEE CALL COMMITTEE CALL D100 COMMITTEE CALL COMMITTEE CAL
Fuji Vegetable OII, Inc Cherokee County Water & Sewerage Authority (Fizzerrald Creek WFCP)	G40038521 G40038555	Savannah Woodstock	Chatham Cherokee	Coastal District - Brumwick Savannah Mountain District - Carternville Coosa	NPDES Individual Permit NPDES Industrial NPDES Individual Permit NPDES Municipal	Privately Owned Facility in Effect Municipality in Effect	2018-02-27 2021-05-19	2018-04-01 2021-06-01	2023-03-31 2026-05-31	2079 4952	6515 2079 4952	0.0095	32.113412 34.099428	-81.140901 -84.447093	120 Brampton Rd, Sawannah, G. MPDES 260 Coleman Bluff DrWoodsto POTW.MPDES
Waynesboro, City of (Brier Creek WPCP) Riceboro, City of (Riceboro WPCP)	GA0038466 GA0038491	Waynesboro Riceboro	Burke Liberty	Wastewater Regulatory Progras Savannah Coastal District Ogeochee	NPDES Individual Permit NPDES Municipal NPDES Individual Permit NPDES Municipal	Municipal or Water District In Effect Municipal or Water District In Effect	2019-05-20 2018-02-16	2019-05-01 2018-03-01	2024-05-31 2023-02-28	4952 4952	4952 4952	2.0 0.35	33.087154 31.759991	-81.996692 -81.458336	SQ1 Woodland Rd. Wavnesborc POTW,NPQES 793 Barrington Ferry Rd, Ricebo POTW,NPQES
Forsyth County Department of Water & Sewer (Dick Creek WRF) Atlanta, City of (West Area CSO)	GA0038563 GA0038644	Suwanee Atlanta	Forsyth Fulton	Wastewater Resulatory Proess Chattahoochee Wastewater Resulatory Proess Chattahoochee	NPDES Individual Permit NPDES Municipal NPDES Individual Permit NPDES Municipal	Municipal or Water District In Effect Municipality In Effect	2018-11-16 2015-08-19		2023-11-30 2020-08-31	4952 4952	4952 4952	0.76 85	34.087492 33.825962	-84.154012 -84.453924	SSSS Launel Springs ParlewaySus POTW Multiple LocationsAtlants . GA: POTW_NPOES
Lavonia, City of (Lavonia WPCP) Chatham Water Litility Sanctuary Cove at St. Andrews Sound WRF)	GA0038644 GA0038661 GA3030797	Lavonia Waverly	Franklin Camden	Wastewater Regulatory Progra: Saxannah Coastal District - Brunswick Satilia	NPDES Individual Permit NPDES Municipal Individual State Issued Permit II Land Application System Municipal	Municipality In Effect Privately Owned Facility In Effect	2021-01-14 2021-02-19	2021-02-01 2021-03-01	2026-01-31 2026-02-28	4952 4952	4952 4952	1.32 0.13	34.423432 31.108148	-83.119027 -81.592654	13G Allen Fann RoadLavonia , G. POTW,NPDES Dover Bluff Road, Waverly, GA. Land Application System
Ergon Auphalt & Emulsions, Inc. Forsyth County Department of Water and Sewer (Fowler WRS)		Savannah Cumming	Chatham Forsyth	Coastal District Savannah Mountain District - Cartenville Chattahoochee		Privately Owned Facility in Effect Municipal or Water District in Effect	2018-10-09 2022-02-17	2018-11-01 2022-03-01	2023-10-31 2022-11-30	4911 2889 6515 2079 4932 4952 4952 4952 4952 4952 4952 2961 4952 2961 4952	6952 6952 6952 2951 4952 6952 6952 6952 6952	0.13 0.06 7.5 6	32.105579 34.153828	-81.136430 -84.213699	14 Foundation Dr. Savannah, Gr. NPDCS 4050 Caroliene WavCummine. C POTW,NPDCS
Douglasville-Douglas County Water & Sewerage Authority (South Central WPCP) Kamin, LLC (Sandersville Mine Pits)	GA0038709 GA0038717	Douglaville Sandersville	Douglas Washington	Wastewater Regulatory Progra: Chattahoochee Wastewater Regulatory Progra: Savannah	NPDES Individual Permit NPDES Municipal NPDES Individual Permit NPDES Industrial	Municipal or Water District In Effect Privately Owned Facility In Effect	2021-01-22 2021-04-30	2021-02-01 2021-05-01	2026-00-31 2022-11-30		4952 0212		33.646345 32.968725	-84.753224 -82.823307	SADD Fouts MII Rd. Doudstrolle POTW,NPDES SID Beck BlvdSandersuille . GA: NPDES
Form, County Supervised of Water St. Sever Black New WIST, Mother, County Office And SCSS Confinent Water Wist, And SCSS Confinent Water Wist, Section of the Assert Scott WIST) Confinent Water Wist, Section of the Assert Scott WIST, Sepan Angular As County Section and Scott And Scott Scott WIST, Sepan Angular As County Section and Section of the Assert Scott WIST, Section Scott Section Wist, Section and Section Section WIST, Section Scott Section Wist, Section Section WIST, Section Scott Section WIST, Water, County Wist, Section Section WIST, Market, County Wist, Section Section Section WIST, Market, County Wist, Section Se	GA0338706 GA0338706 GA0338717 GA0338713 GA0338713 GA0338716 GA0338750 GA0338776	Same of Control of Con	Clipton Peuch Coffee Repe Repe Repe Repe Repe Repe Repe	Wisinwater Readings Version Chattebouchee Wisinwater Readings Version Chattebouchee American Chattebouchee Cassal Direct - Sevension Service Gassal Direct - Sevension Service Moveman Studyet Community Commission Moveman Studyet Community Community Moveman Studyet Community Moveman Studyet Community Moveman Studyet Community Moveman Service Moveman	MICES Selected and Member 1995 (1994) Michael and Mich	Association of the Company of the Co	2005-08-19 2005-08-19 2002-01-14 2002-02-19 2008-10-09 2002-02-17 2002-01-22 2002-08-20 2002-10-31 2008-00-26 2009-02-11	2015-09-01 2021-03-01 2021-03-01 2021-03-01 2021-03-01 2021-03-01 2021-03-01 2021-13-01 2021-13-01 2021-13-01 2021-13-01 2021-13-01 2021-13-01	2006-01-30 2006-01-31 2006-01-31 2006-02-28 2022-39-31 2022-11-30 2026-01-31 2022-11-30 2026-30-31 2021-09-30 2022-12-03	4952 4952 4952 4952 4952	4952 4952	2.8 0.5 1.0	33.855602 34.42342 31.108148 32.105579 34.151828 33.66534 32.966735 31.755993 32.57780 32.799139 34.050217	-84.17975 -81.70075 -81.50046 -81.70075 -81.50046 -81.50	SSES_CONTENT STORM TO A STORM TO
Madison, City of (Indian Creek WRF) Millen, City of (Millen WPCP)	GA0038741 GA0038750	Madison Millen	Morgan Jenkins	Northeast District - Athens Oconee East Central District - Augusta Ogeechee	NPDES Individual Permit NPDES Municipal NPDES Individual Permit NPDES Municipal	Municipal or Water District In Effect Municipal or Water District In Effect	2019-02-11 2019-10-21 2017-02-08	2019-03-01 2019-11-01	2022-12-03 2024-10-31 2022-02-28	4952 4952	4952 4952 4952	1.0 0.95 4.0	33.547860 32.799139	-83-491239 -81-953500	SSBD Indian Creek Road, Madio POTW Hev. 25 South, Millen, Georaia, POTW,NPDES
Winder, City of (Cedar Creek WPCP) KaMin, LLC (Sandersville Plant)		Winder Sandersville		Northeast District - Athens Oconee Wastewater Resulatory Proeta Oconee	NPDES Individual Permit NPDES Municipal NPDES Individual Permit NPDES Individual		2017-06-15			4952 9455	1455			-83.722345 -82.811043	431 Miles Patrick RdWinder - Gr POTW,NPDES 530 Back BlvdSandersille - GA : NPDES
Addit, LLC (Loadensials Resp.) Best Missenbook, Cut of plant Westwards WOCF) Extra Missenbook, Cut of plant Westwards WOCF) Convert County Water & Saverage Authority (Desearchian) WOCF) Falled County Saverage of Commissioners (Coupressed Seat WOCF) Frailing County Seat and of Commissioners (Coupressed Seat WOCF) Francisch County Seat Water & Gover Commission (End 20 WOCF) Dissenbook (County Seat Water & Gover Commission (End 20 WOCF) Dissenbook (County Seat Water & Seat Commission (End 20 WOCF) Dissenbook (County Seat Water & Seat Commission (End 20 WOCF) Dissenbook (County Seat Water & Seat County Seat Woch) Foreign County (County Seat Water & Seat County Seat Woch) Foreign County (County Seat Water & Seat Seat Woch)	GA0038814 GA0038857	Port Wentworth Braselton	Chatham Jackson	Coastal District - Brunswick Savannah Wastewater Resulatory Proets Oconee	NPDES Individual Permit NPDES Municipal NPDES Individual Permit NPDES Municipal		2021-09-10 2019-04-11	2017-07-01 2021-09-01 2029-05-01 2029-05-01 2021-09-01 2021-06-01 2021-06-01 2021-03-01 2021-08-01 2021-08-01 2021-08-01 2021-08-01 2021-08-01	2022-06-20 2026-09-20 2024-04-20 2022-05-21 2022-05-21 2022-06-21 2022-06-20 2022-11-20 2022-06-20 2022-11-20 2022-11-20 2022-11-20	9655 4952 4952 4952 4952 4952 4952	4952 4952 4952 4952 4952 4952 4952 4952	2.0 2.54 2.0	32.205210 34.099088 33.347234	-81.173563 -83.788193	Schlass Mandensteilunk, d.c. Middle Schlass Middle
Coweta County Water & Sewerage Authority (Shenandoah WPCP) Fulton County Public Works Department (Johns Creek Environmental Campus WRF)	GA0038822 GA0038831	Newran Roswell	Cowets Fulton	Wastewater Resulatory Proera: Flint Wastewater Resulatory Proera: Chattahoochee	NPDES Individual Permit NPDES Municipal NPDES Individual Permit NPDES Municipal	Musicipal of Waster Dates on Street Support Street Musicipal of Waster Dates on Street Support Street Str	2020-01-17 2017-08-24	2020-02-01 2017-09-01	2022-05-31 2022-08-31	4952 4952	4952 4952	2.0 15	33.976784	-84.726136 -84.266987	IS19 Poolar Rd. Newman. Geon POTW,NPDLS BLOO Holcomb Bridse Rd. Rosw POTW,NPDLS
Brunswick-Glynn County Joint Water & Sewer Commission (Exit 29 WPCP)	GA0038938	Brunswick	Glynn	Was bewards relabelation from a set. Was sheared Relabelation from a Charthhoochee Mountain Desister - Cartervolle - Charthhoochee Adoutain Desister - Cartervolle - Charthhoochee Gestal Discriter - Bentravolle - Costa Mountain Desister - Cartervolle - Costa Mountain Desister - Cartervolle - Costa Mountain Discriter - Cartervolle - Charthhoochee Wastewarder Resealation from Susuannee Mountain Discriter - Cartervolle - Costa	NISOS kródukal Perenti. NIFOS Municipal NIFOS Municipal NIFOS kródukal Perenti. NIFOS Municipal NIFOS Municipal NIFOS Municipal Perenti. NIFOS Municipal NIFOS Municipal NIFOS Municipal NIFOS Municipal Perenti. NIFOS Municipal NIFOS Municipal NIFOS Municipal Perenti. NIFOS Municipal NIFOS Municipal NIFOS Municipal NIFOS Municipal Perenti. NIFOS Municipal NIFOS Municipal Perenti. NIFOS Municipal NIFOS Municipal NIFOS Municipal Perenti. NIFOS Municipal NIFOS Municipal NIFOS Municipal Perenti. NIFOS Municipal NIFOS	Municipal or Water District In Effect	2017-08-34 2017-05-03 2018-06-20 2017-10-25 2017-10-25 2012-02-17 2016-07-29 2018-12-14 2017-11-21	2018-05-01	2023-04-30	4952	4952	1.5	23.974784 23.984622 23.19244 24.994271 24.058917 23.204800 22.27770 24.301051	-81.582424	391 South Port Plv. Brunswick. POTW
Foreight County Department of Water and Sewer (Fowler & Shakerag WRF) Nashellis - Charl Markellis MRCM	GA0038946 GA0038954	Suwanee Suwanee	Forsyth Desires	Mountain District - Cartenville Chota Mountain District - Cartenville Chattahoochee	NPOES Individual Permit NPOES Municipal NPOES Individual Permit NPOES Municipal	County Government In Effect	2017-10-25 2022-02-17	2022-03-01	2022-04-30 2022-04-30		4952 4952	0.15	34.058917 34.058917	-85.008699 -84.114791	COM VARIAN ROSEL DISTOR, GARD VOLW, RIPOLS SAS Kemp RESumance, GA 300. POTW, NPOLS MARKET CARROLL COMPANY COMP
Nathalle, City of (Nathalle WRCP) Paulding County Water System (Upper Sweebwater WRF) Settendown Public Utility, LLC (Hampton Creek WRF)	GA0039365 GA0038890 GA0038903	Villa Rica Cummine	Paulding Enrouth	Mountain District - Cartenville Chattahoochee Mountain District - Cartenville Cooss	NPOCS individual Permit NPOCS Municipal	Municipal or Water District in Effect	2018-12-14 2017-11-21	2019-01-01 2017-12-01	2023-12-31	4952 4957	4952 4952,1623	1.75 0.3 0.45	33.787770 34.301051	-84.903380 -84.903955	9542 Villa Rica Hwy. Villa Rica. I POTW, NPGS 6325 Manneten Gelf Club Delru MRGS
Google, LLC Arlanta Churd IB M. Clauton Librar Creak & South Bluer WDCS	G40038920	Lithia Springs Atlanta	Douglas Eultro	Wastewater Resulatory Proms Chattahoochee Wastewater Resulatory Droms Chattahoochee	NPDES Individual Permit NPDES Industrial NPDES Industrial NPDES Manifold	Privately Owned Facility In Effect Musicipal or Water District In Effect	2019-09-17 2023-03-10		2024-09-30	4952 4952 4952 7274 4952 4952 4952 4952 2048 4952 2048 4952 4952	7374			-84.583658 -84.456921	200 Riverside Parkway SWLIshir NPDES 2440 Bellen Board MWHitelera - BOTTW MSDES
Georgia, L.C. of J.M. Copyris, 1907, Order 5.5. April 1908. Allers, Copyris (J.M. Copyris), 1907, Order 5.5. April 1909. Link, Copyris (J.M. WOCP) Janes Hauser, Copyris (J.M. WOCP) Account, Copyris (J.M. WOCP) A	GA0039012 GA0039021 GA0039039	Acworth Lula	Paulding Hall	Wassewater Rendatory Promis Chatthocuches Moutania District - Centrespoil Coose Moutania District - Centrespoil Coose Moutania District - Centrespoil Coose Moutania District - Alberta Contrabuches Contrabuches Management Rendatory Promis Salamania Wassewater Rendatory Promis Salamania Wassewater Rendatory Promis Albarnaha	NIGES Geldukal Permit NIGES Antonio Indiantial NIGES (Scholdus Permit NIGES CANADA (Scholdus Per	Municipal or Water District in Effect Municipal or Water District in Effect Municipal or Water District in Effect	2003-03-17 2003-03-10 2003-03-08 2003-03-08 2003-03-11 2003-03-22 2003-06-25 2003-13-31 2003-06-10 2002-08-24	2018-12-01 2019-04-01	2022-66-20 2022-11-20 2024-03-21 2024-03-20 2024-02-20 2024-02-20 2024-02-20 2025-05-20 2025-03-21 2025-03-20 2025-03-20	4952 4952	4952 4952 4952	188 1.5 0.375	34.068256 34.414937	-84.768887 -83.689398	200 Immedia Perlawa SILIZION MISCS 2000 Internal Review SILIZION MISCS 2000 Internal Review Internal SILIZION MISCS dischi Internal Central C. Link Gen POTRI/MISCS dischi Internal Central C. Link Gen POTRI/MISCS SILIZION DIN BION CENTRAL CONTROL CENTRAL SILIZION CONTROL CONTROL CENTRAL SILIZION CONTROL CONTROL CENTRAL SILIZION CONTROL CONTROL CENTRAL SILIZION CONTROL CONTROL CONTROL SILIZION CONTROL CONTROL SILIZION CONTROL CONTROL SILIZION SILIZION CONTROL SILIZION SILIZIO SILIZION SILIZIO
Saint Manys, City of (Point Peter WPCP) Columbia Farms of Georgia. Inc	GA0039039 GA0039047 GA0039098	Saint Marys Comer	Camden Madison	Coastal District - Brunswick Saint Mary's Wastewater Resulatory Progras Savannah	NPDES Individual Permit NPDES Municipal NPDES Individual Permit NPDES Indiustrial	Municipal or Water District In Effect Industrial In Effect	2019-04-11 2019-02-11	2019-05-01 2019-03-01	2024-04-30 2024-02-29	4952 2048	4952 4952 2048 4952 4952 4941	4.0 0.017	30.761543 34.055333	-81.548044 -83.096511	300 North River Causeway. Sair POTW/NPOES SS Cooper Rd. Corner. Georgia. NPOES
Arcade, City of (Arcade WIFF) Sealindore. City of (Yarn Grandy Creek WPCP)	GA0039098 GA0039110 GA0039225 GAGG40152 GA1040037	Jefferson Swainsboro	Jackson Emanuel	Wastewater Resulatory Progra Occree Wastewater Resulatory Progra Altamaha	NPDES Individual Permit NPDES Municipal NPDES Individual Permit NPDES Municipal	Municipal or Water District In Effect Municipality In Effect	2020-09-22 2020-06-25	2020-10-01 2020-07-01	2024-07-31 2025-06-30	4952 4952	4952 4952		34.040232 32.582444	-83.526606 -82.315997	Holiday Cemetery Rdiefferson - POTW/NPOSS 574 Industrial WaySwainsboro - POTW/NPOSS
Gainerville, City of (Riverside WTP) Interfor, Inc.	GAGG40152 GA0M0037	Gaineruille Bloomingdale	Hall Effingham	Wastewater Resulatory Progras Chattahoochee Coastal District - Brumwick Saxamah	General Permit Covered Facility General Water Treatment Plant Municipal Individual State Issued Permit II Land Application System Industrial	Municipality in Effect Corporation in Effect	2020-12-31 2019-04-10	2021-01-01 2029-05-01	2025-12-31 2024-04-30			3.0 20 0.017	34.336712 32.146321	-83.830992 -81.386496	2120 Riverside Dr.Gainesulle . G. General Water Treatment Plant 911 Old River Rd. Biocominedale Land Application System
GRP Franklin Renewable Energy Facility CARBO Ceramics, Inc. (McIntyre Plant) Tennille, City of City of Tennille WWFP)	GA0039292 GA0039331 GA0039357	Cameraille Mc Intyre	Cautham Jackson Cowets Fatene Fatene Fatene Gene Gene Gene Gene Gene Gene Gene	Wintewater Resulatory Proema Savannah East Central District - Augusta Oconee East Central District - Augusta Oconee	MOST Machael Month Most Most Month	Alwaropate of Water During to Britter Copramision of Teaching Teac	2021-09-24 2021-08-23 2022-08-22	2020-04-01 2018-04-01 2018-04-01 2018-05-01 2023-03-01 2020-10-01 2020-07-01 2021-01-01 2021-10-01 2021-10-01 2021-09-01	2026-09-30 2026-09-30 2027-08-31	4911 3295 4952	4911 3295 4952	1.50 0.025	33.92318 34.090266 34.416937 30.741563 34.050232 34.050232 32.52444 34.316732 32.166321 34.77638 32.87258 32.92241	41.17563 41.701313 44.701313 44.701313 44.70703 41.103324 41.10332 41.10333 44.10333 44.00365 44.10333 44.00365 44.10333 44.00365 44.10303 44	VII LICENSIA MARCHINE MARCHINE LA REPORTATION SYSTEM 3665 WHINNEY STOCK CHEMICAL IN NOCES 2205 Whiteley Radio Linters. CA 2 NOCES 121 Table Stimulia CAS 2008 POTTU, NOCES 121 Table Stimulia CAS 2008 POTTU, NOCES
	GA0045934	Tennille Deepstep	Washington	Wastewater Regulatory Progras Oconee	NPDES Individual Permit NPDES Municipal NPDES Individual Permit NPDES Indiustrial	Industrial In Effect	2018-09-05	2018-10-01		4952 3455		.45 82.3	33.032438	-82.821283 -82.959332	121 Taxlor StTennille - GA 21081 POTW,NPDES 956 Veal Rd. Decoteo. Georgia NPDES
Cumming, City of (Betheleiew Road WPCP) Hawkinville, City of (North WPCP) Adairwille, City of (North WPCP)	GA0046019 GA0046027	Cumming Hawkinsville	Forsyth Pulaski	Wastewater Resulatory Proma Chattahoochee Wastewater Resulatory Proma Occulgee	NPDES Individual Permit NPDES Municipal NPDES Individual Permit NPDES Municipal	Municipal or Water District in Effect Municipal or Water District in Effect	2017-05-11 2019-02-07	2017-06-01 2019-03-01	2022-05-31 2024-02-29 2026-06-30	4952 4952	4952 4952 4952	8 1.0	34.196355 32.306803	-84.189286 -83.471227	460S Environmental Campus R: POTW,NPDES 700 Industrial Boulevard, Hawki POTW,NPDES
Adakryolle, City of (North WPCP) Hanson Aggregates Southeast, LLC (Fayette Co. Quarry)	GA0046035 GA0046060	Adairsville Tyrone	Forsyth Pulseld Bartow Fayette Habenham Clarke Wiles Walter White Washington Thomas Gordon	Mercanical feducino Place Original Mercanical Feducino Place Original Feducino	NPDES Individual Permit NPDES Municipal NPDES Individual Permit NPDES Industrial	Municipality in Effect Corporation in Effect Privately Owned Facility in Effect	2021-06-18 2018-02-13	2021-07-01 2018-03-01	2026-06-30 2022-04-30	1465 4952 4952 4952 1463 2381 1463 9159 2299 2391 1465 4952 9959 4952	4952 3423	1.0	34.390832 33.498859	-8.1 190296 -82.471227 -84.941101 -84.585239 -83.55266 -82.356644 -82.765212 -85.268772 -82.785000 -82.812790 -84.048807 -84.788121	600 Well, All Tomaton German Well's STORMAN STATE AND ST
Harmon Aggregatus Southeaut, LLC (Hayster Co. Quarry) Harmon Aggregatus Southeaut, LLC (Habersham Quarry) Harmon Aggregatus Southeaut, LLC (Habers Quarry) Tigrall, Town of (Tigrall WKCP) Shaw industries, Lsc. (Plants IS	GA006060 GA006086 GA006032 GA006041 GA006205	Athens	Habenham Clarke	Mountain District - Cartenville Chattahoochee Northeast District - Athens Oconee	NISCS: Individual Permit NIFOS: Individual Per	Corporation Corpor	2018-02-13 2018-04-17 2012-09-24 2012-07-20 2010-08-25 2010-07-10 2018-07-23 2016-05-25	2018-03-01 2018-05-01 2021-10-01 2021-08-01 2020-08-01 2030-08-01 2018-09-01 2018-09-01	2022-04-20 2024-04-30 2026-09-30 2026-07-21 2025-08-31 2025-08-31	3281 1423	5423 3281 5423 9299 2299	1.0	23.498259 24.579436 23.954365 23.954365 23.85087 24.877368 24.56526 25.96526 20.963871	-83.552846 -83.336444	500 Did Habenham Mill Rd, De. NPDES 1300 Winterville RdAthens. GA. NPDES
Tignal, Town of (Tignall WPCP) Shaw industries, Inc. (Plants SI & SP)	GA0046205 GA0046202	Tigrall Chickamauga	Wilker Walker	Northeast District - Athens Savannah Mountain District - Cartenville Tennessee	N POES Individual Permit NPOES Municipal N POES Individual Permit NPOES Industrial N POES Individual Permit NPOES Industrial	Municipal or Water District in Effect Privately Owned Facility in Effect	2021-07-20 2020-08-25	2021-08-01 2020-09-01	2025-09-31 2025-08-31	9199 2299	9199 2299 3281	1.0 0.078 0.04752 11.63	33.960497 34.877398	-82.756212 -85.268772	117 Jane Hill RoadTimal - GA 3 NPOCS 12454 N Highway 27Chickama: NPOES
Long Mountain Quarry Imerys Clays Inc. (Plot Flant) Ochlocknee, Town of (Ochlocknee WPCP)	GA004G329 GA004G370	Sandersville Colifornia	Washington	Wastewater Resulatory Proess October	NPDES Individual Permit NPDES Industrial NPDES Industrial NPDES Industrial NPDES Municipal	Privately Couned Facility in Effect	2018-07-23 2018-07-23	2018-09-01 2018-09-01	2023-08-31 2021-09-30	3261 3655	1455 4952	0.6 0.05	32.966208 32.966208	-82.812790 -82.812790	201 Kaolin Rd. Sanderskielde Ger NPOES
Fairmourt, City of (Fairmourt WPCP)	GA0046355 GA0046451	Fairmount	Gordon	Mountain District - Cartervelle Coosa	NPDCS Individual Permit NPDCS Municipal NPDCS Individual Permit NPDCS Municipal	Municipality in Effect	2021-10-20 2021-01-19	2021-11-01		9999	9999 4952 0241	0.2		-84.708131	25G US 411 SEpairmount , GA: POTW,NPGS
Fairmann, Cut of Enternature 1970 / Contents Lancing Manual Severage Authority (Base Carel MICV) Contents Lancing Manual Severage Authority (Septembrilla Authority (Septembri	GAG046400 GA0046400	Woodstack Wayserbors Cleveland Savarrah Hawkinvolle Riccon Estrian Bolingtrole Carrellon Sandervolle Riccbors Mc (righe Waysross Kennessaw Conyen Riccon	Gerden Cherokee Burke Burke White Chatham Pulaski Effingham Dodge Monroe Carroll Washington Liberty Wilkinson	East Central District - Augusta Savannah Mountain District - Cartamolia Chattabourhan		Privately Owned Facility In Effect	2019-02-11	201-19-01 2021-03-01 2021-03-01 2021-03-01 2021-03-01 2021-03-01 2021-12-01 2021-12-01 2021-12-01 2021-01-01 2021-01-01	2025-02-31 2024-03-31 2024-03-21 2022-03-28 2026-08-31 2022-08-31 2022-08-31 2022-13-30 2022-13-31 2022-13-31				34.136429 33.126845 34.648628 31.983031	-84.567925 -82.881222 -82.894010 -82.21893 -82.472294 -81.201139 -81.893300 -85.079400 -82.979462 -84.22559 -83.21679 -83.265663	2007-04-01 Elevanor G. (1970) NOSA (1970) Proceedings (1970) General (A 160) 1800 Aug Marian (1970) General (A 160) Aug Marian (1970) General (A 160) Aug Marian (1970) General (1970) Genera
Savannah, City of (Georgetown WPCP) Milliamworth & Vine Commen		Savannah Maakimulla	Chatham	Coastal District - Snanswick Ogeechee Washawater Remistron Drown Ormilese	NFCCS Individual Permit NFCCS Municipal NFCCS Individual Permit NFCCS Individu	Municipality in Effect Shoutely Demod Exciling in Effect	2021-08-25 2017-08-28 2019-05-20 2017-11-07 2020-10-26 2020-12-31 2022-04-01	2021-09-01	2026-08-31	7011 4952 2021 4952 4952 4952 4952 1023 1023 1025 2050 2055 4011 4052 2051 2051 4052 2051 4052 2051 4052 4052 4052 4052 4052	4952 2621,3296 4952 4952 1623	2.45	31.983031 32.399534	-81.231893 -83.477394	54 Beaver Run DrSavannah - GA POTW/APDES 105 Industrial Bludsinskinnville - NRDES
Rincon, City of (Rincon WPCP) Eastman, City of (Susar Creek WPCP)	GA0066126 GA006642 GA006685 GA006558 GAG640065	Rincon Eastman	Effingham Dodge	Coastal District Savannah Southwest District - Albany Occulere	NPDES Individual Permit NPDES Municipal NPDES Individual Permit NPDES Municipal	Municipal or Water District in Effect Municipal or Water District in Effect	2019-05-20 2017-11-07	2019-06-01 2017-12-01	2024-05-31 2022-11-30	4952 4952	4952 4952	1.0 1.8 3.0 12.0	22.299574 22.287014 22.176522 22.949100 33.595670 22.961233 23.742940 22.852257	-81.201139 -83.180060	SOO Ackerman Road. Rincon, Gr. POTW, NPOES GA Herhaw 117, Eastman, Geo. POTW, NPOES Portreatment
Hanson Aggregates Southeast, LLC (Monroe County Quarry) Carroliton, City of (Carroliton WTP)	GAGG4006S	Bolingbroke Carrollton	Monroe Carroll	West Central District - Macon Ocrasigne Wastewater Resulatory Proess Taliapoosa	NPDES Individual Permit NPDES Industrial General Permit Covered Facility General Water Treatment Plant Municipal	Corporation in Effect Municipality in Effect	2020-10-26 2020-12-31	2020-11-01 2021-01-01	2025-90-31 2025-12-31	1423 1623	5423 1623	3.0 12.0	32.949100 33.595670	-83.803300 -85.079410	4956 Hishway 41 SouthBolinebs NPDES 1006 N Park Sciamoliton - GA 3 General Water Treatment Plant
Thiele Ksolin Company (Hodges Impound) SNF Holding Company (Riceboro)	GA0046540 GA0046582 GA0046621	Sandersville Riceboro	Washington Liberty	Wastewater Resulatory Proma Oconee Coastal District - Brumwick Ogeochee	NPDES Individual Permit NPDES Indiustrial NPDES Individual Permit NPDES Indiustrial NPDES Individual Permit NPDES Indiustrial	Corporation in Effect Corporation in Effect	2022-04-01 2021-12-28 2019-05-08	2022-06-01 2022-01-01 2029-06-01	2022-05-31 2026-12-31 2023-02-28	1455 2899	1455 2890,2869 1455	0.5 0.137	32.961233 31.742940	-82.978442 -81.432559	618 Kaolin RdSanderoelle , GA 1 CSO Premit NPDES 1 Chemical Plant Rillicabons - 6 NPDES 1277 Dedick Rollic Intro. GA : NPDES
BASF Corporation (McIntyne Pits) CSX Transportation, Inc. (Rice Yard)	G40046680	Mc Intyre Waycross	Wilkinson Ware	Wastewater Resulatory Proess Oconee Coastal District - Brunswick Satilia Mountain District - Cartenyille Coosa	NPDES Individual Permit NPDES Industrial NPDES Individual Permit NPDES Industrial	Corporation In Effect Corporation In Effect	2021-07-20	2021-08-01		1455 4011	4011	0.22		-83.231979 -82.365463	
Cobb County Water System (Northwest WRF) Bio-Lab, Inc.	G40046761 G40046779	Kennesaw Conyers	Ware Cobb Rockdale	Mountain District - Cartenville Coosa	N POES Individual Permit NPOES Municipal NPOES Individual Permit NPOES Indiutrial NPOES Individual Permit NPOES Indiutrial	County Government in Effect Privately Owned Facility in Effect	2016-11-15 2018-05-30	2016-12-01 2018-07-01	2021-11-30 2023-06-30	4952 2899	4952 2899,2819	12 0.0258	34.047526 33.672027	-84.656512 -84.045318	2740 Hidrway 202 Niferentaw POTW,NPDES 1700 Did Covintion New SW. C. NPDES 427 Did Naturale South, Nicro. NPDES
Georgia-Pacific Savannah River LLC Kimberly-Clark Corporation (LaGrange Mill)	GA0046973 GA0046914	Rincon Lagrange	Effingham Troup	Coastal District Savannah West Central District - Macon Chattahoochee	NPDES Individual Permit NPDES Industrial NPDES Individual Permit NPDES Industrial	Privately Owned Facility in Effect Privately Owned Facility in Effect	2022-01-12 2019-05-08	2022-01-15 2019-06-01	2024-04-30 2024-05-31	2621 2297	3621 2297		32.330758 33.002223	-81.201274 -85.037737	437 Old Asseuta South, Rincon. NPDES 1300 Orchard Hill Rd. Laeranse. NPDES
Fulton County Public Works Department (Little Bear Creek WPCP)	GA0066914 GA0067023 GA0067104 GA0067129 GA0067147	Chattahoochee Hills	Fulton	Wastewater Resulatory Proess Chattahoochee	NPOSS Individual Permit NPOSS Individual Permit NPOSS Individual Permit NPOSS Municipal NPOSS Model	Municipality in Effect Municipal or Water District in Effect	2019-05-08 2021-04-20 2017-11-15 2020-07-17 2019-02-27	2019-06-01 2021-05-01 2017-12-01 2020-08-01 2019-03-01	2022-11-30	4952	2297 4952 4952 4952 4952	0.099 0.1 0.200 2.24	33.558148	-84.699598	705 Risoline Brook Trace. Chatt POTW,NPGES
Bio Lab, Inc. Georgia Profici Searonal Risert LC Georgia Profici Searonal Risert LC Manner, City of Meets New Copy Mail Manner, City of Meets New Copy Dates Copy of Disease New Copy Dates Copy of Disease New Copy Dates Copy of Disease New Copy Marrare, Copy of Disease New Copy Profice City of Biosenvirgidas Negation New Copy Profice City of Biosenvirgidas Negation New Copy Advances Occupied Profice New Copy Marrare Copy of Biosenvirgidas Negation New Copy Advances Occupied Searon Profice New Copy Advances Occupied Searon Profice New Copy Marrare Copy of Biosenvirgidas Negation New Copy Advances Occupied Searon Profice New Copy Marrare Copy of Biosenvirgidas Negation New Copy Profice Copy of Biosenvirgidas New Copy of Biosenvirgidas Negation New Copy of Biosenvirgidas New Copy	GA0047139 GA0047147 GA0047171	Lagrange Mexic Chattahocchee Hills Dillard Augusta Monroe Pooler Carteruille Fost Stewart	Richmond Walter	Castal Obrida Search State Control Obrida Was Cestal Statics - Chemistro Charahocobe Mouralin Statics - Chemistro Consistence Consta Chemistro Consistence Consta Chemistro Consistence Constant Statics - Chemistro Constant	NISCS: Individual Permit NIFCS: Individual Permit NIFCS: Individual Permit NIFCS: Municipal NIFCS: Municipal NIFCS: Individual Permit NIFCS: Individual	Corporation In Officer County County County Provided Prov	2009-02-27 2009-02-27	2020-08-01 2019-03-01 2018-08-01	2023-06-30 2023-06-30 2024-06-30 2024-06-31 2026-06-30 2022-11-30 2025-07-21 2024-02-39 2023-07-31	4952 4952	4952 4952 4952	U.AU 2.24 3.4	23.002223 34.472157 23.558148 34.978148 33.212135 23.81701 22.110191 34.164095	-84.481353 -81.943256 -83.67****	1300 Orchwed Will Ed. Lamans. MIDES 1500 Parts Charles Editholis — SPUTWARDES 705 Resilves Brook Trace. ROPHWARDES Terremonde Lamans (Lamans Port POTWARDES 1101 Bernock Mill Ed., (August, POTWARDES 1200 Bernock Mill Ed., (August, POTWARDES 2200 Belleward, Jahonson, Gen POTWARDES
Pooler, City of (Bioomingdale Regional WPCP) Allatoons Operations Project (Allatoons Dam Road)	GA0047066 GA0047074	Pooler Carteruille	Chatham Bartow	Coastal District - Brunswick Ogeechee Mountain District - Cartersville Coosa	NPDES Individual Permit NPDES Municipal NPDES Individual Permit NPDES Individual Permit NPDES Industrial	Municipality in Effect Federal Facility (U.S. Governme in Effect	2018-07-12 2022-01-20 2020-03-06	2022-02-01 2020-04-01	2027-06-31 2025-03-31	4952 4952 7999	4952 7999	3.3 0.01	32.110191 34.164095	-81.263663 -84.728071	Winskie RoadPooler - GA 21322 POTW,NPDES 512 Allatoona Dam Rd SECurber NPDES
Hinesalle, City of (Fort Sewart WPCP) Douglaville-Douglas County Winter & Sewerage Authority (Sweetwater Creek WPCP)	G40047180	Fort Stewart Douglanville	Liberty Douglas	Coastal District Ogrechee Wastewater Resulatory Proess Chattahoochee	NPDES Individual Permit NPDES Municipal NPDES Individual Permit NPDES Municipal					4952 4952	4952 4952			-81.608271 -84.632433	Hero Road Fort Sowart. Georg POTW,NPOES 15GS Roberts REDouataville. 6 POTW,NPOES
Douglasville-Douglas County Water & Sewerage Authority (Sweetwater Creek WPCP) Fitzgerald Water, Light & Bond Commission (C.A. Newcomer) Colquitt, City of (Colquitt WPCP)	GA0047201 GA0047236 GA0047252	Fitzgerald Colquitt	Ben Hill Miller	Wastewater Regulatory Progra: Suwannee Southwest District - Albany Flint	MSCS shokada Hendi MSCS s	Municipality Municipality Municipality In Effect Municipality In Effect Municipality Municipality In Effect Municipality In Effect Municipality In Effect In	2021-01-22 2006-08-15 2021-07-20 2029-06-17	2016-09-01 2021-08-01	2021-08-31 2026-07-31			3 6.0 .5	23.705624 21.680521 21.174947 21.902062	-83.247547 -84.741691	201 Edward Rd, Fitzgerald, Geo. POTW,NYOES 34 Marchaw DriveColquitt, GA 3982TW,NYOES
Smithville, City of (Smithville WPCP) Marshallville, City of (Marshallville WPCP)	G40047422	Smithville Marshallville	Lee Macon	Southwest District - Albany Flint West Central District - Macon Flint	NPDES Individual Permit NPDES Municipal NPDES Individual Permit NPDES Municipal	Municipal or Water District In Effect Municipality In Effect	2029-06-17 2020-06-16	2019-07-01 2020-05-01	2024-06-30 2025-04-30	4959 4952 1623 1659 2273 3273 3221	4959 4952 1623	0.12 0.15	31.902062 32.443143	-84.246334 -83.940141	Cemetary Street, Smithylle, Ge. POTW/NPDES,Pretreatment SOR South StreetMamballylle . POTW/NPDES
Oil-Ori Corp of GA Argos Ready Mix, LLC (Alphanetta Concrete Plant)	G40047511 G40047601	Ochlocknee Alpharetta	Thomas Fulton	Southwest District - Albany Ochlockonee Mountain District - Atlanta Chattahoochee	NPDES Individual Permit NPDES Industrial NPDES Individual Permit NPDES Industrial	Corporation in Effect Privately Owned Facility in Effect	2018-08-22 2018-07-05	2018-09-01 2018-08-01	2023-08-31 2023-07-31	1459 3273	9623 9459 3273 3273 3321	1.58 0.008	31.000409 34.063190	-84.059425 -84.329906	2890 GA 3Dchlocknee , GA 31: NPDES 11550 Wills Rd Alphanetta, Gec NPDES
Calystic, Carly of Caloguia Work Carly stambula, Carly of Caloguia Work Carly stambula, Carly of Calombula Work Carly GRO (Carly of Ca. Augus Basaly Maria, Lic (Epiphoretia Carcerter Plant) Augus Basaly Mai, Lic (Epiphoretia Carcerter Plant) Augus Basaly Mai, Lic (Carlos Maria Augus Basaly Mai, Lic (Carlos Maria Augus Basaly Mai, Lic (Carlos Maria Augus Mai, Carl (Carlos Mai) WORC) Rockale Carly Winter & Resource (Carlos Maria Mantala, Carl of Matheridae WORC) Mantala, Carl of Matheridae WORC)	GA0047431 GA0047511 GA0047601 GAG300058 GA0047619	Fort Stewart Douglavaille Ritzgerald Colquitt Smithville Mannhalville Ochlocknee Alphavetta Dozzville Columbus Abbruille Colyvers Mansfield	Troup Chattoogs Fatter Rabum Rabum Rabum Rabum Rabum Rabum Ratrou Liberty Desglas Ben Nill Miller Lee Macon Themas Fatter Will Wilde Newton Sunter	Modified Indicet - American State Office - American St		Manicipally was Dated. Manicipally and Marker Dated. Manicipal at Water Dated. Manicipal at Water Dated. Manicipal at Water Dated. Monicipal at Water Dated. Protectly Chare of Edity. Manicipal at Water Dated. In Office In	2020-04-16 2018-08-22 2018-07-05 2021-07-21 2022-01-14	201-03-01 202-03-01 202-09-01 202-03-01 202-03-01 202-03-01 202-08-01 202-08-01 202-08-01 202-03-01	2006-00-31 2001-00-31 2001-00-21 2008-00-20 2008-06-30 2008-06-30 2008-07-31 2008-07-31 2008-07-31 2008-08-30	3273 3321	3273 3321	0.15 1.58 0.008 0.015 0.0094	22.46143 21.000409 24.054190 23.919641 22.527227 23.995918 23.677299 23.505667	-84.65512 -84.05512 -84.05512 -84.05512 -84.05512 -84.66503 -84.66503 -84.66503 -84.15522 -84.15	Inter Basic Levi Sawari, Guary (CVTRA)CECT Self-Salamir Collegation (CVTRA)CECT Self-Salamir Collegation (CVTRA)CECT Michael Confederation (CVTRA)CECT Annual Confederation (CVTRA)CECT Contract Data Self-Salamir Collegation (CVTRA)CECT CONTRACT COLLEGATION (CVTRA)CECT CONTRACT COLLEGATION (CVTRA)CECT CVTRACT COLLEGATION (CVTRACT)CECT CVTRACT COLLEGATION (CVTRACT)CECT CVTRACT COLLEGATION (CVTRACT)CECT CVTRACT COLLEGATION (CVTRACT)CECT CVTRACT COLLEGATION (CVTRACT)CECT CVTRACT COLLEGATION (CVTRACT)CECT CVTRACT CVTRACT
Abbeville, City of (Abbeville WPCP) Rockdale County Water Resources (Quigg Branch WPCP)	GA0047643 GA0047678	Abbruille Conyers	Wilcox Rockdale	Southwest District - Albany Ocmulgee Wastewater Resulatory Proess Upper Ocmulgee	NPDES Individual Permit NPDES Municipal NPDES Individual Permit NPDES Municipal NPDES Individual Permit NPDES Municipal	Privately Owned Facility In Effect Municipality In Effect Municipality Water District In Effect Municipality In Effect Municipality In Effect	2021-04-16 2019-05-20	2021-05-01 2019-06-01 2017-10-01	2022-04-30 2022-06-30 2022-09-30	4952 4952 4952	4952 4952 4952	0.28 6.0 0.06	31.995918 33.677299	-83.296967 -83.960900	Ears Streekblandle - GA 31001 POTW,ARRES 2440 Tatum Road Convers. Ger POTW,ARRES 465 Loud Roadshamfield - GA 3 POTW,ARRES
Mansfield, City of (Mansfield WPCP) Americus, City of (MII Creek WPCP)	GA0047759 GA0047767	Manefield Americus	Newton Sumter	Northeast District - Athens Oconee Wastewater Resulatory Proess Flint Wastewater Resulatory Proess Savannah	NPDES individual Permit NPDES Municipal NPDES individual Permit NPDES Municipal	Municipality in Effect Municipal or Water District in Effect	2017-09-12 2021-01-22	2021-02-01		4952 3646	3646	0.06 4.4		-83.722314 -84.229801	104 Mill Creek RdAmericus - GA POTW,NPDES
Columbia County Water Utility (Little River WPCP) Georgia Atlantic Port, LLC City of Talbotton (Talbotton WPCP)	GA0047775 GA0047783	Americus Exans Port Wentworth	Columbia Chatham Talbot	Wastewater Resulatory Proera: Savannah Coastal District Savannah Wastewater Resulatory Proera: Flint	NPDES Individual Permit NPDES Municipal NPDES Individual Permit NPDES Individual	Municipal or Water District In Effect Privately Owned Facility In Effect	2017-04-07 2019-03-12	2017-05-01 2019-06-01 2021-02-01	2022-04-30 2024-03-31 2026-01-31	3646 4952 2491	4952 3491	0.019	33.586452 32.148353	-82.144820 -81.146004 -84.540928	1110 Maple Ridge Ct. Exerc. Ge POTW,NPOES 202 Oxnand Dr. Port Westwortt NPOES
Greenville, City of (Name) Creek WPCP) Date 1 (1986) (MM-Flad Mountain Visco Associated Mountai	GA0047805 GA0047813 GA0047848	Taibotton Greenville Dalton	Meriwether Wheely-re	West Central District - Macon Flint Mest Central District - Macon Flint Mountain District - Committee Committee	MOST STANDARD MENT AND STANDARD MAN STANDARD	Municipal or Water District In Effect Municipal or Water District In Effect Municipal or Water District In Effect	2021-01-14 2029-08-22 2017-06-07	2019-09-01 2019-09-01	2024-08-31 2023-08-31	1623 4952 4957	1949 4952 4957	0.1 0.25 0.00*	32.694433 33.027871 34.887100	-84.540928 -84.702045 -84.970700	274 Gibson Rel'albotton , GA 31807W,NPDCS 740 Woodbury Have, Generalia, POTW,NPDCS Genetic Trail et F. Gallaco, 71 F. 2017W,NPDCS
Gwinnett County Department of Water Resources (Yellow River WPCP)	GA0047813 GA0047848 GA0047911 GA0048224 GA0047988	Libura Desirio III	Gwinnett	West Central District - Macon Flint Mountain District - Carteroville Coosa Wastewaster Resulatory Proera Upper Consigne Machine Months & Machine Consigne	NPOSS Individual Permit NPOIS Municipal NPOSS Individual Permit NPOIS Municipal NPOSS Individual Permit NPOIS Municipal NPOSS Individual Permit NPOIS Municipal NPOSS Individual Permit NPOIS Industrial	Municipal or Water District in Effect Municipal or Water District in Effect Municipal or Water District in Effect	2020-04-16 2020-05-14	2020-05-01	2023-00-30	4952	4952	22	33.879267	-84.085169	858 Tom Smith Rd SMLIburn C POTW, NPGES Pretreatment
Livy or Taskotton (Issociation New-Ly) Generality, Cup of placened (result NEPC) Generality, Cup of placened (result NEPC) Generatic Courts preparament of Wilson's Assess WICC) Generatic Courts preparament of Wilson's Assess WICC) Generatic Courts preparament of Wilson's Results on Reference (Reference New PCP) Generatic Courts preparament of Wilson's Represent Facility) Generatic Courts of Placent WICC) Gener	GA0047988 GA0048011	Madison	Morgan Macon	Windowster Resulatory Proeza Upper Comulgee Northeast Clinict - Athens Savannah Northeast Clinict - Athens Oconee West Central District - Macon Fliet	NPGS Individual Permit NPGS Municipal NPGS Individual Permit NPGS Municipal NPGS Individual Permit NPGS Municipal NPGS Individual Permit NPGS Municipal NPGS Individual Permit NPGS Municipal NPGS MUNICI	Municipal or Water District In Effect In E	2019-08-22 2017-06-07 2020-04-16 2020-02-14 2027-05-21 2029-01-07	2019-09-01 2017-07-01 2020-05-01 2020-03-01 2027-07-01 2019-02-01	2024-08-31 2022-06-30 2023-30-31 2023-00-28 2022-06-30 2024-06-31	2436 4952	3636 4952	0.075	23.027871 24.882100 23.878267 24.116306 23.410378 22.274843 21.076322	-84.702045 -84.956979 -84.085169 -83.212242 -83.432263 -84.192086	TWO Wilsondam Flores Countries POTTM/SUPESS TWO WILSON AND THE POTTM/SUPESS Ferriest Trail of CA May Y, 1, 6 O'FM/SUPESS EAST To senith 50 O'M. Mann. F. 90 TW, MORES, Pertowatement 4C Caber Demokratikulis Refizies Mores EAS CABER DEMOKRATIKULIS EAS CABER EAS CABER DEMOKRATIKULIS EAS CABER EAS CA
Meigs, City of (Meigs WPCP) Bartow County Water Department (Clark Creek North Campground WPCP)	GA0048178 GA0048305	Meigs Acworth	Thomas Bartow		NPDES Individual Permit NPDES Municipal NPDES Municipal NPDES Municipal NPDES Municipal		2017-12-14 2020-06-25	2018-01-01 2020-07-01	2022-12-31 2025-06-30	4952 4952	4952 4952	0.15	31.076323 34.104217	-84.083567 -84.684140	Davis Street, Meiss. Georgia, 33 POTW,NPDES 5993 Glade Rd SAcworth, GA: NPDES
	GA0048429 GA0048321	Acestell	Cobb	Mountain District - Cartersville Chattahoochee Mountain District - Cartersville Coosa		Privately Owned Facility in Effect Federal Facility IU.S. Governme in Effect	2020-05-20 2020-03-06	2020-07-01 2020-06-01	2025-06-30	4613 7999 2819 4952 4952	4613 7999	12.3	22,957889		2075 Anderson Form Broaddouts N2DES
Colonial Mylamine Company (Marina Lancace) Allatocon Operations Project (Payee Campground) BASE Corporation Titton, City of (New River WPCP)	G40048330 G40048470	Cartersville Savannah Tifton	Cherokee Chatham Tift Telfair	Coastal District Savannah Wastewater Regulatory Progras Suwannee	NPOES individual Permit NPOES Industrial NPOES individual Permit NPOES Industrial NPOES individual Permit NPOES Municipal NPOES individual Permit NPOES Municipal NPOES individual Permit NPOES Municipal	Industrial In Effect Municipal or Water District In Effect	2019-05-13		2025-03-31 2024-05-31 2022-11-30 2022-06-30	2819 4952	2819,3295 4952		32.072063 31.447240	-84.619165 -81.059226 -83.477622 -82.905300	2495 Kinlow Creek RoadCarter NPDCS SBOC Freedent R, Sawannah, NPDCS SD CLB Broadwish St. Titles, Ge POTW,NPDCS,Pretreatment
TRino, City of Diew Wilew WOCP) Motils-ellerian, Cyty of Modes-ellerian WHCP) Danier, City of (Seater WICP) Danier, City of (Seater WICP) Danier City of (Seater WICP) Molesan Coon il Revenge Company USA, LLC Lanier (Visional Revent) (Seate Lanier Installand Report) WICP)	G40048674	McRae-Helena Dexter	Telfair Laurens	Southwest District - Albany Ocmulgee East Central District - Augusta Oconee	NPDES individual Permit NPDES Municipal NPDES individual Permit NPDES Municipal NPDES individual Permit NPDES Municipal	Municipality in Effect Municipality in Effect	2017-11-15 2017-06-26 2017-06-26	2017-07-01 2017-08-01	2022-06-30 2022-07-31	4952 4952	4952 4952 4952	8 0.8 0.075	32.078088 32.435099	-82.905300 -83.048965	
Forsyth County Board of Education (East Forsyth High School WPCP) Dalton Group of Investors, (America's Best Value Inn & Suites WPCP)	GA0048682 GAG278099 GA0048887 GA0049093 GA0049115	Cumming Dalton	Forsyth Whisfield	Wastewater Resulatory Proera Chattahoochee Mountain District - Cartenyille Coosa	NPOSS Individual Permit NPOSS Municipal General Suburtace Municipal NPOSS Individual Permit NPOSS Municipal NPOSS Individual Permit NPOSS Municipal NPOSS Individual Permit NPOSS Individual Permit NPOSS Individual Permit NPOSS Municipal NPOSS Individual Permit NPOSS Municipal NPOSS MUNI	School District In Effect Privately Owned Facility In Effect	2017-06-26 2020-02-01 2021-05-19 2020-04-27 2020-11-20	2020-05-27 2021-06-01	2025-01-31 2026-05-31	7011			34.200000 34.691087	-84.004170 -84.997927	Pronouso DrivoCenter C.A.1201 POTW/AVPOSS 2010 Incl The Chown Road Cours Centeral Subsentice 215 Waterford Wiley State Cours Centeral Subsentice 215 Waterford Wiley State Co. BUSINESS 405 Contribe SubSenser, C.A.121 WIPOSS 7000 Limiter Brandes Princeworks WIPOSS 7000 Limiter Brandes Princeworks WIPOSS
Molson Coors Beverage Company USA, LLC Lanier Islands Resort (Lake Lanier Islands Resort WPCP)	GA0049093 GA0049115	Albany Buford	Laurens Forsyth Whisfield Dougherty Hall Whisfield	Wastewater Resulatory Proera Flint Northeast District - Athens Chattahoochee	NPDES Individual Permit NPDES Industrial NPDES Individual Permit NPDES Municipal	Privately Owned Facility in Effect Privately Owned Facility in Effect	2020-04-27 2020-11-20	2017-03-01 2017-07-01 2017-08-01 2007-08-01 2007-08-01 2007-08-01 2007-08-01 2007-08-01	2022-07-21 2025-01-31 2026-05-31 2026-08-21 2025-11-30 2025-05-21	7011 2082 7011	7011 2082 7011	0.025 7.5 0.44 0.015	31.592900 34.174908	-84.08000 -84.042921	405 Cordelle Robbars - GA 3171 NPDES 7000 Lanier Islands Parkwaylist NPDES
Whitfield County Scard of Education (Westside Elementary School WPCP) Alley, City of (Alley WPCP) Ludovic, City of (Ludovick WPCP)	GA0049158 GA0049247 GA0049166	Dalton Alley	Whitfield Montgomery	Mourato Distric - Cessevalia Cosa Mourato Distric - Cessevalia Carlandocale Mourato Distric - Cessevalia Carlandocale Mourato Distric - Cessevalia Cessa Carlando Districa - Cessevalia Cessa Southwest District - Alphano Comingie Earl Central District - Alphano Comingie Earl Central District - Alphano Comerce Warnato District - Cessevalia Cesse Mourato District - Cessevalia Cesse Mourato District - Cessevalia Cesse Mourato District - Cessevalia Cesse Mourato District - Cessevalia Cesse Earl Central District - Appliano Corcee Carlandocale Cessevalia Cessevalia Cessevalia Allandocal Cessevalia Cessevalia Cessevalia Allandocal Cessevalia Cessevalia Cessevalia Allandocal Cessevalia Cessevalia Cessevalia Allandocal Cessevalia Cessevalia Allandocal Cessevalia Cessevalia Allandocal Cessevalia Cessevalia Allandocal Cessevalia Cessevalia Allandocal Cessevalia Allandocal	NACIO Solidada Permit MATES MA	School District In Effect Municipal or Water District In Effect	2030-05-11 2018-03-21 2016-09-26	2020-06-01 2018-06-01 2016-10-01	2025-05-31 2023-03-31 2021-09-30	8211 4952	8211 4952	0.015	34.120570 32.077063 31.447240 32.079088 34.42009 34.592000 34.592000 34.174008 34.722334 32.29650 32.59650 32.59630 32.29347 32.29347 32.29347	-82.795.500 -83.09655 -84.094270 -84.997027 -84.086000 -84.042021 -85.047378 -82.57377 -81.740068 -84.073056 -82.087339 -82.44606 -82.247339 -82.44606 -83.277316 -84.093057	SB15 Utility ReadChalton . GA 2C NPDES John Blancock Drive. Allev. Gace POTMyNPDES W Franklin streetLeadword. GA. POTMyNPDES
International Paper Company (Flint River Mill)	G40049336	Ludowici Oglethorpe	Macon Notes	Coastal District - Brunswick Altamaha Wastewater Regulatory Program Filint	NPDES Individual Permit NPDES Municipal NPDES Individual Permit NPDES industrial NPDES Individual Permit NPDES industrial	Nuncipality In Effect Corporation In Effect				862 2611	4952 4952 2611	0.08 0.24 15.06	#1.499177 32.253472	-81.743098 -84.053056	W Franklin streetLudowici .GA. POTW_MPDES 2640 Stawecoach RdCelethore RPDES Mirrs Boad Healtslab. Genetis NPDES
Hephrabah, Chy of (Hephrabah WPCP) Lincolnton, Chy of (Lincolnton WPCP) Garden Acres Utilities, Inc (Garden Acres Estates WPCP)	G40049433 G40049450 G40049506	Hegraibah Lincolnton Broder	Kichmand Lincoln Chather	East Central District - Augusta Savannah Wastewater Resulatory Proess Savannah Coastal District - Brunswick Ogeochee	NPCES Individual Permit NPCES Municipal NPCES Individual Permit NPCES Municipal NPCES Individual Permit NPCES Municipal	Municipality in Effect Municipality in Effect Privately Depart Frontier In Effect	2020-11-19 2021-03-23 2020-05-11	2021-06-01 2021-07-01	2025-11-30 2026-03-31 2025-05-31	4952 6952	4952 4952 6552,4952	0.52	44.297636 22.796812 22.000000	-82.454896 -82.454896	1182 Mitchell LeLincolnton - GA POTW,NPDES Athor Whydrolay - GA 21322 NRDES
Douglasville-Douglas County Water & Sewer authority (Rebel Trails WPCP) Symble Inc.	GA0049786 GA0050016	Douglasville Brunswick	Douglas Glynn	Wastewater Regulatory Progra Chattahoochee Coastal District - Brunswick Satilla	NPDES Individual Permit NPDES Municipal NPDES Individual Permit NPDES Individual Permit NPDES	Municipal or Water District In Effect Privately Owned Facility In Effect	2017-10-06 2016-11-30	2017-11-01 2016-12-01	2022-20-31 2021-11-30	4952 2869	4952 2869	0.04	33.694445 31.109018	-84.692967 -81.549738	4004 Rocky Face Dr. Douatesvill POTW/NPDES 200 SCM RdSnarowsick, GA 315. NPDES
Zebulon, City of (Zebulon WPCP) Ellaville, City of (Ellaville WPCP)	GA009786 GA0050016 GA009976 GA0050105 GA0050172	Zebulon Ellaville	Pike Schley	West Central District - Macon Flint West Central District - Macon Flint	NPOSS Individual Permit NPOSS Musicipal NPOSS Individual Permit NPOSS Industrial NPOSS Individual Permit NPOSS Musicipal NPOSS Individual Permit NPOSS Musicipal NPOSS Individual Permit NPOSS Musicipal NPOSS Individual Permit NPOSS Musicipal	Municipal or Water District in Effect Municipal or Water District in Effect	2007-10-06 2006-11-30 2008-09-14 2008-09-15 2008-09-23 2007-11-15	2018-10-01 2019-04-01	2023-09-30 2024-03-21	4952 4952	4952 2869 4952 4952 4952	0.09 0.52 0.000 0.04 0.2 0.199 0.4 0.1	33.104002 32.229685	-84.352288 -84.310919	4004 Bocks Face Dr. Doualsmill POTW/MPDES 2005 EM Millimminds, AL SIX MPDES Concent Street, Tablation, Gains or SITM/MPDES Callianus Dr. Ellavilla - George SITM/MPDES Agron James Street, Franklis (pp. 9 IntriMyDDES) Signor James Street, Franklis (pp. 9 IntriMyDDES)
Franklin Springs, City of (Franklin Springs WPCP) Hiswassee, City of (Hawassee WPCP)	G40050181	Franklin Springs Härwassee	Franklin Towns	Northeast District - Athens Savannah Mountain District - Cartenville Tennessee	NPDES Individual Permit NPDES Municipal NPDES Individual Permit NPDES Municipal	Municipal or Water District In Effect Municipal or Water District In Effect	2018-08-23 2017-11-15	2018-09-01 2017-12-01	2022-93-31 2021-11-30 2023-93-30 2023-93-31 2023-93-31 2023-93-31 2022-11-30	4952 4952	4952	0.1	34.277534 34.938665	-83.152566 -83.746544	
Graden Acres (1988), by Ecolorien Acres (Lastes WOPC) Dissipation-Designation Contril Winter & Acres and Acres Proposed (1988), by Acres (1988), by Acres (1988), by Acres Proposed (1988), by Acres (1988), by Ac	GA0050199 GA0050202	McRas-Hellera Danter Cumming Danter Cumming Marker	Telfair Screven	Constal District - Burnavick Cogenches Winterward Readstorn Vinenz Charthoochee Constal District - Burnavick Satella West Central District - Macon Siret West Central District - Macon Siret Northward District - Macon Siret Mourtain District - Casterwalle Tennesses Southwest District - Assess Contrales District - Assess Contrales District - Assess Contrales District - Assess Cogencies District - Assess Cogencies	MCSC scholard and MCSC scholar	Annual power (as 20%) a little or infection of the common	2017-08-24 2020-07-14	2021-09-01 2003-12-01 2021-06-01 2021-06-01 2021-13-01 2021-13-01 2021-06-01 2021-06-01 2021-06-01 2021-06-01 2021-06-01	2022-09-30 2025-07-31	#211 4952 4952 2611 4952 6952 6952 6952 2869 4952 4952 4952 4952 4952 9511 4952	4952 9511	0.5 0.045	22.253472 23.297036 23.796812 22.192529 23.696445 23.199001 23.199002 22.29665 24.277534 34.98665 23.592512 23.592512	-82.671057 -81.515763	Sewer Pond Road, Lumber City, POTW,NPDES 8202 Savannah HwyNewington, POTW,NPDES
Oconee County (Calls Creek WPCP) Eing America Fisishing, Inc. Fiber Sand, Inc. Finaldim County Site)	GA0050211 GAG278093 GAG100024	Watkinsville Sylvania Cleveland	Montgomery Long Macon of Extens of E	Northeast District - Athens Oconee Coastal District - Brusswick Ogeechee Northeast District - Athens Savannah	N PDES Individual Permit NPDES Municipal General Permit Covered Facility General Subsurface Municipal General Permit Covered Facility General Sand and Gravel Indiustrial	Municipal or Water District in Effect Privately Owned Facility in Effect Privately Owned Facility in Effect	2021-06-18 2020-01-15 2020-07-14	2021-07-01 2020-02-01 2020-09-01	2024-06-30 2025-01-31 2025-08-31	4952 2211 1862	4952 2211 1442	1.5 0.0135 0.288	33.878157 32.605038 34.638320	-81.29/2167 -81.59/218 -81.59/228 -81.19/218 -81.19/2166 -82.79/2167 -81.55/216 -82.49/2167 -81.55/216 -82.49/216 -82.49/216 -82.49/216 -82.49/216 -82.49/216 -82.49/216 -82.49/216 -82.49/216	1100 Durhams MII Wav. Warkin POTW,NPDES 1151 Scarboro Haw. Salazaria. G. General Subsurface 514 TOTAMT Bd. (Develond, Ge. General Sand and Gravel
		coverable	russell	more was service - Authors - Salvantan		Primaring Communication of Street	aug-07-16	auad-09-01	4040-08-41	unnid	areal	ward	an. w88.620	-es.a18245	To Fig. Commission, serio seriori an accus anno soll SVIII

River Sand, Inc. (Hall County Site) Sureat Earth Enote Inc.	GAG100025 GAG200003 GAG200004 GAG200005	Lula Valdouta	Hall	Northwatt District - Athens Southwest District - Athany Northwatt District - Athany Costal District - Bannacic Costal District - Bannacic Costal District - Bannacic Costal District - Bannacic Solilla Costal District - Bannacic Solilla	General Permit Covered Facility, General Sand and Gravel Industrial General Permit Covered Facility, General Confine Wilder Industrial	Industrial In Effect	2020-07-14 2020-07-14 2020-07-14 2020-07-14	2020-09-01	2025-08-31	1642 2013	1462	0.384	34.432490	-83.692938 -83.775061	Billion Bridge Blook, Male, Gong General Soud and Grand 1300 Madham Hen Wilders G. General Soud and Grand 1300 Madham Hen Wilders G. General Cooling Wilster 107 Collins Industrial Blockholmer General Cooling Wilster 200 Colphial Biolinematic, A. G. General Cooling Wilster 200 Colphial Biolinematic, A. G. General Cooling Wilster
Sumer Farm Foods, Inc. AGB Motors and Mechanical Inc. Rich Products Corporation	GAG200004 GAG200005	Lufa Valdotas Arbers Rinneseick Froder Douglaville Satrissboro Midsille Commerce Lilburo Satrissboro Mogration EARTTEVELE ETabel Mitton TOCCOA	Clarke Glann	Northeast District - Athens Oconee Coustal District - Brunswick Satilla	General Permit Covered Facility General Cooling Water Industrial	shandow come of the come of th	2020-07-14 2020-07-14	2020-09-01 2020-09-01 2020-09-01	2025-08-31 2025-08-31 2025-08-31		2013 3621	0.384 0.015 0.067 0.007	30.816204 33.981505 31.219777	-83.275061 -83.353257 -81.511393	197 Collins Industrial BloCAther General Cooling Water 200 Glodde Distruments. GA. General Cooling Water
	GAG600003	Pooler Douglasville	Chatham Pauldne	Coastal District - Brunswick Ogeochee Mountain District - Cartenville Chattahoochee	General Permit Covered Facility Reuse Municipal General Permit Covered Facility General Subsurface Municipal	Privately Owned Facility In Effect School District In Effect	2018-06-14	2018-07-01	2023-06-30	4222 8211	4222 8211		32.168603	-81.247500	220 Nordic Way Pooler Georgia Reuse 1364 Won Rd Douglandle - GA General Suburface
Pauding County Board of Education (South Pauding High WPCP) Hendiny Properties (Planten Row WPCP) Water Ultip Management, LLC (Biver Landing) Jackson County Board of Education (East Jackson County High School)	GAG278004 GAG278007 GAG278005	Statesboro Midville	Bullech Burke	Castal District - Borwards Cogenther Mourants District - Generalide Committee East Central District - August Security East Central District - August Security Mourants District - Centralide Constantion Mourants District - Centralide Constantion Mourants District - Centralide Constantion Mourants District - August Security Mourants District - August Secu	General Privant Coursel Facilies Assess Makeigal General Privant Coursel Facilies Assess Adamstrate Adamstrate Adamstrate General Privant Coursel Facilies Assess Adamstrate Adamstrate Adamstrate Adamstrate Adamstrate Adamstrate Adamstrate	School District in Effect Privately Owned Facility in Effect Privately Owned Facility in Effect School District in Effect	2005-01-15 2005-01-15 2005-01-15 2005-01-15 2005-01-15 2005-01-15 2005-01-15 2005-01-15 2005-01-15 2005-01-15 2005-01-15 2005-01-15 2005-01-15 2005-01-15 2005-01-15 2005-01-15 2005-01-15	2020-02-01 2020-02-01 2020-02-01	2025-01-31 2025-01-31 2025-01-31	8211 4952	8211 4952 4952	0.0288 0.011 0.01 0.06	33.784268 32.417032 32.815833	-8.4.823816 -81.760744 -82.243056 -81.594094 -81.702057 -81.720241 -84.722188 -84.410940 -81.595671 -83.241122 -82.26355 -83.771609	20 the offer the analysis cleans Nazar 20 the offer the analysis cleans of the analysis cle
Jackson County Board of Education (East Jackson County High School) Gwinnett County Public Schools (Knight Elementary WPCP)		Commerce	Jackson Gwinnett	Northeast District - Athens Oconee Mountain District - Atlanta Ocmuline	General Permit Covered Facility General Subsurface Municipal General Permit Covered Facility General Subsurface Municipal	School District In Effect County Government In Effect	2020-01-15 2020-01-15	2020-02-01	2025-01-31	8211	4952 8211	0.04		-83.594914 -84.102057	5435 Hoods MII RoadCommen General Subsurface 403 North river roadGlobum, Sr. General Subsurface
Jackins Calony Jacker Schools (Jack Escalant Calony Jegs School) General Calony Padd Calonki (Night General War Calon) Sensing Macratin Venture, LC (Motorcian et Blass Edge WKCV) Sensiny Mocarda Venture, LC (Motorcian et Blass Edge WKCV) Sensing Calony Sensing of Education (Device Elementry MCV) Further Calony Schools (Imma Sead Elementry School WKCV) Water USINy Management (Pages) Ball WKCV Fulls Calony Sensing Calony (Ball WKCV) Fulls Calony (Ball Calony Calony (Ball WKCV) Fulls Calony (Ball Calony Calony Calony (Ball Calony Calony Calony Calony Calony Calony Calony (Ball Calony Calon	GAG278012 GAG278014 GAG278020 GAG278020 GAG278021 GAG278022 GAG278022 GAG278023 GAG278023 GAG278027	Statesboro Morganton	Bulloch Famin	Coastal District - Brunswick Savannah Mountain District - Cartenville Chattahoochee	General Portet Courted Scales, General Suburbras General Portet Courted Scales, General Suburbras Multiple General Portet Courted Scales, General Suburbras General Portet Courted Scales, General Guburbras Municipal General Portet Courted Scales, General Guburbras General Portet Courted Scales, General Guburbras General Portet Courted Scales, General Suburbras Municipal General Portet Courted Scales General Portet Courted General Scales General Portet General General General Scales General Portet General Ge	County Government in Effect Privately Owend Scaliby in Effect Privately Owend Scaliby in Effect School Divertor in Effect School Divertor in Effect School Divertor in Effect Privately Owend Scaliby in Effect	2020-01-15 2020-01-15	2020-02-01 2020-02-01 2020-02-01 2020-02-01	2025-01-21 2025-01-21 2025-01-21 2025-01-21 2025-01-21	8211 4952 7033 8211 8211 4952	8211 4952 7033 8211 8211	0.0115 0.012 0.0072 0.0132 0.0144 0.01366 0.0192 0.053	33.855376 32.409723 34.881890 34.343019 33.360740 32.130285 34.345571 34.588866	-81.729241 -84.224670	Burkhalter Roadicsteiboro - G/ General Subsurface 984 Lovins Roadhforsanton - G/ General Subsurface
Bartow County Board of Education (Pine Log Elementary WPCP) Fayette County Schools (Inman Road Elementary School WPCP)	GAG279013 GAG279021	Bartow FARETTEVILLE	Bartow Fayette	Mountain District - Cartenville Coosa Mountain District - Atlanta Flint	General Permit Covered Facility General Subsurface Municipal General Permit Covered Facility General Subsurface Municipal	School District In Effect School District In Effect	2020-01-15 2020-01-15	2020-02-01 2020-02-01	2025-01-31 2025-01-31	8211 8211	8211 8211	0.0132	34.343019 33.390740	-84.732188 -84.418940	65 Glevath Roadšantow, GA 35 General Subsurface Inman Road 89 GA Hww 925491. General Subsurface
Water Utility Management (Magnolia Bluff WPCP) Fulton County Board of Education (Birmingham Falls Elementary School)	GAG279022 GAG279023	Ellabell Milton	Chatham Fulton	Coastal District - Brunswick Savannah Mountain District - Atlanta Chattahoochee	General Permit Covered Facility General Subsurface Municipal General Permit Covered Facility General Subsurface Municipal	Privately Owned Facility In Effect School District In Effect	2020-01-15 2020-01-15	2020-02-01 2020-02-01 2020-02-01	2025-01-31 2025-01-31 2025-01-31	4952 8211	4952 8211 9532	0.01366	32.139285 34.145571	-81.509571 -84.341132	Carlox Cowart RoadSlabell .G/ General Subsurface 14865 Sirminsham HishwayMit General Subsurface
	GAG279024 GAG279027	TOCCOA Hizwassee	Stephens Towns	Northeast District - Affents Seasonal Mouration District - Casternal Seasonal Mouration District - Casternal Seasonal Se	General Permit Covered Facility General Subsurface Municipal General Permit Covered Facility General Subsurface Municipal	Privately Owned Facility In Effect Privately Owned Facility In Effect	2020-01-15 2020-01-15	2020-02-01	2025-01-31	8211 9522 4952 4911 8211	4952	0.053		-83.216351 -83.771609	1 CURRANES CLUB WAYTOCCO General Subsurface 751 Gander Park Road-Hawasse General Subsurface
Crisp County Power Commission Georgia FFA-FCCLA Center (Georgia FFA-FCCLA Center WPCP)	GA0050234 GAG278029	Warwick COVINGTON	Worth Newton	Wastewater Regulatory Proera: Flint Northeast District - Athens Ocmulgee	General Permit Covered Facility General Subustface Municipal NPOCS Individual Permit NPOCS General Permit Covere facility General Subustface Municipal General Permit Covered Facility General Subustface Municipal	State Government in Effect State Government in Effect	2021-06-14 2020-01-15	2021-07-01 2020-02-01	2026-06-30 2025-00-31	4911 8211	4911 8211	5000000 0.014	31.947500 32.439500 32.457629	-83.941944 -83.945890	961 Power Dam RdWarwick, G. NPDES 720 FFA RDCOVINGTON, GA 30 General Subsurface
Georgia Till ACCA, Gener Berning Till ACCA, Gener WAVD, Georgia Till ACCA, Gener Berning Till ACCA, Gener WAVD, General Berning Till Carrial State Server Berning How WOYD, Ulemen's ynd Georgia Meloni in inden di Gild-Marin indicata WOYD, Warth Carryla Berning Till Carrial Till Berning Lang (General Server), Henry County Surver of Education (Direct Server), General Carrial WOYD, Warth Childy Accas of Education (Direct Server), General Carrial WOYD, Warth Childy Accas of Education (Direct Server), MOYD Public County Securit of Education (Palgor Chementry (Scholl WOYD) Public County Securit of Education (Palgor Chementry (Scholl WOYD) Carrian County Warth of Education (Palgor Chementry (Scholl WOYD) Carrian County Warth of Education (Palgor Chementry (Scholl WOYD) Carrian County Warth of Education (Palgor Chementry)	GAG279031	Management (Management (Manage	Bulloch Carroll	Coastal District - Brunswick Ogeechee Mountain District - Atlanta Tallapoosa	General Permit Covered Facility General Subsurface Municipal General Permit Covered Facility General Subsurface Municipal	Privately Owned Sacility State Government School State Scho	2000-01-10 2000-01-10				8259		32.457629 33.515005	2.5 Notes 1.5 No	This Carlot has it has dissensed control including a final control of the contro
University of Georgia Marine Institute (UGA Marine Institute WPCP) Walton County Roard of Education (Walnut Grove High School WPCP)	GAC779024 GAC729036 GAC729036 GAC729036 GAC729036 GAC779037 GAC779039 GAC779039 GAC779032 GAC779036	Sapelo Island Langarville	McIntosh Walton	Coastal District - Brunswick Ogeechee Northeast District - Athens Ocmulgee	General Hern Camer Sche, General Sandarder General Hern Camer Sche, General Schema, General Schema, General Schema, General Schema, General Schema, Genera	State Government in Effect School District in Effect	2020-01-15 2020-01-15	2020-02-01 2020-02-01 2020-02-01 2020-02-01	2025-01-31 2025-01-31 2025-01-31 2025-01-31 2025-01-31	8059 8221 8211 8211 8211 8211 8562 8211	8259 8221 8211 8211 8211	0013 0.01882 0.032 0.010 0.0075 0.00106 0.011 0.0166 0.0136 0.0287 0.0288 0.0287	33.515005 33.958062 33.754445 32.672755 33.450253	-83.373607 -83.874004	1 Turkey Fountain WinySopelo Is General Subsurface 4863 Guthrie Cemetery Roadus General Subsurface
Harris County Board of Education (Creekside School WPCP) Henry County Board of Education (Rock Spring Elementary School WPCP)	GAG279036 GAG279037	Cataula MC DONOUGH	Harris Henry	West Central District - Macon Chattahoochee Mountain District - Atlanta Ocmulgee	General Permit Covered Facility General Subsurface Municipal General Permit Covered Facility General Subsurface Municipal	School District In Effect School District In Effect	2020-01-15 2020-01-15	2020-02-01 2020-02-01	2025-01-31 2025-01-31	8211 8211	8211 8211	0.0156	32.672755 33.450253	-84.924904 -84.135846	8403 GA Hishway 315Cataula . General Subsurface 33 North Zack Hinton Parkwayê General Subsurface
Water Utility Management (Langley Pond WPCP) Paulding County Spard of Education (Nebo Elementary WPCP)	GAG279039 GAG279041	Statesboro DALLAS	Bulloch Paulding	Coastal District - Brunswick Ogeochee Mountain District - Cartenville Chattahoochee	General Permit Covered Facility General Subsurface Municipal General Permit Covered Facility General Subsurface Municipal	Privately Owned Facility in Effect School District in Effect	2020-01-15 2020-01-15	2020-02-01 2020-02-01 2020-02-01	2025-01-31 2025-01-31 2025-01-31	4952 8211	4952 8211 8211	0.0075	32.466035 33.837215 33.872923	-81.795738 -84.839200	Hershel DriveStatesboro. GA 31 General Subsurface 2236 ATLANTA HWYDALLAS. Gu General Subsurface
Paulding County Board of Education (Aligood Elementary School WPCP) Coweta County Board of Education (Brooks Elementary)	GAG278042 GAG278043	DALLAS Newman	Paulding Cowets	Mountain District - Carteroville Chattahoochee Mountain District - Atlanta Chattahoochee	General Permit Covered Facility General Subsurface Municipal General Permit Covered Facility General Subsurface Municipal	School District In Effect School District In Effect	2020-01-15 2020-01-15					0.011	33.370626	-84.948716 -84.794585	2016 CHEMIN VANION (MALIGNIC General Industries 2016 CHEMIN VANION (MALIGNIC GENERAL INDUSTRIES 2016 CHEMIN VANION CALL General Industries 2010 CHEMIN VANION CALL General Industries 2016 CHEMIN VANION CALL GENERAL INDUSTRIES Not have been been and the control of the cont
Come Courty Sear of Education Seals Chamertony (A public Courty Seal of Education Seals Court Seal Only A public Courty Seal Seal of Education Seals Courty Seal of Courty Seals Courty Seal of Courty Seals Courty Seal of Courty Seals Courty Seal Seal Only Seals Courty The Seals Courty Seals Courty Courty The Seals Courty Seals Courty Seal Only Seals Courty Seals Courty Seals Courty Seals Courty Seals Courty Seals Courty Seals Courty Seals Seals Seals Seals Seals Seals Seals Seals Seals Seals Seals Seals Seals Seals Seals Seals Seals Seals Seals Seals Seals Seals Seals Seals Seal	GAG278086 GA0039241	DALLAS Dallas	Paulding Paulding	Mourain District - Alberta Chambouchee Mourain District - Alberta Chambouchee Alberta Chambouchee Castal District - Bornated Senatore Mourain District - Caretrailed Chambouchee Castal Chambouchee Control	General Private Coursel Facility General Standards General Private Coursel Facility General Private General Private Gene	School Derivet in Effect School Derivet in Effect Autropathy Newsday Owned Facility Newsday Owned Facility Notation School Not	2020-01-15 2020-03-06	2020-02-01 2020-04-01 2020-02-01 2020-02-01	2025-01-31 2025-03-21 2025-01-31 2025-01-31	8211 4952 4952 8211 4493 4952	8211 4952 4952 8211 4493,7997 4952	0.0136	33.803640 33.900076 31.843962 31.839122 34.337500 32.471321 32.12273 32.565735 31.292089 34.410850 34.752080 36.856001	-84.769774 -84.835156	3236 ATLANTA HWYDALLAS . Gu General Subsurface 1753 Old Centercyllie RdDallas , POTW,NPDES
Water Utility Management, LLC (Villages at Limerick WPCP) Paulding County Board of Education (Scoggins Middle School WPCP)	GAG278064 GAG278045	Midway	Liberty Paulding	Coastal District - Brunswick Savannah Mountain District - Cartersville Chattahoochee	General Permit Covered Facility, General Subsurface Municipal General Permit Covered Facility, General Subsurface Municipal	Privately Owned Facility in Effect School District in Effect	2020-01-15 2020-01-15	2020-02-01 2020-02-01	2025-01-31 2025-01-31	4952 8211	4952 8211	0.0288	31.843962 33.839122	-81.387163 -84.952926	Prospect LocoMidway - GA 313 General Subsurface 223G ATLANTA HWYDALLAS - G. General Subsurface
The Reserve Club and Marina (The Reserve Club & Marina WPCP) The Hammocks (The Hammocks Subdivision WPCP)	GAG278068 GAG278069	Dawspruille Statesboro	Dawson Bulloch	Mountain District - Cartenville Chattahoochee Coastal District - Brunswick Ogeechee	General Permit Covered Facility General Subsurface Municipal General Permit Covered Facility General Subsurface Municipal	Privately Owned Facility In Effect Privately Owned Facility In Effect	2020-01-15 2020-01-15	2009-02-01 2009-02-01 2009-02-01 2009-02-01 2009-02-01 2009-02-01	2025-01-31 2025-01-31 2025-01-31 2025-01-31 2025-01-31	4493 4952	4493,7997 4952	0.0297 36150	34.337500 32.421321	-83.987500 -81.780836	Nix Road, Dawsonville, GA 3051 General Subsurface Georgia State Hielsway 67: State General Subsurface
Chatham Water Utility, LLC (Vellow Bluff Development WPCP) Water Utility Management (Cypress Lakes Phase III WPCP)	GAG279050 GAG279056	BRUNSWICK EDEN	Glynn Effiorham	Coastal District - Brunswick Satilla Coastal District - Brunswick Savannah	General Permit Covered Facility General Subsurface Municipal General Permit Covered Facility General Subsurface Municipal	Privately Owned Facility In Effect Privately Owned Facility In Effect	2020-01-15 2020-01-15	2020-12-16 2020-02-01	2025-01-31 2025-01-31				31.212723 32.165735	-81.514570 -81.389428	4774 NEW JESUP HWYDRUNGW General Subsurface 623 S. Jaurel CircleESN, GA3. General Subsurface
Cowets County Soard of Education (Northgate High School WPCP) Paradise Valley Club, LLC (Valley Drive WPCP)	GAG278054 GAG278055	Newson/ille	Cowets	Mountain District - Atlanta Flint Mountain District - Cartenville Coosa	General Permit Covered Facility, General Subsurface Municipal General Permit Covered Facility, General Subsurface Municipal	School District in Effect Privately Owned Facility in Effect	2020-01-15 2020-01-15	2020-02-01 2020-02-01	2025-01-31	4952	4952 4952 7032 7999,4952	0.014 0.014	33.393089 34.410850	-84.900428 -84.040744	3220 Fischer RoadNewran . GA General Subsurface 49 Valley DriveDawsonville . GA General Subsurface
Athens Y Camp For Boys (Athens Y Camp for Boys WPCP) Georgia Department of Natural Resources (Stephen Foster State Park WPCP)	GAGS50004 GAGS50009	Tallulah Falls Fargo	Rabun Clinch	Marcania District Controlle Controll	General Permit Covered Facility, General PID Municipal General Permit Covered Facility, General PID Municipal	Privately Owned Facility In Effect State Government In Effect	2020-03-06 2020-03-06	2020-06-01 2020-06-01	2025-03-31 2025-03-31	4952 7032 7999	7032 7999,4952	0.0105	34.752080 30.826901	-83.411410 -82.361908	17515 GA Hishway 177Fareo . C General PID
Treutien County Sourd of Education (Treutien County K-12 School WPCP) The Caks Nursing Home (The Caks Nursing Home WPCP)	GAG279060 GAG550001	Soperton Marshallville	Treutlen Macon	East Central District - Augusta Altamaha West Central District - Macon Flint	General Permit Covered Facility General Subsurface Municipal General Permit Covered Facility General PID Municipal	School District In Effect Privately Owned Facility In Effect	2020-01-15 2020-03-06	2020-02-01 2020-06-01	2025-01-31 2025-03-31		4952	0.0275	32.409722 32.444611	-82.641111 -84.000611	7902 GA Hav 29 Nicoerton . G. General Subsurface 777 Nursine Home RoadManhs General PID
Poole's Manor, LLC (Poole's Manor WPCP) Coweta Hills Community (Coweta Hills WPCP)	GAGS50001 GAGS50007 GAGS50000	Ellenwood Newson	Henry Coweta	Mountain District - Atlanta Upper Ocmulgee Mountain District - Atlanta Flint	General Permit Covered Facility General PID Municipal General Permit Covered Facility General PID Municipal	Privately Owned Facility In Effect Privately Owned Facility In Effect	2020-03-06 2020-03-06	2020-04-01 2020-04-01 2020-04-01	2025-03-31	6515 4952	6515 4952	0.039	33.637437 33.335109	-84.251105 -84.749843	34 Club Circle@emucod, GA 35 General PID 916 Hishway 16 Diseason, GA 3 General PID
The colonia Course jetuant of Education (Finalment Course jet 1 (South WCO)) French Albert, Life Plannis Albert WCO) Course 18th Caremonia (Course) (Albert Albert WCO) Course 18th Caremonia (Course) (Albert Albert WCO) Course 18th Caremonia (Course) (Albert Albert Albert) Coupsement of Horse Albert Albert Albert (Albert Albert) Course (Albert Albert Albert Albert) Course (Albert Albert) Course (Albert) Course (GAGSS0013 GAGSS0016 GAGSS0017 GAGSS0011 GAGSS0012	Pine Mountain Omaha	Hamis Stewart	West Central District - Macon Chattahoochee Southwest District - Albany Chattahoochee	General Mental Control for the General Standards Manager (Control Mental Control for General Feb. General Feb	School Direct School	2020-03-06 2020-03-06	2003-04-01 2003-04-01 2003-04-01 2003-04-01 2003-04-01 2003-04-01 2003-04-01 2003-04-01 2003-04-01	2025-03-31 2025-03-31 2025-03-31 2025-03-31 2025-03-31	8051 6051 6052 7000 7000 7000 7000 7000 7000 7000 7	801. 6115 4020, 562. 4020, 562. 7000, 662. 7000, 662. 7000, 662. 7000, 662. 7000, 662. 7000, 662. 7000, 662. 864. 864. 864. 864. 864. 864. 864. 864	0.0118 0.029	22.444651 23.637437 22.365109 22.944279 22.094000 23.571289 23.623720 24.957230 24.957230 23.624055 23.624056 24.655230	-84.828963 -85.043306	NISC Olive 27 Microsite . G. Geomet Tellucharies AND Clark vol. 27 Microsite . G. Geomet 200 Bill clark vol. 27 Microsite . G. Geomet 200 Bill clark vol. 27 Microsite . G. Geomet 200 Bill clark vol. 27 Microsite . G. Geomet 200 Bill clark vol. 27 Microsite . G. Geomet 200 Bill clark vol. 27 Microsite . G. Geomet 200 Bill clark vol. 27 Microsite . G. Geomet 200 Bill clark vol. 27 Microsite . G. Geomet 200 Bill clark vol. 27 Microsite . G. Geomet 200 Bill clark vol. 27 Microsite . G. Geomet 200 Bill clark vol. 27 Microsite . G. Geomet 200 Bill clark vol. 27 Microsite . G. Geomet 200 Bill clark vol. 27 Microsite . G. Geomet 200 Bill clark vol. 27 Microsite . G. Geomet 200 Bill clark vol. 27 Microsite . G. Geomet 200 Bill clark vol. 27 Microsite . G. Geometria . G
Department of Natural Resources (A.H. Szephens State Park WPCP) Georgia Department of Natural Resources (Wistleton State Park WPCP)	GAGSS0017 GAGSS0011	Crawfordville Appline	Taliaferro Columbia	Northeast District - Athens Ogeochee East Central District - Augusta Savannah	General Permit Covered Facility General PID Municipal General Permit Covered Facility General PID Municipal	State Government in Effect State Government in Effect	2020-03-06 2020-03-06	2020-04-01 2020-04-01	2025-03-31 2025-03-31	7999 7999	7999,4952 7999,4952	0.006	33.571389 33.633750	-82.889167 -82.396901	456 Alexander St. NW IP.D. Box General PID 3725 Missistoe Road-Appline, G. General PID
Department of Natural Resources (Tugaloo State Park WPCP) Georala Department of Natural Resources (Red Top Mountain State Park WPCP)	GAGSSOOGS	Lavonia Acworth	Franklin Battow	Northeast District - Athens Savannah Mountain District - Cartenyille Coosa	General Permit Covered Facility General PID Municipal General Permit Covered Facility General PID Municipal	State Government in Effect Private Institutional Developme in Effect	2020-03-06 2020-03-06	2020-04-01 2020-04-01	2025-03-31	7999 7999	7999,4952 7999	0.016	34.497730 34.156859	-83.062380 -84.704555	1763 Tugaloo State Park Rd.Las General PID 50 Lodge Road, Acworth, GA 31 General PID
Department of Natural Resources (Elijah Clark State Park WPCP) Department of Natural Resources Biserf I short Creek State Bark WPCP)	GAGSSODE9 GAGSSODE0	Lincolnton Butleden	Lincoln Mooren	Northeast District - Athens Savannah Northeast District - Athens Occopies	General Permit Covered Facility General PID Municipal General Durnit Covered Sprills General RID Municipal	State Government in Effect State Government in Effect	2020-03-06 2020-03-06	2020-04-01 2020-04-01	2025-03-31 2025-03-31	7999 7999	7999,4952 7999,4957	0.041	33.854155 33.664006	-82.391908 -83.606096	2009 McCormick HwyLincolnto General PID S bland I when Charle 949 standards General PID
Georgia Baptist Conference Center (Georgia Baptist Conference Center WPCP) Northwart Georgia Mouslan Authority Manner Mouslan WDCD)	GAG550043	Toccoa	Stephens Banks	Northeast District - Athens Savannah Northeast District - Athens Savannah	General Permit Covered Facility General PID Municipal General Domit Covered Facility General PID Municipal	Privately Owned Facility in Effect Sederal Sacility (I) 5 Grunnyma in Effect	2020-03-06	2020-04-01		8661 4957	8661,4952 4957	0.025	34.605370	-83.276463 -83.506786	462 Sonnise Way/Doccoa , GA 2D General PID Anathment Street Homer , GA 21 General PID
Going layed Conference Committee (page layed Conference Conterns (COT) Marbert Going Layed Conference Committee (COT) Morgania layed Count (A) Morgania layed (COT) Morgania layed Count (A) Morgania layed (COT) Morgania (COT) Mor	GAGSS0044 GAGSS0047	Whigham	Grady	Southwest District - Albany Ochlockonee	General Privat Courted Falsis General (FD General Privat Courted Falsis General FD General Privat Courted Falsis General FD General	Privately Queend Sacility Federal Sacility U.S. Conserves to IETECE Rivately Queend Sacility From the Control Sacility From t	2020-03-06	2003-06-03 2003-06-03 2003-06-03 2003-06-03 2003-06-03 2003-06-03 2003-06-03 2003-06-03 2003-06-03 2003-06-03 2003-06-03 2003-06-03 2003-06-03 2003-06-03	2005-03-21 2005-03-21 2005-03-21 2005-03-21 2005-03-21 2005-03-21 2005-03-21 2005-03-21 2005-03-21 2005-03-21	8051	8051	0.010	14.337223 20.895030 24.875580 23.206034 23.178840 24.235570 24.485570 23.117623 22.782189 24.530075 24.482861 24.776689	-84.324669	edit Sonten similariani. G-Si Sourani Richi edit Sonten Sourani Richi edit Sonten Sourani Richi International Sourani Richi International Sourani Richi International Sourani Richi Solita Sourani Sourani Richi Solita Sourani Solita Sourani Richi Solita Sourani Solita Sourani Richi Solita Sourani Solita Sourani Richi Solita So
Griffin Moose Family Family Center #1503 (Griffin Moose Family Center WPCP)	GAGS50055 GAGS50057	Giffin	Spaiding	Mountain District - Atlanta Flint	General Permit Covered Facility General PID Municipal	Privately Owned Facility In Effect	2020-03-06	2020-04-01	2025-03-31	8641	8641	0.0055	33.208034	-84.285049	5435 Zebulon RoadGettin . GA : General PID
Banks County Board of Education (Old Banks County Elementary School WPCP)	GAGSS0075 GAGSS0080 GAGSS0080 GAGSS0088 GAGSS0074 GAGSS0078 GAGSS0082 ware GAGSS002	Homer	Banks	Northeast District - Athens Savannah	General Permit Covered Facility General PID Municipal Municipal	School District in Effect	2020-03-06	2020-04-01	2025-03-21	8211	9211	0.115	34.329570	-83.504793	235 Evans Striomer - GA 20547 General PID
Georgia College and State University (East Campus WPCP)	GAGSSOOGB	Miledgeville	Raldwin	Northeast District - Athens Oconee	General Permit Covered Facility General PID Municipal	State Government in Effect	2020-03-06	2020-04-01	2025-03-31	8221	8221	0.010	33.117623	-83.186052	215 Lake Laurel Road NE. Mille General PID
Stephens County Schools (Old Middle School Site WPCP)	GAGS50078	Eastanoliee	Stephens	Northeast District - Athens Savannah	General Permit Covered Facility General PID Municipal Municipal	School District In Effect	2020-03-06	2020-04-01	2025-03-31		4952	0.009	34.520175	-88.558417 -83.255414	87 School CircleSastanollee . G. General PID
The New Harbor Light Marina (The New Harbor Light Marina WPCP) Christian Soiribual Alliance Inc. DBA Center for Soiribual Awareness (Center for Soiribual A	GAGSS0082 ware GAGSS0022	Lavonia Lakemont	Hart Rabun	Northeast District - Athens Savannah Mountain District - Cartersville Savannah	General Permit Covered Facility General PID Municipal General Permit Covered Facility General PID Municipal	Privately Owned Facility in Effect Privately Owned Facility in Effect	2020-03-06 2020-03-06	2020-04-01 2020-04-01	2025-03-31	4493 8661	4493,4952 8661,4952	0.0003		-83.035305 -83.433341	SATG Harbor Lieht Marina Rd.L. General PID 151 CSA LaneLakemont . GA 30 General PID
Griffin-Spalding County School System (Beaver Brook School WPCP) Fernwood Park, Inc. (Fernwood Park WPCP) JIM-N-I Water & Sewer System (JiM-N-I Water & Sewer System WPCP)		Griffin Fayetteville	Spaiding Fayette	Mountain District - Atlanta Flint Mountain District - Atlanta Flint	General Permit Covered Facility General PID Municipal General Permit Covered Facility General PID Municipal	School District In Effect Privately Owned Facility In Effect	2020-03-06 2020-03-06	2020-06-01 2020-06-01 2020-06-01	2025-03-31 2025-03-31	8211 6515	8211 6515,4952	0.013	33.319286 33.494489	-84.293655 -84.447106	251 Sindle RoGottle - GA 20223 General PID 541 Hishway 214Fayetteville - GGB0288 PID
JIM-N-I Water & Sewer System (JIM-N-I Water & Sewer System WPCP) Whitfield County Goard of Education (Westside Middle School WPCP)	GAGSS0085 GAGSS0093 GAGSS0099	Sycamore Rocky Face	Turner Whisfield	Southwest District - Albany Suwannee Mountain District - Cartenville Tennessee		Privately Owned Facility in Effect Privately Owned Facility in Effect School District in Effect	2020-03-06 2020-03-06		2025-03-31 2025-03-31	4952 8211	6515,4952 4952 8211	0.02	31.678528 34.785997	-83.616361 -85.050723	541 Hilmwav 216 Syyetteville , G-CAD248 PD 555 Bollo Nerven M.F. Josensone General PD 500 La Sayette M.E. SWINGOVE Self General PD
Hall County Board of Education (East Hall High School WPCP) Golden Isles Marina Master Association (Golden Isles Marina WPCP)	GAGS50100 GAGS50111	Gaineraille St. Simons Island	Hall Glynn	Northeast District - Athens Oconee Coastal District - Brunswick Satilla	General Permit Covered Facility, General PID Municipal General Permit Covered Facility, General PID Municipal	School District In Effect Corporation In Effect	2020-03-06 2020-03-06	2020-04-01 2020-04-01	2025-03-31 2025-03-31	8211 4952	8211 4952	0.028	34.334440 31.168600	-83.741670 -81.416898	Georala Hav 129 North Gainera General PID 206 Marina DriveSt. Smoots Isla General PID
With the Control of t	GAGSS0100 GAGSS0111 GAGSS0118 GA020155 GAGSS0109	Crandall Keysville	Murray Burke	Mountain District - Cartenville Coosa East Central District - Augusta Savannah	General Frent Courted Science, General PDD Mulcipal Courted French Frenc	School District in Effect School District in Effect Capparation in Effect Americanity in Effect Manicanity in Effect Manicanity Manica	2020-03-06 2021-06-24	2003-04-01 2003-04-01 2003-04-01 2003-04-01 2003-04-01 2003-04-01 2003-04-01 2003-04-01	2025-03-21 2025-03-21 2025-03-21 2026-06-20 2025-03-21	4493 8661 8211 6515 4952 8211 8211 8211 4952 7022 4952	8211 4952 7032 4952 4952	0.039	23.110386 23.69469 21.578628 24.78639 21.136440 21.166820 24.89551 23.240318 27.70280 23.45579 24.216326 22.071243	-84.730191 -82.218199	MacLairpeine St. Milliotzes. General Ros. 200 Marco Books, Sarros Gen
Randolph County Board of Education (Randolph-Clay High School WPCP) Mount Zion United Methodist Church Ministries (Mount Zion United Methodist Church W	PCPI GAGSS0110	Cuthbert Mt. Zion	Randolph Carroll	Southwest District - Albany Chattahoochee Mountain District - Atlanta Tallapoosa	General Permit Covered Facility General PID Municipal General Permit Covered Facility General PID Municipal	Privately Owned Facility in Effect Non-Government in Effect	2020-03-06 2020-03-06	2020-04-01 2020-04-01	2025-03-31 2025-03-31	8661	4952 8661	0.030	31.760290 33.635797	-84.794170 -85.186049	36S1 GA Hwy 26Guthbert , GA General PID 46BS Hishway 16, Mt. Zion, Gec General PID
Randolph Courn) Based of Education (Randolph Clay Wigh School WPCP) Mourt Zie Unidead Methodict Church Milested Mourt Zion United Methodist Church Wilester Beichardt Uniestriy (Beichardt University WPCP) Franklin Management Company, Inc. (Swarzash Piess Mobile Home Park WPCP) Athers Y Camp Chattoogs (Mthens Y Camp Chattoogs WPCP)	GAGSS0124 GAGSS0127	Waleska Garden City	Cherokee Chatham	Mountain District - Cartenville Coosa Coastal District Ozeechee	General Permit Covered Facility General PID Municipal General Permit Covered Facility General PID Municipal	Privately Owned Facility In Effect Privately Owned Facility In Effect	2020-03-06 2020-03-06	2020-04-01 2020-04-01	2025-03-31 2025-03-31 2025-03-31		8661 4952 4952 7032	0.024	34.318626 32.071343	-84.554652 -81.188550	GA Hav 140 Walerka - GA 30081 General PID 1518 Dean Forest Rd. Garden C. General PID
Athens Y Camp Chattoogs (Athens Y Camp Chattoogs WPCP) Desiring County Board of Education (Marcay Education Center WPCP)		Tallulah Falls Opuelandile	Rabun	Mountain District - Cartersville Savannah Mountain District - Affanta Chattahoor has	General Permit Covered Facility General PID Municipal General Permit Covered Facility General PID Municipal General Permit Covered Facility General PID Municipal	Privately Owned Facility In Effect County Government In Effect	2020-03-06		2025-03-31	4952 7032 9411 6515	7032	0.0056		-83.411704 -84.975930	1000 Y Camp RoadTallulah Falls General PID 4841 Milihawa Chrantavalla, G. General RID
Royce Country Corners LLC. (Country Corners Community WPCP) Electric Cornils Corn.	GAGSS0136 GAGSS0141 GAG930065	Athers Wayneshoon	Clarke Burke	Northeast District - Athens Oconee	General Permit Covered Facility General PID Municipal General Permit Covered Facility General PID Municipal Municipal	Privately Owned Facility In Effect Communication In Effect	2021-08-25	2020-06-01 2021-09-01 2021-07-01	2025-03-21 2025-03-21 2022-11-20	6515	9411 6515 0341		33.673890 34.019530 32.954680 31.302670	-83.329295 -87.169430	MSS Highway 29 Nathers, GA. General PID 400 Competer Infollographism. Animal Equation Operations (NEOCS) Consent AS ASD In 1000 ALI Consent LAS ASD (200 to 1000 ALI INSDES
New Hope Plantation Mobile Home Park, Inc. (New Hope Plantation Mobile Home Park)		Brunswick	Glynn	Coastal District - Brusswick Satilla	General Permit Covered Facility General PID Municipal	Corporation in Effect	2020-03-06	2021-07-01 2020-06-01		4952	4952	0.034	31.302670	-81.448240 8f 147228	SALOUS 17 NBrumwick, GA 21 General PID
Rockdale County Public Schools (L. H. House Elementary School WPCP) File Reals County Public Schools (A. House Elementary School WPCP)	GAG550342	Conyers	Rockdale Close	Mountain District - Atlanta Upper Ocmulgee	General Permit Covered Facility General PID Municipal	School District In Effect	2020-03-06	2020-04-01	2025-03-31	8211 6715	8211 6715	0.014	33.722031	-84.007140	2920 Highway 20 Orthocover General PID 20 Control of the Control Con
Pruitt Corporation (Pruitt Neath of Monroe WPCP)	GAGG60119 GAGG50142 GAGG50143 GAGG50147 GAGG50148	Forsyth	Monroe	West Central District - Macon Ocrulgee	General Permit Covered Facility General PID Municipal	Privately Owned Facility In Effect	2020-03-06	2020-04-01	2035-13-31 2025-03-31 2025-03-31 2025-03-31 2025-03-31 2025-03-31	8051	0241 4952 4941 8211 6515 8051 8051 6515	0.095 0.034 1.60 0.014 0.58 0.012	33.153303	-83.956631 83.014095	4796 GA 42 Nicotti GA 2102 General PD
R Home Rentals, LLC. (Acres of Shade Mobile Home Park WPCP)	G4G550151	Cataula	Hamis Manne	West Central District Macon Chattahoochee	General Franchis Consende General Consensed Franchis Consensed Franchi	Privately Owned Facility In Effect	2021-09-21	2021-01-01 2020-04-01 2020-04-01 2020-04-01 2021-03-16 2021-03-16 2021-001 2020-04-01	2025-03-31	6515	6515		24.270585 23.722031 23.923032 23.152303 24.145521 22.65393 22.900639 23.326722	-84.988462	300 Acres of Shade DiCastala - General PID 1570 Death of Death County County (Shade DiCastala - General PID)
Above Vary Outropy (Howes Vary Outropy MSV) Despis Courty Reserved of Assem (Marker Section Court WSV) Despis Courty Reserved. (Except Section Court MSV) Despis Courty Section (Life Section Section Court MSV) Despis Courty Section (Life Section Court MSV) Despis Courty Section (Life Section Court MSV) Despis Court MSV Despis Section (Life Section Court MSV) Despis	GAGSS0145 GAGSS0146 GAGG0001	Griffin	Spaiding	Mountain District - Centervalles Sunseauch Mountain District - Andreas Confirmation and East Control Cast - Andreas Confirmation and Cast District - Angeles Control Cast - Angeles Ca	George French Courted Science, Geology (French Courte) Administration of Courted French Fren	Privately Owned Facility Court of Comment Privately Owned Facility In Iffect Corporation In Iffect Privately Owned Facility In Iffect Privately Owned Facility In Iffect Privately Owned Facility In Iffect Corporation In Item Corporation In Item Corporation In Item Corporation In Item Co	2020-03-06	2030-04-01 2030-04-01 2018-07-01	2025-03-21 2025-03-21 2023-06-20	6515	4952 6515	0.005	33.326722 32.106683	-84.291889	SIXO Crean Sectionals in the Countries (III) SIX Cream Sectional III Countries (III) SIX Cream Sectional III Countries (III) SIXO Cream Sectional III Cou
Foulse, City of (Blaconingslate MCP) Catton, Cuty of (Catton WT) Earth, Cuty of (Catton WT) Banks County Board of Commissioners (Moustain Creek WTP) Finit County Mater Authority (Bands of Spring WTP) Washington, City of (Facility WTP) Listlywine, City of (Facility WTP) Listlywine, City of (Facility WTP)	GAGG40001 GAGG40003	Canton	Cherokee	Wastewater Regulatory Proess Cooss	General Permit Covered Facility General Water Treatment Plant Municipal	Municipality In Effect	2020-12-31 2020-12-31	2021-01-01 2021-01-01	2025-12-21 2025-12-31	4941	4952 4941 4941	5.45	34.239478 33.474722	-81.250077 -84.486021	200 Blank hand Common Front States 200 Blank hand Common Front States A Common States (States A) Common States (States A) All Common States (States A) Common States (States A) All Common States (States A) Common States (States A) All Common
Banks County Board of Commissioners (Mountain Creek WTF)		Alto	Banks	Wastewater Regulatory Proera: Savannah	General Permit Covered Facilin, General Water Treatment Plan Municipal General Permit Covered Facilin, General Water Treatment Plan Municipal General Permit Covered Facility, General Water Treatment Plan Municipal	Municipality in Effect Municipality in Effect County Government in Effect	2020-12-31			4941	4941	5.45 1.15 1.0 4.0 2		-84.480071 -81.120000 -81.120800	SIG Whispoorwill WavAto . GA General Water Treatment Plant
Poli: County Water Authority (Deaton Springs WTP) Washington, City of (Aonia WTP)	GAGG40007 GAGG40002 GAGG40008	Aragon Washington	Polk Wilkes	Wastewater Regulatory Progras Coosa Wastewater Regulatory Progras Savannah	General Permit Covered Facility General Waster Treatment Plant Municipal General Permit Covered Facility General Waster Treatment Plant Municipal	County Government in Effect Municipality in Effect	2020-12-31 2020-12-31	2021-01-01 2021-01-01	2025-12-31 2025-12-31	4941 4941	4941	4.0	34.076113 33.792841	-85.042018 -82.863169	1341 Tavlorrulle RdAcason, GA General Water Treatment Plant 3651 Thomson Highway/Washin General Water Treatment Plant
Lafayette, City of (Lee School WTP) Newton County (Comish Creek WTP)	G4G640008 G4G640009	COVINGTON	Walker Newton	Wall-seath Faeddard Vietra Salashoun Wall-seath Faeddard Vietra Cosia Wall-seath Faeddard Vietra Cosia Wall-seath Faeddard Vietra Cosia Wall-seath Faeddard Vietra Comique Wall-seath Faeddard Comique Wall-seath Fa	General Frent Courted Science, General Water Insultante Ana Mucleopal General Frent Courted Facility, General Water Tensistent Rain Machigan Analysis of the Courted Science Courted Science Analysis of Courted Facility Machigan General Frent Courted Science, General Water Tensistent Rain Mucleopal General Frent Courted Science General Water Tensistent Rain Mucleopal Annual Frent Courted Science Courted Facility Courted Facility Rain Machigan Annual Frent Courted Science Courted Facility Rain Machigan Annual Frent Courted Facility General Water Tensistent Rain Mucleopal Annual Frent Courted Facility General Water Tensistent Rain Mucleopal Annual Facility Rain Facility Rain Facility Rain Rain Facility Rain Rain Rain Facility Rain Rain Rain Rain Rain Rain Rain Rain	Courty Government in Effect Manicipality in Effect Courty Government Manicipality in Effect Courty Government Courty Gov	2000-12-31 2000-12-31	2021-01-01 2021-01-01 2021-01-01 2021-01-01 2021-01-01	2025-12-31 2025-12-31 2025-12-31 2025-12-31 2025-12-31	4941	4941 4941 4941 4941 4941	10 10 20	34.076113 33.792841 34.654530 31.548650 34.472431 33.111257	-85.279067 -83.798741	168 Cld Lee School RdusFayette GAN-8879bater Treatment Plant 11905 Alcove RoadCOVINGTON General Water Treatment Plant
Summerville, City of (Summerville WTP) Forsyth, City of (Box Ankle WTP)	GAGG40011	Summerville Forsyth	Chattooga Monroe	Wastewater Regulatory Prograi Coosa Wastewater Regulatory Prograi Octologee	General Permit Covered Facility General Wister Treatment Plant Municipal General Permit Covered Facility General Wister Treatment Plant Municipal	Municipality In Effect Municipality In Effect	2020-12-31 2020-12-31	2021-01-01	2025-12-31	4941 9511	9511	2.5	34.472431 33.111257	-85.346861 -83.968827	1082 Filter Plant RoadSummers General Water Treatment Plant 1242 Boxankie RdForsyth - GA 1 General Water Treatment Plant
Cussets - Chattahoochee County (Pathy Drive Well #1 WTP) Macon Water Authority (Frank C. Amerson WTP)	GAG640013 GAG640016	Cussetta Macon	Chattahoochee Bibb	West Central District - Macon Chattahoochee Wastewater Regulatory Prograi Octrulgee	General Permit Covered Facility, General Wister Treatment Plant Municipal General Permit Covered Facility, General Wister Treatment Plant Municipal	County Government in Effect Municipality in Effect	2021-01-01 2020-12-31	2021-01-01 2021-01-01	2025-12-31 2025-12-31	4941 4941	6941 6941 6941 6941 6941 6941 6941 6941	60	32.297922 32.898232	-84.787539 -83.654859	12S Pathy DriveCussetta , GA 318Serral Water Treatment Plant 703 Riverbend DriMacon , GA 31 General Water Treatment Plant
Twiggs County Board Of Commissioners (Twiggs County Industrial Park WPCP) Carternille, City of (Clarence B. Walker WTP)	GAG278063 GAG660017 GAG660018	Jefferspruille Cartersville	Twiggs	West Central District - Meccan Consulges Waterwater Readstow Prisents Cocces Waterwater Readstow Prisents Cocces Waterwater Readstow Prisents Contributions Waterwater Readstow Prisents Contributions Waterwater Readstow Prisents District Waterwater Readstow Prisents District Waterwater Readstow Prisents Cocces Waterwater Readstow Prisents Contributions Waterwater Readstow Prisents Contributions Waterwater Readstow Prisents Contributions Waterwater Readstow Prisents Contributions Waterwater Readstow Prisents Contribution Waterwater Readstow Prisents Contribution Waterwater Readstow Prisents Contribute	General Privat Courted Enrich, General Water Transmer Best Macigar General Privat Courted Enrich General Sandrate General Macigar General Privat Courted Enrich General Sandrate General Privat Courted Enrich General General Rein General Privat Courted Enrich General Privat Cou	Coury Government Marcigal Water Gallett Marci	2020-01-15 2020-12-31	2020-02-01 2021-01-01 2021-01-01	2025-01-31 2025-12-31 2025-12-31	4952 4952	4952 4952	0.0300 7.48 1.5 23	32.612220 34.154720	-83.253056 -84.755079	MODI AL dos Basin Monte (Monte Carlo Manufest Carlo
Carternille, City of (Clarence B. Waller WTP) Madison, City of (Madison WTP) Douglas County (Bear Creek WTP)	G4G640021	Madison Douglasville	Morgan Douglas	Wastewater Regulatory Prograi Oconee Wastewater Regulatory Prograi Chattahoochee	General Permit Covered Facility General Wister Treatment Plant Municipal General Permit Covered Facility General Wister Treatment Plant Municipal	Municipality In Effect Municipality In Effect	2020-12-31 2020-12-31	2021-01-01	2025-12-31	4941 4941	4941	1.5 23	34.154720 33.601446 33.671758	-83.464390 -84.792155	457 N 2nd StMadison , GA 2065 General Water Treatment Plant 4920 Grav RdDouatavallle - GA 1 General Water Treatment Plant
Dougles Courty (Bart Crise WCP) Germellon, Cory of Forensham WCP) Forensham Cory of Forensham WCP) Forensham Cory of Forensham WCP) Barter, Cory of Barbon WCP) Barbon, Cory of Barbon WCP) Barbon, Cory of Barbon WCP) Barbon, Cory of Barbon WCP) Cory of Cory of Barbon WCP) Cory of Cory of Barbon WCP) Cory of Cory of Cory of Barbon WCP) Cory of Cory o	GAGG40024 GAGG40025	Greensboro Senola	Greene Cowets	Wastewater Regulatory Progras Oconee Wastewater Regulatory Progras Flint	General Permit Covered Facility, General Winter Treatment Plan: Municipal General Permit Covered Facility, General Winter Treatment Plan: Municipal	Municipal or Water District In Effect Municipal or Water District In Effect	2020-12-31 2020-12-31	2021-01-01 2021-01-01	2025-12-31 2025-12-31	4941 4941	4941			-83.237894 -84.545504	2G70 Madixon HawGreensboro General Water Treatment Plant 740 Rockswaw RdSenoia . GA 3i General Water Treatment Plant
Newton Utilities (Hershall B. Norred WTP) Jasper, City of (Jasper WTP)	GAGG40025 GAGG40027 GAGG40028 GAGG40036 GAGG40029	Newman Jasper	Coweta Pickens	Wastewater Regulatory Proera: Chattahoochee Wastewater Regulatory Proera: Coosa	General Permit Covered Facility General Wister Treatment Plant Municipal General Permit Covered Facility General Wister Treatment Plant Municipal	Municipality In Effect Municipality In Effect	2020-12-31 2020-12-31	2021-01-01 2021-01-01 2021-01-01 2021-01-01 2021-01-01	2025-12-31 2025-12-31 2025-12-31 2025-12-31 2025-12-31	4941 4941	4941	.750 1.0 0.200 0.15 4.6 3.0 0.72 2.0	33.317993 33.375600 34.466259 34.553021 33.65696 34.228193	-84.784397 -84.416340	251 Waterworks RoadNewron. General Water Treatment Plant 127 Woodlane Driaszer . GA 30 General Water Treatment Plant
Baldwin, City of (Baldwin WTP) Columbia County (Clarks Hill WTP)	GAG640036 GAG640029	Baldwin Appling	Habersham Columbia	Wastewater Regulatory Progra Chattahoochee Wastewater Regulatory Progra Sasannah	General Permit Covered Facility, General Wister Treatment Plan: Municipal General Permit Covered Facility, General Wister Treatment Plan: Municipal	Municipality In Effect County Government In Effect	2020-12-31 2020-12-31	2021-01-01 2021-01-01	2025-12-31 2025-12-31	4941 4941	4941 4941	0.200	34.553021 33.636996	-83.563074 -82.255301	288 Coldwater Drivellaldwin . 6 General Water Treatment Plant 5776 Clarks Hill Road-Apoline . G General Water Treatment Plant
Cumming, City of (Cumming WTP) Clayton County (William J. Hooper WTP)	GAGG60033 GAGG60034 GAGG60035	Cumming Stockbridge	Forsyth Clayton	Wastewater Regulatory Progras Chattahoochee Wastewater Regulatory Progras Octoulgee	General Permit Covered Facility, General Winter Treatment Plan: Municipal General Permit Covered Facility, General Winter Treatment Plan: Municipal	Municipality in Effect Municipality in Effect	2020-12-31 2020-12-31	2021-01-01 2021-01-01 2021-01-01	2025-12-31 2025-12-31 2025-12-31	4941 9511	4941 9511 4941	4.6	34.228193 33.526979 33.605284	-84.128548 -84.177094	925 Dahloneau New Cummins - General Water Treatment Plant 70 Calubale Distocktridee - GA - General Water Treatment Plant
	GAGG40037	Union Point Lakemont	Greene Rabun	Wastewater Regulatory Proets: Ogrechee Wastewater Regulatory Proets: Tennessee	General Permit Covered Facility General Wister Treatment Plant Municipal General Permit Covered Facility General Wister Treatment Plant Municipal	Municipality In Effect Municipality In Effect	2020-12-31 2020-12-31	2021-01-01	2025-12-31	4941 4953	4953	0.72 2.0		-83.037930 -83.415913	1100 Cecil Corry RoadLirion Po General Water Treatment Plant ISSI Shady LnLakemont . GA 301 General Water Treatment Plant
Athens-Clarke County (J.G. Beacham WTP) Hiswassee, City of (Rowe Canapp WTP)	GAGG600013 GAGG600011	Athens Hawassee	Clarke Towns	Wastewater Regulatory Prograi Oconee Wastewater Regulatory Prograi Tennessee	General Permit Covered Facilin, General Water Treatment Plan Municipal General Permit Covered Facilin, General Water Treatment Plan Municipal General Permit Covered Facilin, General Water Treatment Plan Municipal	County Government in Effect Municipality in Effect Municipality in Effect	2020-12-31 2020-12-31	2021-01-01 2021-01-01	2025-12-31 2025-12-31	4941 4941	4941 4941 1623	.8 0.500 2.4 2.0	33.972016 34.937897 33.067780	-83.284063 -83.746353	BOD Waterworks Drikhens .GA. General Water Trustment Plant GG. Eurosco Liniforwanse .GA. 1 General Water Trustment Plant 131 Jackson Sendialmentalle . General Water Trustment Plant
Barnesville, City of (Towaliga River WTP) Madison, City of (Lake Oconee WTP)		Barnesville Madison	Lamar Morean	Wastewater Regulatory Prograi Occusiges Wastewater Regulatory Prograi Occuse	General Permit Covered Facility General Wister Treatment Plant Municipal General Permit Covered Facility General Wister Treatment Plant Municipal	Municipality In Effect Municipality In Effect	2020-12-31 2020-12-31		2025-12-31	1623 4941	1623 4941	2.4	33.067780 33.609921	-84.156060 -83.383476	219 Jackson RoadSamessille - C General Water Treatment Plant 1121 Briar LnMadison - GA 2001 General Water Treatment Plant
Toccoa, City of (Toccoa WTP) Dalton Utilities (Parrot WTP)	GAGG60045 GAGG60051	Toccoa Dalton	Stephens Whitfield	Wastewater Regulatory Progras Sasannah Wastewater Regulatory Progras Cooks	General Permit Covered Facility General Water Treatment Plant Municipal General Permit Covered Facility General Water Treatment Plant Municipal	Municipal or Water District In Effect Municipality In Effect	2020-12-31 2020-12-31	2021-01-01 2021-01-01	2025-12-31 2025-12-31	4941 4941	4941		34.610139 34.789897	-83.356472 -84.881663	2611 Falls RdToccoa , GA 20577 General Water Treatment Plant 4410 Mitchell Bridge RoadCalts General Water Treatment Plant
Interesting, cut of forest Canago or or you can be compared to the compared to	GAG640046 GAG640048	Sparta Bogart	Hancock Jackson	Wastewater Regulatory Prograi Oconee Wastewater Regulatory Prograi Oconee	General Frent Courted Science, General Water Insultante Ana Mucleopal General Frent Courted Facility, General Water Tensistent Rain Machigan Analysis of the Courted Science Courted Science Analysis of Courted Facility Mucleopal General Frent Courted Science, General Water Tensistent Plant Mucleopal General Frent Courted Science General Water Tensistent Plant Mucleopal General Frent Courted Science General Water Tensistent Plant Mucleopal Analysis of Courted Science Courted Tensistent Courted Plant Mucleopal General Frent Courted Science Courted Tensistent Courted Plant Mucleopal General Frent Courted Science Courted Science Courted Tensistent Plant Mucleopal General Frent Courted Science Courted Science Courted Tensistent Courted Plant Mucleopal General Frent Courted Science Courted Science Courted Tensistent Courted Plant Mucleopal General Frent Courted Science Courted Science Courted Tensistent Courted Plant Mucleopal General Frent Courted Science Courted Science Courted Science Courted Tensistent Courted Plant Mucleopal General Frent Courted Science Courted	Municipality in Effect Municipality Municipal or Water Edutics Municipality Municipality Municipality Municipality Municipality Municipality Municipality Municipal or Water Edutics Municipal or Water Edutics Municipal or Water Edutics In Effect Municipal or Water Edutics In Effect	2020-12-31 2020-12-31	2021-01-01 2021-01-01 2021-01-01 2021-01-01 2021-01-01	2025-12-31 2025-12-31 2025-12-31 2025-12-31 2025-12-31	4941 4941	4941 4941 4941,1623 4941 4941	90.3 1.1 21	23.609021 34.610129 34.789897 33.287980 23.989311 34.113581	-83.053662 -83.510202	Silication Studiesteads. Court with Praturest Part Million Million, 2007 Court without Praturest Part Million Millions, 2007 Court Without Praturest Part Millions Millions, 2007 Court Without Praturest Part Millions, 2007 Court Without Millions, 2007 Court Part Millions, 2007 Court Without Millions, 2007 Court Part Millions, 2007 Court Without Millions, 2007 Court Part Millions,
Upper Occoree Rasin Water Authorby (Bear Creek Water Treatment & Transmission) Jeffenson, City of (Jeffenson WTP) Montricello, City of (Montricello WTP) Bowdon, City of (Bowdon WTP)	GAG640049 GAG640053	Jeffenan Monticello	Jackson Jasper	Wastewater Regulatory Prograi Oconee Wastewater Regulatory Prograi Oconee	General Permit Covered Facility General Wister Treatment Plant Municipal General Permit Covered Facility General Wister Treatment Plant Municipal	Municipal or Water District In Effect Municipality In Effect	2020-12-31 2020-12-31	2021-01-01	2025-12-31	4941 1623	4941 1623 4941	0.75	34.113581 33.332753	-83.566470 -83.698333	220 Kissam Sciefferson , GA 205 General Water Treatment Plant 2055 Post Robbotticello , GA 2056/neral Water Treatment Plant
Bowdon, City of (Bowdon WTP) Buford, City of (Buford WTP)	GAGGA0054 GAGGA0055	Students of the control of the contr	Laurents Country Co	Wisinewater Rendators Virona: Terroreses Wisinewater Rendators Virona: Concer Wisinewater Rendators Virona: Condiges Wisinewater Rendators Virona: Condiges Wisinewater Rendators Virona: Concer Wisinewater Rendators Virona: Contrologiculum Wisinewater Rendators Virona Wisinewater Rendato	General Permit Covered Facility General Water Treatment Plant Municipal General Permit Covered Facility General Water Treatment Plant Municipal	Amount of column Amount of c	2000 1-24 ii 2000	2021-01-01 2021-01-01 2021-01-01	2025-12-31 2025-12-31 2025-12-31	600 1 1 1 1 1 1 1 1 1 1 1 1 1 1 1 1 1 1		2.0 1.3	33.332753 33.536675 34.161093	-0.1 30003 -0.1 30003 -0.1 300000 -0.1 300000 -0.1 30000 -0.	Bill Oligan 20 Deur Beisen der Gener der im Franzen Fast. 20 The Mannesche Marie Gener Beim Franzen Fast. 20 The Mannesche Marie Gener Beim Franzen Fast. 20 Gener Steine Gener Beim Franzen Fast. 20 Gener Steine Gener Gener Gener Beim Franzen Fast. 20 Gener Steine Gener Gener Gener Beim Franzen Fast. 20 Gener Gener Gener Gener Gener Beim Franzen Fast. 20 Gener Gener Gener Gener Gener Gener Beim Franzen Fast. 20 Gener Gene
Balland, Cay of Balland WTTI Balland Cay of Balland WTTI Balland Cay of Balland Cay of Balland WTTI Balland Cay of Balland Cay	GAGG4005G GAGG40057 GAGG4005B	Warrenton Port Wentworth	Warren Chatham	Wisewards Readstor Primas Chathebooche Wisewards Readstor Primas (Participation of Wisewards Readstor Primas (Seastranh Wisewards Readstor Primas Coorne Wisewards Readstor Primas Coorne Wisewards Readstor Primas Coorne Wisewards Readstor Primas Chathebooche Wisewards Readstor Primas Coorne Wisewards Readstor Primas (Primas Terrossee Wisewards Readstor Primas (Coorne Wisewards Readstor Primas (Coorne) Wisewards Readstor Primas (Coorne)	General Private Coursel Each, General Was Teachers Files Makeige General Private Coursel Each General Was Teachers Files Moderal Bred Makeige General Private Coursel Each General Was Teachers Files Moderal General Private Coursel Files Moderal General Private Coursel Each General Private Coursel Each General Private Coursel Files Moderal General Private Coursel Files Mo	Manicipal or Water Claster Manicipality Ma	2020-12-31 2020-12-31	2021-01-01 2021-01-01 2021-01-01 2021-01-01	2025-12-31 2025-12-31 2025-12-31 2025-12-31	4941 4941	4941 4941 4941 4952 4941 4941 4941 4941		33.368976 32.149645	-82.757038 -81.179099	1907 Maryfeld RdWarneston . G. General Water Treatment Plant 6183 GA 21Port Westworth , G. General Water Treatment Plant
Social Circle, City of (Social Circle WTP) Crawford, City of (Crawford WTP)		Social Circle Crawford	Walton Oglethorpe	Wastewater Resulatory Proera: Oconee Wastewater Resulatory Proera: Savannah	General Permit Covered Facility General Water Treatment Plant Municipal General Permit Covered Facility General Water Treatment Plant Municipal	Municipality In Effect Municipality In Effect	2020-12-31 2020-12-31	2021-01-01 2021-01-01	2025-12-31 2025-12-31	4952 4941	4952 4941	0.01 0.450 1.3 5.045	33.368976 32.400645 33.605877 33.878884 33.474246 33.961892 44.862000 33.255317 34.408009 25.18772 33.588465 33.8222633	-83.744190 -83.140950	264G Jersev Social Circle RdSoc. General Water Treatment Plant 779 Waterworks RdCrawfood. I General Water Treatment Plant
Augusta, City of (Highland Avenue WTP) Cobb County Marietta Water Authority (James E. Quaries WTP)	GAGGADDGS GAGGADDGS GAGGADDG71 GAGGADDGA GAGGADDGA	Augusta Marietta	Richmond Cobb	Wastewater Regulatory Progra: Savannah Wastewater Regulatory Progra: Chattahoochee	General Permit Covered Facility, General Wister Treatment Plan: Municipal General Permit Covered Facility, General Wister Treatment Plan: Municipal	Municipality In Effect Municipal or Water District In Effect	2020-12-31 2020-12-31	2021-01-01 2021-01-01	2025-12-31 2025-12-31	4941 4941	4941 4941	1.3 5.045	33.474249 33.961892	-82.034945 -84.423874	2835 Central AveAurusts - GA 3 General Water Treatment Plant 4402 Lower Roswell Robbanietts (GANSOWERS Treatment Plant
Dade County Water Authority (Dade WTP) Henry County Water Authority (Towalies WTP)	GAG640071 GAG640064	Trenton Locust Grove	Dade Henry	Wastewater Regulatory Progra: Tennessee Wastewater Regulatory Progra: Upper Comulgee	General Permit Covered Facility General Wister Treatment Plant Municipal General Permit Covered Facility General Wister Treatment Plant Municipal	Municipal or Water District In Effect Municipality In Effect	2020-12-31 2020-12-31	2021-01-01 2021-01-01	2025-12-31 2025-12-31	4941 4941	4941	34	34.863200 33.326317	-85.498295 -94.133347	GARD Highway 136Trenton - GA - General Water Treatment Plant 1147 Indian Creek Rid, ocust Gri - General Water Treatment Plant
Etowah Water & Sewer Authority (Hightower WTP) Calhoun, City of (Mauldin Road WTP)	G4G640074	Dawsonville Calhoun	Dawson Gordon	Wastewater Regulatory Progra Coosa Wastewater Regulatory Progra Coosa	General Permit Covered Facility General Wister Treatment Plant Municipal General Permit Covered Facility General Wister Treatment Plant Municipal	Municipality In Effect Municipal or Water District In Effect	2020-12-31 2020-12-31	2021-01-01 2021-01-01 2021-01-01 2021-01-01 2021-01-01 2021-01-01	2035-12-31 2035-12-31 2035-12-31 2035-12-31 2035-12-31 2035-12-31	4941 4941	4941	.3 0.864	34.408909 34.518732	-84.102503 -84.952933	101 Water Plant RdDawsonville General Water Treatment Plant 500 Mauldin Rd. Calhous. Geon General Water Treatment Plant
Carroll County Water Authority (Snake Creek WTP) Lincolnton, City of (James Allen Reed WTP)	GAG640076 GAG640078	Carrollton	Carroll	Windowster Regulatory Program Tallapoosa Windowster Regulatory Drogram Saysonsh	General Permit Covered Facility General Water Treatment Plant Municipal General Durmit Covered Socility General Water Treatment Plant Municipal	Municipality In Effect Municipality In Effect	2020-12-31 2020-13-31	2021-01-01 2021-01-01	2025-12-31 2025-12-31	4941	4941 4941	0.864 8 0.015	33.589485 33.632163	-84.950154 -82.432269	1162 Cross Plains Nuiett RdCarr General Water Treatment Plant 2247 Mr Cormick Madel Incolors, General Water Treatment Plant
Notia Water Authority (Lake Nottely WTP)	GAGG40080	Stairruite Deate Sees	Union	Windowster Resulatory Proess Tennessee	General Permit Covered Facility General Water Treatment Plant Municipal	Municipal or Water District In Effect	2020-12-31	2021-01-01 2021-01-01	2025-12-31 2025-12-31	4941	4941	.04		-84.079900 er oeroeo	9813 Notfely Dam Rolliamulle General Water Treatment Plant
Dalton Utilities (Freeman Springs WTP) Perry, City of (Perry # 2 WTP) Perry, City of (Perry # 2 WTP)	GAG640082 GAG660075 GAG640083	Perry	Houston	Wisstewater Resulatory Proera: Coosa West Central District - Macon Ocmulgee Wastewater Resulatory Proera: Upper Ocmulgee	General Permit Covered Facilin, General Water Treatment Plan Municipal General Permit Covered Facilin, General Water Treatment Plan Municipal General Permit Covered Facility, General Water Treatment Plan Municipal	Municipality in Effect Municipality in Effect	2020-12-31	2021-01-01 2021-01-01	2025-12-31 2025-12-31	4941	4941 4941 4941	2.0 4.0 1.0 0.25	32.456151	-83.737859 84.010307	110 Woodlawn Disselver , GA General Water Treatment Plant 200 Con Atlitude Wife Committee Control of Control
Perry, City of (Perry 4 2 NP) Rochdish Cortig (Big Bigs pers NP) Cochas, City of (New 82 Cty Bars WF9) Highlysish souly planningson Cash Bars 2) Barringson Citiy (Bars 1) Boose Farm Graphic Packaging International, Inc., (Perry Canton Facility) Relevant Unionship (Wolfsel). Canton WGP)	GAGG40086	Rocky Face Perry Conyers Cochran Moretasuma Moretasuma Moretasuma Wortes Valenty Waleska	Bleckley	Was Central District - Macco Cornulgie Was Central District - Macco Circulgie Was Central District - Macco First Was Central District - Macco First Was Central District - Macco First Morthwast District - Macco Cornulgie Mourtain District - Central Cornulgie Mourtain District - Central Cornulgie Mourtain District - Central Cocos Coastal District - Asheros Morthwast District - Asheros Corneas Morthwast District - Asheros Corneas	General Pormit Covered Scales. General Water Instanteur Rats Muclicipal General Pormit Covered Scales. General Water Testaturer Rats Muclicipal General Pormit Covered Scales. Averal Feeding Coveration, 101 Industrial General Pormit Covered Scales. Averal Feeding Coveration, 101 Industrial General Pormit Covered Scales. Averal Feeding Coveration, 101 Industrial General Pormit Covered Feedin. Averal Feeding Coveration, 101 Industrial Industrial Industrial Industrial Feeding Coveration, 101 Industrial Industrial Industrial Industrial Industrial Industrial Industrial Industrial Industrial Industrial Industrial Industrial Covered Scales. General Lett New 102015 2000; Industrial General Pormit Covered Scales. General Lett New 102015 2000; Industrial	Manicipal or Water Clatrict in Effect Corporation in Effect in Effect in Effect in Effect Animal Feeding Operation in Effect Animal Feeding Operation in Effect Corporation in Effect Private Institutional Developme in Effect	2021-01-01	2021-01-01	2025-12-31	4941	4941	0.25	24.957491 24.760701 22.466151 23.66351 23.66352 22.28961 22.366550 23.866570 22.461357 24.31350 24.31350 24.31350	-83.372417 83.010331	SELT Marky Des Mildourals. General with "nament Plant Lift Wanders Des Marky C., General Water Personner Plant Mildoural Self Marky C., General Water Personner Plant Mildoural Mild Marky C., General Water Personner Plant Mildoural Mild Marky C., General Water Personner Plant Mildouran C., General Water Personner Plant Mildouran Self Marky C., General Water Plant Mildourance Manderson Annual Feeding Species on Mildouran Mildourance Manderson Annual Feeding Species on Mildouran Mildourance Manderson Annual Feeding Species (MILD) Mildourance Mildourance (MILD) Mildourance (MILD) Mildourance (MILD) Mildourance (MILD) Mildourance (MILD) Mildourance (MI
Barrington Dairy (Barn 1)	G4G930005	Montezuma	Macon	West Central District - Macon Flint	General Permit Covered Facility Animal Feeding Operations (NF Industrial	Animal Feeding Operation In Effect	2017-12-01	2021-01-01 2018-01-11 2018-01-11 2017-12-01 2017-12-01	2025-12-31 2022-11-30 2022-11-30 2022-11-30 2022-11-30	0241	0241		32.366550	-83.973260 83.000881	SCO Progressive RoadMonteour Animal Feeding Operations (NPOIS)
Graphic Packaging International, Inc. (Peny Carton Facility)	GAP050182	Perry	Houston	West Central District - Macon Ocrasigee	Individual IU Permit (Non-NPDI Pretreatment Industrial	Corporation in Effect	2017-11-29	2017-12-01 2017-12-01 2019-08-01	2022-11-30	8221	2657	0.0085	32.461357	-83.776129	305 W Percy PlanyPerry , GA 311 Pretreatment
Tim Merik Farm Banks County Sound of Commissioners (Industrial Park WPCP)	G4G920093		Caffee	Coastal District - Earnewick Satilla	General Permit Covered Facility General LAS AFD (300 to 1000) Industrial Industrial State Issued Permit II Land Application System Municipal	Privately Owned Facility In Effect	2019-02-11	2029-06-01	2024-07-21 2024-03-21 2026-01-31	0291	0291		31.566610	-82.731890	GA Heav 143. Wallerks. Georgia. Land Application System 3885 Danny Kirkland Road Mich General LAS AFO (100 to 1000 AU)
Keyls Daily	GA/020181 GA/G920068	Commerce Extorton	Banks Putnam	Marther Editors - America Seasonsh Marther Editors - Camerida Seasonsh Marther Editors - America Seasonsh		County Government in Effect Animal Feeding Operation in Effect	2021-01-22 2019-02-11	2021-02-01 2029-06-01	2024-03-31	0241	0241	0.045	23.196422	-83.454193 -83.418690 84.770315	443 Industrial Park BirdComme Land Application System 859 Twin Bridges Road Extonto Animal Feeding Operations (NFOSS), General LAS AFO (300 to 1000 AU)
Key's Dairy SUSO 4 Birmingham, LP (Marketplace at Birmingham Village WPCP) Smith Dairy Farm Inc	GAG920068 GAIS20827 GAG920099	Alpharetta Rayle	Fulton Wilkes	Mountain District - Atlanta Coosa Northeast District - Athens Savannah	General Privant Coursel Ratio Colomos (L. A. RO (2001) 1000) Indicated indicated interest and supplicated points (and supplicated points (and supplicated points) indicated interest and supplicated points (and supplicated points) indicated and that is made Ferrit Land Applications (private Coursel Private Coursel Ratio Coursel Private Coursel Ratio Coursel Private Coursel Ratio Coursel Private Coursel Ratio Coursel Ratio (and RATIO (2001) 1000) Indicated Coursel Private Coursel Ratio Coursel Ratio (and RATIO (2001) 1000) Indicated Coursel Ratio (and RATIO (2001) 1000) Indicated Coursel Ratio (2001) Indicated Cours	Corporation in Effect Corporation in Effect Privately Owned Facility in Effect Privately Owned Facility in Effect	2020-06-16 2022-06-28	2020-05-01 2022-07-01	2025-04-30 2024-03-31	0241	0241		34.166909 33.820830	-84.330315 -82.930540	GGD Derrochen Than Objective Annual Application System BGD Centrocking Assistation, C.A. Hard Profit Conference (IPUDIS), General LAS APO (): 1000 AVI), General LAS APO (100 to 1000 AVI), NPGES McWherter Exactioneran. C.A. Land Application System 2000 Multima Novi CAR Collass. Medica per Processing System 2000 Multima Novi CAR Collass. Medica per Processing Systems
Utilities, Inc. of Georgia (Skidaway Island WPCP)	GA3310941	Savannah Dallas	Paulding Paulding	Coastai District - snurswick Ogeechee Mountain District - Carterville Coosa	General Permit Covered Facility Mining and Processing Facilities Industrial	Privately Owned Facility In Effect Privately Owned Facility In Effect	2021-07-21	2020-07-01 2021-08-01	2025-05-30 2026-07-31	1423	1423	1.25 0.3250	31.958241 33.828336	-81.026556 -84.927141	We write the constitution of Land Appropriation bytering 2009 Mulberty Rock Rd. Dallas. Mining and Processing Facilities
к. A. Moore Dairy, Inc Collins, City of (Collins WPCP)	GAG920049 GA3040012	Union Point Collins	Greene Tattrail	Northeast District - Athens Oconee Coastal District - Brunswick Ogeechee	seneral Permit Covered Facility General LAG AFO (300 to 1000.) Industrial Individual State Issued Permit II Land Application System Municipal	Animal Feeding Operation In Effect Municipal or Water District In Effect	2019-02-11 2017-10-16	2017-01-01	2024-03-31 2022-10-31	0241 4952	1423 0241 4952 4952 1423		33.730182 32.182417	-83.239643 -82.104542	AXXV Macrecons Road Union P. Animal Feeding Operations (NPDSS] General LAS AFO (300 to 5000 AU) Brewton Street, Collins, Georgi Land Application System
Modular Polita II. Ce se announcement and cascinise cereative trademire sec. London, Corp. (Colimin 1997) Selmone, Cay of Colimin 1997) Selmone, Cay of Colimin 1997) Selmone, Cay of Colimin 1997) Nerwords Text, Li C (Astan Colombia Casaro) Nerwords Text, Li Li C (Astan Colombia Casaro) Ret Colomp (Li Li Colombia Colombia Casaro) Ret Colomp (Li Li Colombia Colombia Casaro) Ret Colomp (Li Li Colombia Colombia Casaro) Ret Colomp (Colombia Colombia Co	GAG020049 GA000012 GA020075 GAG00025 GA020089 GA020088	Stillmore Buford	Emanuel Hall	East Central District - Augusta Altamaha Northeast District - Athens Oconee	incivious State Issued Permit II. Land Application System Municipal General Permit Covered Facility. Mining and Processing Facilities Industrial	Privately Owned Seality Amenia Feeding Operation Municipal or Water District Municipal of Water District Municipal Owned Seality Municipal	2017-10-25 2021-07-21	2023-06-01 2017-11-01 2017-12-01 2017-20-01 2021-08-01 2021-08-01 2022-01 2023-11-01 2023-12-01	2024-03-31 2022-10-31 2022-11-30 2026-07-31 2026-07-31 2027-01-31	0423 0241 4952 4952 1423	4952 1423	0.05 0.055 0.0004 0.00 0.00 0.00 0.112 0.0100 0.000 0.	33.730182 32.82487 32.447865 34.134659 34.47323 33.27323 32.25573 30.646338 31.26938 31.568194 33.461943 31.518659 34.567737	-82.223323 -83.922415	200 Markov Veda 45. Dillin. Markov part Veda Processory Artiflore Servick Street Conf. (200 miles 100 mile
n - Armada Tech, LLC (Adanta South RV Resort WPCP) Butts County, et al. Water & Sewer Authority (Bucksnort Ranch Land Application System)	GA020029 GA020028	McDeneugh Jackson	Henry Butts	Mountain District - Atlanta Upper Ocmulgee Northeast District - Athens Ocmulgee	individual State Issued Permit II. Land Application System Municipal Individual State Issued Permit II. Land Application System Municipal	Corporation In Effect County Government In Effect	2021-07-20 2022-01-20	2021-08-01 2022-02-01	2026-07-31 2027-01-31	4952	4952	0.02	33.473123 33.225573	-84.218344 -84.080863	zes not unue wantchanoush . G Land Application System 788 Colwell Ridiackson . GA 303 Land Application System
Lowndes County (South Regional WPCP) Nahunta, City of (Nahunta WPCP)	GA3020294 GA3020062	Lake Park Nahunta	Lowndes Brantley	Wastewater Resulatory Proma: Suwannee Coastal District - Brunswick Satilla	Individual State Issued Permit II. Land Application System Municipal Individual State Issued Permit II. Land Application System Municipal	Municipal or Water District in Effect Municipality in Effect	2021-10-27 2021-09-23	2021-11-01 2021-10-01	2026-10-31 2026-09-30			2.5 0.12	30.648338 31.218788	-83.228508 -81.970157	S208 Grasss Pond Riduske Park. POTW, Land Application System 112 East Paloma CriveNahunta. Land Application System
Ocilla, City of (Ocilla WPCP) Providence Lake Reconsovers Association (Providence Lake Subdivision WPCP) Sylvester, City of (Sylvester WPCP)	GAI320180 GAG278064 GAI320132	Ocilla McDonough	Irwin Henry	Southwest District - Albany Suwannee Mountain District - Atlanta Ocmulgee		Municipality In Effect Privately Owned Facility In Effect	2021-11-17 2020-01-15	2021-12-01 2020-02-01 2021-10-01	2026-11-30 2025-01-31 2026-09-30	4952 8221	4952 4952 8221 4952	0.850	31.568194 33.451943	-83.249187 -84.243336	US Hathway 129 SouthOcilla . G Land Application System Off Mount Carmel RoadMcDon General Subsurface
Trican USA, Inc.		Sylvester Rabun Gap	Worth Rabun	Wastewater Resulatory Proma: Suvannee Mountain District - Carteryville Tennessee		Municipality In Effect Privately Owned Facility In Effect	2021-09-21 2019-05-08		2023-03-31	4952 3441	4952 3441	0.64	31.533659 34.957737	-83.806496 -83.381375	Off Mount Carmel BoudMcDon General Subsurface US Halbason IZ EstatSchottert - C Land Application System 200 Lisbo Lores Bildsbund co. Perforationed
Darling Ingredients Inc. Glensville Hatchery M.J. Metals, Inc.	GA3210491 GA9050243 GA9050309 GA0029454 GA3210509	East Dublin Glernville	Laurens Tattrail	East Central District - Augusta Oconee Coastal District - Brunswick Altamaha	Individual III Permit Non-NPOI Pertonatment Industrial Individual Seat Insue Servini III and Application System Industrial Industrial Industrial Industrial Industrial INPOCS Individual Permit Non-NPOI Pertonatment Industrial	Privately Owned Facility in Effect Privately Owned Facility in Effect	2017-01-18 2018-08-03	2017-02-01 2018-09-01	2022-06-31 2023-08-31	4652 4652 8221 4652 3641 2077 0254 3479 2241 2048 6555	3441 2077 0254 3479,3354	0.125 0.06	32.552900 31.952453	-82.853100 -81.926439	SOB US Highway ID Elast Dubli: Land Application System 1002 N Veterans Blvd., Gennil Pretreatment
M.I. Metals, inc. CEMICK Southeast LLC	GA9050309 GA0039454	Millen Clinchfield	Jenkins Houston	East Central District - Augusta Ogeochee West Central District - Macon Occusigee	Individual IU Permit INon-NPDI Pretreatment Industrial NPDES Individual Permit NPDES Industrial	Corporation in Effect Industrial in Effect	2022-08-22 2018-06-14	2022-09-01 2018-07-01	2027-08-31 2023-06-30 2018-10-31	3479 3241	3479,3354 3241 2048	0.012 1.56	32.802700 32.415272	-81.917900 -83.633803	3015 Industrial Park Robillen . I Pretreatment 2720 Hishway 341 South, Clinch
CEMEX Southeast LLC American Proteins, Inc. [Cuthbert Division] Grecoled Ensystemet Partners LOSKO, LLC (Disie Mobile Home Park WPCP)	G40023043	Cuthbert Gainesville	Randolph Hall	Wastewater Regulatory Progra: Chattahoochee Northeast District - Athens Chattahoochee	Individual State Issued Permit (I. Land Application System Industrial NPDES Individual Permit NPDES Municipal	Industrial In Effect Privately Owned Facility In Effect	2013-10-28 2018-10-18	2013-11-01 2018-11-01	2023-10-31	2048 6515	2048 6515		31.771001 34.261604	-84.734701 -83.856260	Rt. 1, Box 150, Highway 82 East Land Application System 3621 Titchaw Cr. Gainerville. Gr. NPDES
American inconent, inc. (Lutinore University Mobile Home Park WPCP) Henry County Roard of Education (New Hope Elementary School WPCP) BWAY Corporation	GA3330919 GA9050016	Apjanetta Bayle Seysoran Data Data Data Data Collin	Henry Clinch	Boultrain Joseph (1997) Bast Centrol Dariert - August Corone Casatal Divisird - Reinwack Altarnaha Bast Centrol Dariert - August West Certal Dibriert - Macon Willer - Macon Willer - Macon Mourhand Distriert - August Corrulgee Northward Distriert - Altense Casatal Distriert - Altense Casatal Distriert - Altense Casatal Distriert - Reinwack Gastell Distriert - Rei	Indicated III Pereir Non-WOT Perenament Indicated III Pereir Non-WOT Perenament Indicated III Indica	Privately Owend Scalley in Effect Privately Owend Scalley in Effect Privately Owend Scalley in Effect	2016-00-11 2020-00-16 2020-00-16 2020-00-16 2020-00-17	2017-02-01 2018-09-01 2018-09-01 2018-07-01 2018-11-01 2018-11-01 2028-09-01 2020-04-01	2024-08-31 2025-03-31		6515 4952 3411	0.0043 0.017 0.065	22.552900 21.952453 22.852700 22.445272 21.771001 24.261604 23.401252 21.079165 21.570800	-84 370015 -9.7 20546 -9.1 20566 -9.1 20566 -9.2 205666 -9.2 2056666	And Continued and Continued Continue
Roscoe Meeks Farm	GAG920005	West Green Helen	Patram Fuller State Stat				2019-02-11 2018-08-14		2024-03-31	3411 0291 4952 1423	0291 4952 1423	0.5	31.570900 34.695347	-82.732540 -83.713498	
Helen, City of (Helen WKCP) Vulcan Materials CoVMA: Jackson County Quarry	GAG30028	Helen Jefferson	Jackson	Mountain District - Cartensville Chattahoochee Northeast District - Athens Oconee	Individual State Issued Permit II. Land Application System Municipal General Permit Covered Facility. Mining and Processing Facilities Industrial	Municipal or Water District in Effect Corporation in Effect	2018-08-14 2021-07-21	2018-09-01 2021-08-01	2023-08-31 2026-07-31	1423	1423	0.001	34.695347 34.165100	-83.713498 -83.634800	138 Colleveirs Strawn, Notes: G. Land Application System 1626 Possum Creek Robetteroux Mining and Processing Facilities

South Atlantic Utilities, Inc. (Waterford Landing WPCP)	GA3310768	Richmond Hill	Bryan	Coastal District - Brunswick Ogeochee	Individual State Issued Permit () Land Application System Municipal	Private Institutional Developme in Effect	2017-04-04	2017-05-01	2022-04-30	4952	4952	0.104	31.834707	-81.320339	720 Waterford Landing Rd, Rich Land Application System
Newton County Water & Sewerage Authority (A. Scott Emmons WRF at Little River) Grassy Flats Dainy, LLC	GA0050304 GAG020019	Covington Payo	Newton	Wastewater Regulatory Progras Oconee	NPDES Individual Permit NPDES Municipal General Permit Covered Facility General LAG AFO (300 to 1000) Industrial	Municipal or Water District In Effect	2021-08-25 2019-02-11	2021-09-01 2029-06-01	2026-08-31 2026-03-31	4952	4952	2.5	33.586729 31.033810	-83.691803 -83.653220	11325 Brown Bridge RoadCovir NYOES 3125 Pleaseart Hill Church Rd.F General IAS AFO (300 to 1000 AU)
Grassy Flats Dainy, LLC Georgia Department of Corrections (Lee State Prison WPCP)	GAG920019 GAI020294	Pauo Leesburg	Brooks Lee	Southwest District - Albany Suwannee Southwest District - Albany Flint	General Permit Covered Facility General LAS AFO (300 to 1000) Industrial Individual State Issued Permit () Land Application System Municipal	Animal Feeding Operation in Effect State Government in Effect	2019-02-11 2018-07-12	2019-06-01 2018-08-01	2024-03-31 2023-07-31	9241 9223	9223	0.134	31.033810 31.761537	-83.653220 -84.193588	153 Pinewood Rd, Leesburg, Ge
Southern Ionics Minerals, LLC (Mission Mine South-Indian Boundary Mine)	G40050275	Nahunta	Charlton	Coastal District - Brunswick Satilla	NPDES Individual Permit NPDES Industrial	Privately Owned Facility In Effect	2018-05-30	2018-07-01	2023-06-30 2024-03-31	1099	9399 0252	1.0	31.016114 31.627030	-81.970269 -82.577220	1682 South Tvier Field RdNahur NPDES Albany Rd Alma, Ga. 21510 Animal Feeding Operations (NPDES) General LAS AFO io 1000 AUI
Tanner Farms Department of Corrections (Telfair State Prison WPCP)	GAGS40005 GA030842	Alma Helena	Racon Telfair	Coastal District - Brunswick Satilla Southwest District - Albany Ocmulære	General Permit Covered Facility General LAS AFO (> 3000 AU) Industrial Individual State Issued Permit II Land Application System Municipal	Animal Feeding Operation in Effect State Government in Effect	2019-02-11 2021-06-23	2019-04-01 2021-07-01	2024-03-31 2026-06-30	0252	0252	0.045	31.627030 32.087744	-82.577220 -82.906296	Albany Rd. Alma, Ga. 31510 Animal Feeding Coenations (NPDES) General LAS AFO I:- 1000 AU1 210 Long Bridge RdHelena - GA. Land Application System
Marcus Jewish Community Center (Camp Barney Medictz WPCP)	GAI040027	Cleveland	White	Mountain District - Cartenville Chattahoochee	Individual State Issued Permit II Land Application System Municipal	Corporation In Effect	2019-10-21	2029-11-01	2024-10-31		4952	0.027	34.619403	-83.822595	4165 Hahway 129 NCleveland . Land Application System
Dougherty County Public Works Duramatic Products	GAG820015 GAP050051	Albany Glennville	Dougherty Tattrail	Southwest District - Albany Flint Coastal District - Brunswick Albamaha	General Permit Covered Facility General Pesticides Municipal Individual IIU Permit (Non-NPDI Pretreatment Industrial	County Government in Effect Industrial in Effect	2021-07-20 2018-01-29	2021-08-01 2018-02-01	2026-07-31	9199 3479	9199 3479	0.00	31.577993 31.967734	-84.152426 -81.950351	222 Pine AseAlbany . GA 31701 General Perticides 799 W Barnard St. Glennylle, G. Pretreatment
Coastal Water & Sewerage Company (Westwood Height & Mill Creek WPCP)	GAI020234	Rincon	Effingham	Coastal District - Brunswick Savannah	Individual State Issued Permit II Land Application System Municipal	Municipal or Water District In Effect	2020-03-06	2020-04-01	2025-03-31			0.24	32.268230	-81.194477	Chimney RoadRincon . GA 2112 Land Application System
River Sand, Inc. (Lake Oconee Project)	G4G100036	Madison	Greene	Northeast District - Athens Oconee	General Permit Covered Facility General Sand and Gravel Industrial Individual IU Permit (Non-NPOI Pretreatment Industrial	Corporation in Effect Privately Owned Facility in Effect	2020-07-14	2020-09-01	2025-08-31	1642	1442	0.298	33.658430	-83.284779	2631 C M Cocelan RdMadison - General Sand and Gravel 415 Airport RdSastman - GA-31/ Pretreatment
Dynamic Paint Solutions, Inc. Formith County Board of Commissioners (Baldridge Creek WTP)	GA9050308 GAGG60098	Eastman Cumming	Dodge Forsyth	Wastewater Regulatory Progras Octrulgee Mountain District - Cartenyille Chattahoochee	Individual IU Permit (Non-NPD) Pretreatment Industrial General Permit Covered Facility General Water Treatment Plant Municipal	Privately Owned Facility in Effect County Government in Effect	2022-01-11 2020-12-31	2022-02-01 2021-01-01	2027-01-31 2025-12-31	3471 4941	3471 4941	0.03 1500000	32.218072 34.241682	-83.125031 -84.105614	415 Airport RdEastman - GA 331 Pretreatment 2255 Antioch RoadCummine - G General Water Treatment Plant
Glenwood, City of (Glenwood WPCP)	GA3020301	Glenwood	Wheeler	East Central District - Augusta Oconee	Individual State Issued Permit II Land Application System Municipal	Municipality In Effect	2021-07-20	2021-08-01	2026-07-31	4952	4952	0.10	32.171449	-82.667348	750 S 2nd StGlenwood . GA 304 POTW,Land Application System
Hartford Water Authority (Hartford Water Authority WTP Eatonton Dairy Farm	GAG640089 GAG620077	Hartford Extention	Pulaski Putnam	West Central District - Macon Ocmulgee Northeast District - Athens Oconee	General Permit Covered Facility General Wister Treatment Plant Municipal General Permit Covered Facility General LAS AFO (200 to 1000) industrial	Municipality in Effect Animal Feeding Operation in Effect	2020-12-31 2019-02-11	2021-01-01 2029-06-01	2025-01-31	4941 0241	4941 0241	45000	32.272587 33.346781	-83.465006 -83.357803	Old Lipper River Road-lantford , GARLOSSWater Treatment Plant 214 Greensboro Rd. Extorton , i Animal Feeding Operations (NPDES) General LAS AFD (100 to 1000 AU)
Milan, City of (Milan WPCP)	GAJ020086	Milan	Dodge	Southwest District - Albany Ocmulgee	Individual State Issued Permit II Land Application System Municipal	Municipal or Water District In Effect	2022-08-22	2022-09-01	2027-08-31				32.036648	-83.059281	1896 Leonard Jones Rd. Milan. Land Application System
Martin Marietta Materials Inc. Homer Quarry Imerys Refractory Minerals USA, Inc. (Adersonville Properties)	GAG300093 GAG300056	Homer Andersonville	Banks	Northeast District - Athens Savannah West Central District - Macon Flint	General Permit Covered Facility Mining and Processing Facilities Industrial General Permit Covered Facility Mining and Processing Facilities Industrial	Corporation in Effect Corporation in Effect	2021-08-01 2021-07-21	2021-08-01 2021-08-01	2026-07-31	1423	1423 1459	0.024	34.331966	-83.510687 -84.136435	Hav S1 & Hill Striomer - GA 305 Mining and Processing Facilities 1949 Hahway 40 SouthAndens: Mining and Processing Facilities
Stocks Farms, Inc.	GAG920014	Andersonvine Lexington	Oglethorpe	Northeast District - Athens Savannah	General Permit Covered Facility General LAS AFO (300 to 1000) Industrial	Animal Feeding Operation In Effect	2019-02-11	2029-06-01	2024-03-31	0291	0291	0.024	33.825410	-94.146460 -93.145980	SHIP Harman An South Anders Comming and Processing Hacintees 64 Stocks Farm Rd Lesinaton, G. General LAS AFO (300 to 1000 AU)
Cabaniss Dainy LLC	GAG940028	Maseys	Oglethorpe	Northeast District - Athens Oconee	General Permit Covered Facility General LAS AFO (> 2000 AU) Industrial	Animal Feeding Operation In Effect	2019-02-11	2029-06-01	2024-03-31	0241	0241		33.766404	-83.177608	448 Surset Drive (Hwv 77), Max Animal Feeding Operations (NPDIS), General LAS AFO Is 1000 AUI
Martin Marietta Materials, Inc. (Appling Quarry) Aggregates USA, LLC (Sparta Quarry)	GAG300060 GAG300097	Grovetown Sparta	Columbia Hancock	East Central District - Augusta Savannah Northeast District - Athens Ogeochee	General Permit Covered Facility Mining and Processing Facilities Industrial General Permit Covered Facility Mining and Processing Facilities Industrial	Privately Owned Facility In Effect Corporation In Effect	2021-07-21 2021-08-01	2021-08-01 2021-08-01	2026-07-31 2026-07-31	1423	1423 1423	66.63	33.530137 23.288199	-82.243256 -82.934859	SECT Columbia Rd, Grovetown, Mining and Processing Facilities 14674 GA Helhusv 165carts . G. Mining and Processing Facilities
Florida Rock Industries, Inc Griffin Quarry	GAG300029	Williamson	Spaiding Harabon	Mountain District - Atlanta Flint	General Permit Covered Facility Mining and Processing Facilities Industrial	Corporation In Effect	2021-07-21	2021-08-01	2026-07-31	1423	1423	0.001	33.216500	-84.368000	978 Rover-Zetella RdWillamso: Mining and Processing Facilities
Diamond Crystal Bremen, LLC BBS Air, Inc.	GAP050234	Gremen	Harakon	Mountain District - Cartersville Tallapoosa	Individual IU Permit (Non-NPDI Pretreatment Industrial	Privately Owned Facility In Effect Corporation In Effect	2020-07-17	2020-08-01	2025-07-31	2879	2033 2879	0.105	33.724647	-85.122102	1000 Pacific Awalinemen , GA 31 Pretriatment 2001 Broad Situmpkin , GA 318 General Preticides
BBS Air, Inc. Henry County Water Authority (Indian Creek WRF)	GAG820012 GA0050241	Lumpkin McDonough	Lumpkin Henry	Mountain District - Cartersville Multiple Basins Wastewater Resulatory Progra Octubere	General Permit Covered Facility General Pesticides Municipal NPDES Individual Permit NPDES Municipal	Corporation in Effect Municipality in Effect	2021-07-20 2022-04-22	2021-08-01 2022-05-01	2026-07-21	2879 2035	2879 2035 2038 2754 2842 599	3.0	32.051312	-84.799099 -84.141011	2081 Broad Stumblin - GA 318 General Petricides 1605 Websey 20 WM-Denned MIDES
Langboard MDF	GAP050245	Willacoochee	Adkinson	Coastal District - Brunswick Satilla	Individual IU Permit (Non-NPDI Pretreatment Industrial	Privately Owned Facility In Effect	2017-10-10	2017-11-01	2022-10-31		2493	0.1	31.314948	-83.037957	SAB Langboard RdWillacooches Pretreatment
Eskimo Cold Storage Sinclair Water Authority (Sinclair Water Authority WTP)	G40038873	Gainesville	Hall	Northeast District - Athens Oconee Wastewater Resulatory Progra Oconee	NPDES Individual Permit NPDES Industrial General Permit Covered Facility General Water Treatment Plant Municipal	Privately Owned Facility in Effect Municipal or Water District in Effect	2022-03-21 2020-12-31	2022-04-01	2027-03-31 2025-12-31	4222 4941	4222	0.056	34.237300 23.205515	-83.756470 -83.293261	3001 Athers HavGainerville , G NPDES 126 Cay OrMillederville , GA 3U General Water Treatment Plant
Interfor U.S. Inc. (Peny Division)	GAGG40122 GAP050307	Milledgeville Perry	Baldwin Houston	Wastewater Resulatory Prograi Octobee Wastewater Resulatory Prograi Octobee	Individual IU Permit (Non-NPDI Pretreatment I Industrial I Industrial	Municipal or Water District In Effect Industrial In Effect	2020-05-04	2020-06-01	2022-09-30	2621	4941 2421	1.00	22.450691	-83.732670	126 Cay Determination - CA 42 General Water Instantion Mark 903 Jernigan S. Perry, General Water Instantion
Vulcan Construction Materials, LLC VIIIa Rica Quarry	GAG300046	VIIIa Rica	Carroll	Mountain District - Atlanta Chattahoochee	General Permit Covered Facility Mining and Processing Facilities Industrial	Corporation In Effect	2021-07-21	2021-08-01	2026-07-31	1423	1423	2.1	33.666100	-84.925100	25 Old Rock Quarry RdVilla Rica Mining and Processing Facilities
Wright Army Airfield United States Army (Fort Stewart)	GA1220824 GA1220222	Fort Stewart Fort Stewart	Liberty Boan	Coastal District - Brunswick Ogeochee Coastal District - Brunswick Opeochee	Individual State Issued Permit II. Land Application System Industrial Individual State Issued Permit II. Land Application System Industrial	Federal Facility IU.S. Governme in Effect Federal Facility IU.S. Governme in Effect	2020-07-22	2020-08-01	2025-07-31			0.010	31.878750 32.001852	-81.561283 -81.627781	Whith Army Airfieldfort Stewn Land Application System 15 Army Sint Stewn The Nitro Land Application System
Vulcan Construction Materials, LLC (Heard Co. Quarry)	GAG300027	Franklin	Myan Heard	Mountain District - Atlanta Chattahoochee	General Permit Covered Facility Mining and Processing Facilities Industrial	Industrial Rock Quarry In Effect	2021-07-21	2021-08-01	2026-07-31	1423	1423	0.001	22.001852	-85.174722	US ATTO FOR SERVERT INC. SHOT LAND ApplICATION SYSTEM SEGS GA Histoway 34. Franklin. (Mining and Processing Facilities
US Army Corps of Engineers (Lake Seminole)	GAG820066	Chattahoochee	Seminole	Southwest District - Albany Flint	General Permit Covered Facility General Pesticides Municipal	Federal Facility IU.S. Governme in Effect	2021-07-20	2021-08-01	2026-07-31	9512	9512		30.720009	-94.963228	2392 Booster Club RDChattahoo Oleme; 91792824d es
At Ease Campground & Marina, LLC (At Ease Campground and Marina WPCP) Forseth County Department of Water and Sewer Llames Creek WRF)	GA3230894 GA0050228	Bainbridge Suwanee	Decatur Forsyth	Southwest District - Albany First Wastewater Resulatory Progra Chattahoochee	Individual State Issued Permit II. Land Application System Municipal NPDES Individual Permit NPDES Municipal	Privately Owned Facility In Effect County Government In Effect	2022-08-22 2020-10-26	2022-09-01 2020-11-01	2023-06-30 2025-10-31	6053	4952	2.55	30.767019 34.128152	-84.736295 -84.123769	139 Winsste Rd. Bainbrides. Ge Land Application System 1224 Swallowfail OrSavanne - I POTW NPOES
Wayne Farms LLC (Pendengrass Fresh Plant)	GA010546	Pendengrass	Jackson	Wastewater Regulatory Progras Oconee	Individual State Issued Permit II. Land Application System Industrial	Industrial In Effect	2019-12-13	2029-01-01	2023-12-31	2015	2015	0.547	34.178883	-83.672641	977 Wavne Poultry Rd. Penders Land Application System
Water Utility Management (Rabun Estate WPCP)	GAG278089	Guyton	Effingham	Coastal District - Brunswick Ogeechee	General Permit Covered Facility General Subsurface Municipal	Privately Owned Facility In Effect	2020-01-15	2020-02-01	2025-01-31	4952	4952	.0033	32.204167	-81.266667	Scuffetown RdGuston . GA 313 General Subsurface
Barrow County Board of Commissioners (Tanners Bridge WPCP) Atlanta, City of (Chattahoochee WTP)	GA3020271 GAGG40079	Bethlehem Atlanta	Rarrow	Wastewater Resulatory Proets Oconee Wastewater Resulatory Proets Chattahoochee	Individual State Issued Permit II. Land Application System Municipal General Permit Covered Facility. General Water Treatment Plant. Municipal	County Government In Effect Municipality In Effect	2017-06-26 2020-12-31	2017-07-01 2021-01-01	2022-06-30 2025-12-31	4952	4952 4941	0.5	33.913064 33.821768	-83.742406 -84.453316	1113 Brisco Mill RdBethlehem . Land Application System 2532 Bolton Rd NWArlanta . GJ General Water Treatment Plant
Coastal Processing, LLC	GAPOSOSOS	Louisville	Jeffenson	Wastewater Regulatory Progras Ogrechee	Individual IU Permit (Non-NPDI Pretreatment Industrial	Corporation In Effect	2021-11-18	2021-12-01	2026-11-30	2015	2015	0.850	33.006820	-82.456850	1670 Forstmann RdLouisville . 4 Pretreatment
Providence Dairy, Inc.	G4G930066	Climax	Decatur	Southwest District - Albany Ochlockonee	General Permit Covered Facility Animal Feeding Operations (NF Industrial	Privately Owned Facility In Effect	2017-12-01	2022-01-01	2022-11-30	0241	0241		30.834520	-84.485770	195 Cedar Grove Road Climax + Animal Feeding Operations (NPOES)
Argos Ready Mix, LLC (Athens Concrete Plant) Hall County Department of Public Works (Spout Springs WRF)	GAG300057 GA0050214	Athens Flowery Branch	Clarke	Northeast District - Athens Oconee Wastewater Resulatory Program Oconee	General Permit Covered Facility Mining and Processing Facilities Industrial NPDES Individual Permit NPDES Municipal	Corporation In Effect County Government In Effect	2021-07-21 2020-06-16	2021-08-01 2020-07-01	2026-07-31 2023-09-30	3273 4957	3273 4952	0.75	33.970153 34.136652	-83.387455 -83.883394	198 Tracy SAthers - GA 20021 Mining and Processing Facilities 6818 Spout Springs Rd. Flowery POTW NPOES
Cactus Family Farms CFF-1	GAG940030	Register	Candler	Coastal District - Brunswick Ogeechee	General Permit Covered Facility General LAG AFO (> 9000 AU) Industrial	Animal Feeding Operation In Effect	2019-02-11	2029-06-01	2024-09-31	0291	0291	4.74	32.412440	-81.931460	2912 Cal Maine RoadRegister, 6 Animal Feeding Operations (NPDIS), General LAS AFO (> 1000 AU)
Gray, City of (Gray WTP)	GAGG40133	Gray	Jones	West Central District - Macon Oconee Southwest District - Albany Flint	General Permit Covered Facility General Water Treatment Plant Municipal General Permit Covered Facility Animal Feeding Operations (NF Industrial	Municipality In Effect	2020-12-31	2021-01-01 2021-07-01	2025-12-31 2022-11-30	4941	4941		33.011132	-83.535479 -94.114662	155 Hishview StreetGrav . GA 3: General Water Treatment Plant
Pecan Grove Dairy, LLC Arcilla Mining & Land Company, LLC (C.M. Sheppard 1 Mine)	GAG930062 GA0050268	Baconton Toomsboro	Mitchell Wilkinson	Southwest District - Albany Flint East Central District - Augusta Oconee	General Permit Covered Facility Animal Feedine Coerations (NF Industrial NPDES Industrial Industrial	Corporation in Effect industrial in Effect	2017-12-01 2018-05-30	2021-07-01 2018-07-01	2022-11-30 2023-06-30	1455	0241 1455-1459	0.439	31.363140 32.869722	-84.114662 -83.126944	2923 Jackson Dairy RoadBacon Animal Feeding Operations (NPDIS), General LAS AFO (> 1000 AU), General LAS AFO (200 to 1000 AU), NPDIS GA HMY 112 North - 0.76 miles NPDIS
Rogers Floor	G4G920090	Camilla	Mitchell	Southwest District - Albany Flint	General Permit Covered Facility General LAS AFO (300 to 1000) Industrial	Animal Feeding Operation in Effect	2019-02-11	2019-04-01	2024-03-31	0291	0291		31.225266	-84.340574	6475 Horseshoe Road Camilla. General LAS AFO (300 to 1000 AU)
Blue Sky Biomass Georgia LLC Griffin, City of (Still Branch WTP)	GA9050126 GAGG40015	Adel Concord	Cook	Wastewater Resulatory Progras Suwarnee Wastewater Regulatory Progras First	Individual III Permit (Non-NPDI Pretreatment Industrial General Permit Covered Facility General Water Treatment Plant Municipal	Industrial In Effect Municipality In Effect	2017-12-11 2020-12-31	2018-01-01 2021-01-01	2022-12-31 2025-12-31	4952	4952 4941	0.06	31.123791 23.053448	-83.432067 -84.513373	801 Cook St. Adel, Georgia, 216 Pretreatment 2045 Flat Shoaks RdConcord, G. General Water Treatment Plant
Pledmont Water Company, Inc. (Silve Ridge Golf & River Club WRF)	GA030657	Morral Bluff	Famin	Mountain District - Cartenville Tennessee	Individual State Issued Permit IL Land Application System Municipal	Corporation In Effect	2020-12-21	2021-01-01	2025-03-31	4941	4941	0.17	24.921387	-94.514374 -94.314957	2015 Falt Snoat Mountain, G. General Water Treatment Plant 1096 Douth't Road-Vineral Bluf Land Application System
Miller Transporter, Inc.	GAP050134	Garden City	Chatham	Coastal District - Brunswick Savannah	Individual IU Permit INon-NPDI Pretreatment Industrial	Corporation In Effect	2021-01-20	2021-02-01	2026-01-31	7699	7699	0.01	32.133002	-81.174552	6053 Commerce ChGarden City Pretreatment
Southern lonics Minerals, LLC (Wineral Sand Plant) Nassau Woods Mobile Home Park, LLC (Nassau Woods Mobile Home Park WPCP)	GA0050247 GAG550201	Patterson Garden City	Pierce	Coastal District - Brunswick Satilla Coastal District - Brunswick Ossechee	NPDES Individual Permit NPDES Industrial General Permit Coursed Section General RD Musicinal	Privately Owned Facility in Effect Privately Owned Facility in Effect	2021-06-17 2020-03-06	2021-07-01 2020-06-01	2026-06-30	1099	1099 4957	0.720	31.415547	-82.102225 -81.185365	2649 Zero Bay RoadPatterson ; GMPERES 7 1677 Dean Engert Broad B. S.Co. General RID
Brooksco Dainy, LLC	GAG930061	Quitman	Brooks	Southwest District - Albany Suwannee	General Permit Covered Facility Animal Feeding Operations (NF Industrial	Privately Owned Facility In Effect	2017-12-01	2020-12-01	2022-11-20	4932	0241	0.070	20.809811	-83.500219	P.O. Sox SDBOutman, GA 3364 Animal Feeding Operations (NPDIS).General LAS APO I- 1000 AUI.General LAS APO (300 to 1000 AUI.NPDIS
Georgia Stone Products, LLC (Broad River Quarry)	GAG300068	Elberton	Elbert	Northeast District - Athens Savannah	General Permit Covered Facility Mining and Processing Facilities Industrial	Privately Owned Facility In Effect	2021-07-21	2021-08-01	2026-07-31	1423	1423	0.5	34.054720	-82.968060	2193 Athens HavGiberton . GA: Mining and Processing Facilities
Estate Management Services, Inc. Mission Enods	GAG820009 GA9950209	Brunswick Pendergrass	State-wide	Coastal District - Snunswick Multiple Basins Northwest District - Athers Occopes	General Permit Covered Facility General Pesticides Municipal Industrial III Permit Nov. NOTE Enterantment Industrial	Corporation in Effect Corporation in Effect	2021-07-20	2021-08-01	2026-07-31	7342	7342		31.251553 34.149200	-81.460525 -83.661400	205 Indiao Drivellaunswick. GA. General Pesticides 225 India B Brooks Bibliograms Bustonstrand
Claston Poultry Riverside Farm	GAISTONIS	Clayton	Evens	Coastal District - Brumswick Ownerchee	Individual State Issued Permit IT Land Application System Industrial	Industrial In Effect	2019-05-01	2019-06-01	2024-05-31	2015	2015	2.0	32,220542	-81.951897	GA-169 N. Claston, Georgia, 30: Land Application System
Mallard Septic Tank, Inc.	GAG620013 GA0050322	Jesup	Wayne	Coastal District - Brunswick Atamaha Wastewater Resulatory Progra Occoree	General Permit Covered Facility, Domestic Septage Municipal N2005 Industrial	Privately Owned Facility in Effect Privately Owned Facility in Effect	2019-06-03 2022-04-01	2019-07-01 2022-04-01	2024-06-30	1629	1629		31.661389	-81.906389 -82.959332	1024 Odum Havierup, GA 315 Domestic Septage 956 Veal Road Despates, Geor NPDES
Thiele Kaolin Company - ICl Twiggs County Mines Peacot Farms Inc. South	GA0050322 GAG020087	Deepstep Camilla	Twiggs Mitchell	Wastewater Regulatory Progras Oconee Southwest District - Albany Flint	NPDES Individual Permit NPDES Industrial General Permit Covered Facility General LAS AFO (300 to 1000) Industrial	Privately Owned Facility In Effect Animal Feeding Operation In Effect	2022-04-01	2022-04-01	2023-09-30	1455 0291	1455 0291		33.032438 31.226540	-82.959332 -84.349440	956 Veal Road, Depoting, Geor NYDES 6475 Horseshoe Road Camilla - Animal Feeding Operations (NYDES), General LAS AFO (300 to 1000 AU)
TUSA, LLC (Towler Wilage WPCP)	GA3230809	Dacula	Gwinnett	Mountain District - Atlanta Oconee	Individual State Issued Permit II Land Application System Municipal	Privately Owned Facility In Effect	2020-05-18	2020-06-01	2025-05-31			0.005	33.986811	-83.992267	2603 Freemans MIII RoadDacul: Land Application System
Thiele Kaolin Company - ICI Hancock County Mines Mutush I I C North General WISC	GA0050320 GA1730957	Deepstep Dahlonera	Hancock Lumpkin	Wastewater Resulatory Program Occoree Mountain District - Contermille - Chattahoov hee	NPDES Individual Permit NPDES Industrial Individual State Issued Sermit II I and Application Section Mississed	Privately Owned Facility in Effect Mixed Ownership is a Public II in Effect	2022-04-01	2022-04-01	2022-09-30	1455	1455	1.75	33.177580	-83.122257 -83.939777	955 Vesi Road, Desortes, Geor NPDES 1200 Red Calc Distr Britishinger i and Application Section
Calhour, City of (Brittany WTP)	GAG640139	Calhoun	Gordon	Wastewater Resulatory Progra Coosa	General Permit Covered Facility General Water Treatment Plant Municipal	Municipal or Water District In Effect	2020-12-31	2021-01-01	2025-12-31	4941	4941	0.057	34.482245	-84.848079	200 Hele Clask-Hatt Modulinomi Cand Application System 200 Britishey Dr. S. Calhoux, Ger General Water Treatment Plant
Kreider Dairy	GAG920081	Metter	Candler	Coastal District - Brunswick Ogeechee	General Permit Covered Facility General LAS AFO (300 to 1000) Industrial	Animal Feeding Operation In Effect	2019-02-11	2029-06-01	2024-03-31	0241	0241		32.437000	-92.000550	1211 Dairy Form RoadMetter, Georges@6486ing Operations (NFOIS), General LAS AFO (300 to 1000 AU)
L.G. Herndon Jr. Farms, Inc. Shaw Industries Group, Inc. (Plant Nos. 70 & 85)	GA0050231 GAP050140	Lyons Bainbridge	Toombs Decatur	Coastal District - Brunswick Altamaha Wastewater Regulatory Progra First	NPDES Individual Permit NPDES Industrial Individual IU Permit (Non-NPDI Pretreatment Industrial	Corporation in Effect Corporation in Effect	2021-02-19 2020-07-06	2021-03-01 2020-08-01	2026-02-28 2025-07-31	0161 2924	0161 2824	0.05	32.288112 30.979500	-82.303192 -84.622500	SSSR US 1 Sayons, GA 30436 NPDES 200 Industrial BludSlainbridge, i Pretreatment
Christ Sanctified Holy Church (Christ Sanctified Holy Church WPCP)	GA030962	Fort Valley	Houston	West Central District - Macon Ocmulgee	Individual State Issued Permit II. Land Application System Municipal	Privately Owned Facility in Effect	2022-08-22	2022-09-01	2027-08-31			.018	32.533149	-83.715835	2500 US Highway 41 NFort Vally POTW Land Application System
Chatham County Mosquito Control (Aviation Side) Ancilla Minine & Land Company, LLC (Crutchfield Mine)	GAG820006 GA0050267	Savannah Inwinton	Chatham Wilkinson	Coastal District - Brumwick Savannah East Central District - Augusta Oconee	General Permit Covered Facility General Pesticides Municipal NPDCS Individual Permit NPDCS Industrial	County Government in Effect Privately Owned Facility in Effect	2021-07-20 2018-05-30	2021-08-01 2018-07-01	2026-07-31 2023-06-30	0851	0851 3455	0.192	32.117800 32.913056	-81.191200 -83.161111	GS BILLY B HAIR DRSAWANNAH. General Pesticides Williew Road - 0.33 miles north of Macillemention of Smith-Starley road and Williew Road
Arcita Mining & Land Company, LLC (L/UCHNeild Mine) Symmer, Inc.	GA0000007	Brunswick	Glenn	Coastal District - Augusta Oconee Coastal District - Brunswick Satilla	Individual State Issued Permit 1 Land Application System Industrial	Industrial In Effect	2018-05-30	2018-07-01	2023-06-30	2869	2869	0.192	31.107500	-81.552000	Winey Road - U. at meet north commences on or smort-scarney road and winey Road 209 SCM Rd. Brunnwick. Georgi. Land Application System
Aqua Services, Inc.	G4G820072	Guntersville	State-wide	Wastewater Regulatory Program Multiple Basins	General Permit Covered Facility General Pesticides Municipal	Mixed Ownership le.s. Public/F in Effect	2021-07-20	2021-08-01	2026-07-31	0792	0782,9511		34.436554	-86.264520	23360 US Hishway 433Guntens General Pesticides
Flint River Preserve Homeowners Association, Inc. (Flint River Preserve WPCP)	GAG278061	Warwick	Worth	Southwest District - Albany Flint Coastal District - Brunswick Satilla	General Permit Covered Facility General Subsurface Municipal	Corporation in Effect Privately Owned Facility in Effect	2020-01-15 2019-06-03	2020-02-01 2029-07-01	2025-01-31 2024-06-30	4952 0131	4952 0131	0.0135	31.854722 31.773352	-83.946944 -82.496992	825 Power Dam RoadNarwick, General Subsurface Jimmy Shlore RoadNaxiev, GA : Domestic Septage
South Georgia Septic Tank Vulcan Construction Materials, LLC Blainwille Quanty	GAG620006 GAG300072	Basiey Blairselle	Appling Union	Mountain District - Carterquille Termessee	General Permit Covered Facility Domestic Septage Municipal General Permit Covered Facility Mining and Processing Facilities Industrial	Privately Owned Facility In Effect Corporation In Effect	2029-06-01	2021-01-01	2026-07-31	1422	1423	0.00	34.865900	-82.406092 -83.950620	1208 Rock Roadillatruille - GA - Mining and Processing Facilities
Arcilla Mining & Land Company, LLC (Harbison Walker Mine)	G40050266	Gordon	Wikinson	East Central District - Augusta Oconee	NPDES Individual Permit NPDES Industrial	Industrial In Effect	2018-05-30	2018-07-01	2023-06-30	1455	1455,1459	0.192	32.901460	-83.337213	Fall Line Freeway - 0.27 miles w NPDES
Carrollon, City of (Carrollton WPCP) Excalibur Realty	GA3220126 GA3229349	Carrolton Valdosta	Carroll	Wastewater Resulatory Proess Tallapoosa Southwest District - Albany Susannee	Individual State Issued Permit II. Land Application System Municipal NPDES Individual Permit NPDES Industrial	Municipality In Effect Industrial In Effect	2014-10-31 2018-08-14	2014-11-01 2018-09-01	2019-10-31 2023-08-31	4952	4952 2819	7.0 0.013	33.578468 30.809689	-85.109717 -83.287478	SDI Stadium DrCarrollton , GA i Land Application System 1219 Old Chartville Rd. Valdout NPDES
Manchester, City of (Rush Creek Reservoir WTP)	GAGG10344	Woodland	Lowndes Meriwether	Wastewater Regulatory Program First	General Permit Covered Facility General Water Treatment Plant Municipal	Municipal or Water District in Effect	2020-12-31	2021-01-01	2025-08-21	4941	4941	0.014	22.795383	-84.631409	3017 Rush Creek HavWloodlans General Water Treatment Plant
Rose Acre Farms	GAG940044	Canon	Hart	Wastewater Regulatory Prpera: Savannah	General Permit Covered Facility General LAG AFO (> 2000 AU) Industrial	Privately Owned Facility In Effect	2021-01-29	2021-02-01	2024-03-31				34.305300	-83.039600	4661 Airline-Goldmine RdCanox Animal Feeding Operations (NPDIS), General LAS AFD (> 1000 AU), General LAS AFD (200 to 1000 AU), NPDIS
Usalda, City of (Usalda WPCP) Statham, City of (Barber Creek WTP)	GA020040 GAGG40115	Uvalda Statham	Montgomery Rarrow	East Central District - Augusta Altamaha Wastewater Resulatory Progra Occoree	Individual State Issued Permit II Land Application System Municipal General Permit Covered Facility General Water Treatment Plant Municipal	Municipal or Water District in Effect Municipality in Effect	2017-11-07 2020-12-31	2017-12-01 2021-01-01	2022-11-30 2025-12-31	4952	4952	0.15	32.026266 33.958295	-82.511238 -83.618748	610 S Int St. Uwalds. Georgia. 31 Land Application System SS1 McCarry Road/Satham . GA General Water Treatment Plant
Vulcan Construction Materials, LLC Cherokee Quarry	GAG300000	Rall Ground	Cherokee	Mountain District - Cartenville Coosa	General Permit Covered Facility Mining and Processing Facilities Industrial	Corporation In Effect	2021-07-29	2021-08-01	2026-07-31	1423	1423	15	34.287775	-84.251089	4420 Hightower RdBall Ground Mining and Processing Facilities
A&i Dairy	GAG920045	Tigrall	Wikes	Northeast District - Athens Savannah	General Permit Covered Facility General LAS AFO (300 to 1000) Industrial	Animal Feeding Operation in Effect	2019-02-11	2029-04-01	2024-03-31	0241	0241		33.871200	-82.702180	1970 Bradford Road Tienall. Ge. Animal Feeding Operations. (NPDIS), General LAS APO (300 to 1000 AU)
Westbrook Dairy Sahur County Water & Season Authority 8 21th Tennessee WTD	GAGGGGGGG	Dixie Rabun GAP	Brooks Rehve	Southwest District - Albany Suwannee Wastewater Remistron Program Tennessee	General Permit Covered Facility Animal Feedine Operations (NF Industrial General Permit Covered Facility General Winter Treatment Start Municipal	Corporation in Effect Municipality in Effect	2017-12-01	2021-07-01	2022-11-30	4953	0241 4953	0.113	30.856480	-83.705680 -83.275714	871 Son Wrieth RoadDisie - GA - Animal Feeding Operations (NPDES), General LAS AFO (> 1000 AU), General LAS AFO (100 to 1000 AU), NPDES AFO (1
Commerce, City of (Commerce WTP)	GAGG40118	Commerce	Jackson	Wastewater Regulatory Progras Savannah	General Permit Covered Facility General Water Treatment Plant Municipal	Municipal or Water District In Effect	2020-12-31	2021-01-01	2025-12-31	4941	4941		34.262147	-83.489257	265 Water Plant RoadCommerc General Water Treatment Plant
Richmond County Mosquito Control	GAG820004	Augusta	Richmond	East Central District - Augusta Savannah	General Permit Covered Facility General Pesticides Municipal	County Government in Effect	2021-07-20	2021-08-01	2026-07-21	7342	7342	0.027	33.252183	-81.955441 -84.544769	5098 Mike Padgett Hwykurusta General Pesticides
Coweta County Water & Sewer Authority (The Oakes at Turin WPCP) Liverly, Town of Evenly WPCP)	GAG278079 GA3020277	Turin Lyerly	Cowets	Mountain District - Atlanta Flint Mountain District - Cartersville Coosa	General Permit Covered Facility General Subsurface Municipal Individual State Issued Permit II Land Application System Municipal	Municipal or Water District in Effect Municipal or Water District in Effect	2020-01-15 2019-06-17	2020-02-01 2019-07-01	2025-01-31	4952 4952	4952 4952	0.027	33.314692 34.393613	-84.644769 -85.414259	Water Cak Drivelluin , GA 2027 POTW 200 Rall Field Roadkerly , GA 3 Land Application System
Henry County Board of Education (Unity Grove Elementary School)	GA1230835	Locust Grove	Henry	Mountain Diotrict - Atlanta Ormulase	Individual State Issued Permit II. Land Application System Municipal	Municipal or Water District In Effect	2017-02-08	2017-03-01	2022-02-28	8211	8211	0.0132	33,374941	-84.075112	1180 Leauin Mill Rd. Locust Gro. Land Application System
Georgia Department of Corrections (Diagnostic & Classification Prison WPCP) Ministers City of (Ministers WICCS)	GA1020245 GA1040024	Jackson	Butts	Northeast District - Athens Octrulgee	Individual State Issued Permit (I. Land Application System Municipal Individual State Issued Exempt II. I and Application System Municipal	State Government In Effect Musicipal or Water District In Effect	2020-05-27	2020-06-01	2025-05-31	4957	4957	0.40	33.217939 37.954174	-84.052213 -83.260053	2978 Highway 36 Wilackson, G. Land Application System Milehaws C7 Michigan Georgia I and Application System Debreatment
Carroll County School District IMs. Zion Middle School WPCP1	GAG278108	Mt. Zion	Wikinson	Wastewater Regulatory Progray Taliagogua	General Permit Covered Facility General Subsurface Municipal	School District in Effect	2020-01-15	2022-05-05	2025-01-31	4952		0.4	22,627769	-85.194183	132 Easle Drive, Mt. Zon, Geor General Subsurface
Survise Dainy, Inc	GAG940021	Estonton	Putnam	Northeast District - Athens Oconee	General Permit Covered Facility General LAG AFO I> 2000 AUI Industrial	Animal Feeding Operation In Effect	2019-02-11	2029-06-01	2024-09-31	0241	0241		33.385583	-83.366587	157 Bethel Church Rd, Estortox Animal Feeding Operations (NPDIS), General LAS AFO (> 1000 AU)
Hendley Properties (Planters Row Phase 2 WPCP) BASF Corporation (R-MINES)	GAG278088 GA0050288	Statesboro Teomsboro	Bulloch Wilkinson	Coastal District - Brunswick Ogeochee Wastewater Resulatory Progra Occuree	General Permit Covered Facility General Subsurface Municipal NPDES Individual Permit NPDES Industrial	Privately Owned Facility in Effect Corporation in Effect	2020-01-15 2020-12-09	2020-02-01 2021-01-01	2025-01-31 2025-12-31	4952	4952 1455	0.046	32.387838 32.838147	-81.758872 -83.041553	Planter Row, Harville Road, Str. General Subsurface Buckhorn Lake Road Compton: NPOCS
BASF Corporation (R-MINES) Greenbriar Sand	GA0050288 GAG100031	Teomsbere Madison	Wikinson Greene	Northeast District - Athens Oconee	General Permit Covered Facility General Sand and Gravel Industrial	Corporation In Effect	2020-12-09 2020-07-14	2020-09-01	2025-12-31 2025-08-31	1655 1642	1412	5	32.838147 33.630112	-83.308442	1840 CM Copeland RdMadison General Sand and Gravel
Milky Way Dairy	GAG920057	Waynesboro	Burke	East Central District - Augusta Savannah	General Permit Covered Facility General LAS AFO (300 to 1000) Industrial	Animal Feeding Operation in Effect	2019-02-11	2029-04-01	2024-03-31	0241	0241		23.194700	-82.031200	902 Rosier RoadWavnesboro. G Animal Feeding Operations (NFOES), General LAS AFO (900 to 1000 AU)
Georgia Stone Products, LLC (Jefferson Quarry)	GAG300003	Jefferson	Jackson	Northeast District - Athens Oconee	General Permit Covered Facility Mining and Processing Facilities Industrial	Privately Owned Facility in Effect	2021-08-01	2021-08-01	2026-07-31	1423	1423		34.138012	-83.639720	360 Cuarry Road, Jefferson, Ge. Mining and Processing Facilities

Letter of Intent Exhibit "C" November 16, 2022 Email from Mark Moore to Ned Butler

Ned Butler

From: City Mayor <mayor@cityofwalnutgrove.com>
Sent: Wednesday, November 16, 2022 3:47 PM

To: Ned Butler

Cc: Jimmy Parker; Joe Walter

Subject: RE: Follow up to the meeting on Diamond Creek

Good afternoon Ned,

Just to recap our meeting, The City of Walnut Grove currently has enough capacity to accommodate up to 35 homes. The plan is to expand our capacity to accommodate another 50,000 gpd to 60,000 gpd by summer of 2023. This will give us the additional capacity to accommodate another 150 homes, totaling 185 homes for your project. Since the new water saving requirement are constantly being updated we may be able to accommodate more sewer flow with our current system. We will need a sewer capacity requirements and time schedule on your project from Reliant Homes to make a final recommendation.

Our current ordinance will only allow a minimum of a 5 acre lot with a 3000 sqft heated space to qualify for a septic system.

I hope this answers your questions,

Mark Moore Mayor



City of Walnut Grove 770-787-0046 Mobile: 678-983-9323

2581 Leone Avenue Loganville, GA 30052 www.CityOfWalnutGrove.com

Letter of Intent Exhibit "D" January 17, 2023 Email from Mark Moore to Ned Butler

From: City Mayor <mayor@cityofwalnutgrove.com>

Sent: Tuesday, January 17, 2023 5:11 PM

To: Ned Butler < nbutler@relianthomes.com >; City Clerk < cityclerk@cityofwalnutgrove.com >

Subject: RE: Follow up to the meeting on Diamond Creek

Good afternoon Ned,

The City of Walnut Grove currently has 10,500 gpd, or to my understanding, utilizing the 210 to 250 per home, enough capacity to accommodate between 42 to 50 homes. We have currently have 100 home in service and 50 homes that the taps have been purchased. We do have the right to purchase back the taps if needed. The plan is to expand our capacity to accommodate another 50,000 gpd to 60,000 gpd by summer of 2023. Since the new water saving requirement are constantly being updated we may be able to accommodate more sewer flow with our current system. We will need a sewer capacity requirements and time schedule on your project from Reliant Homes to make a final recommendation.

Our current ordinance will only allow a minimum of a 5 acre lot with a 3000 sqft heated space to qualify for a septic system.

I hope this answers your questions,

Mark Moore Mayor



City of Walnut Grove 770-787-0046 Mobile: 678-983-9323

2581 Leone Avenue Loganville, GA 30052 www.CityOfWalnutGrove.com

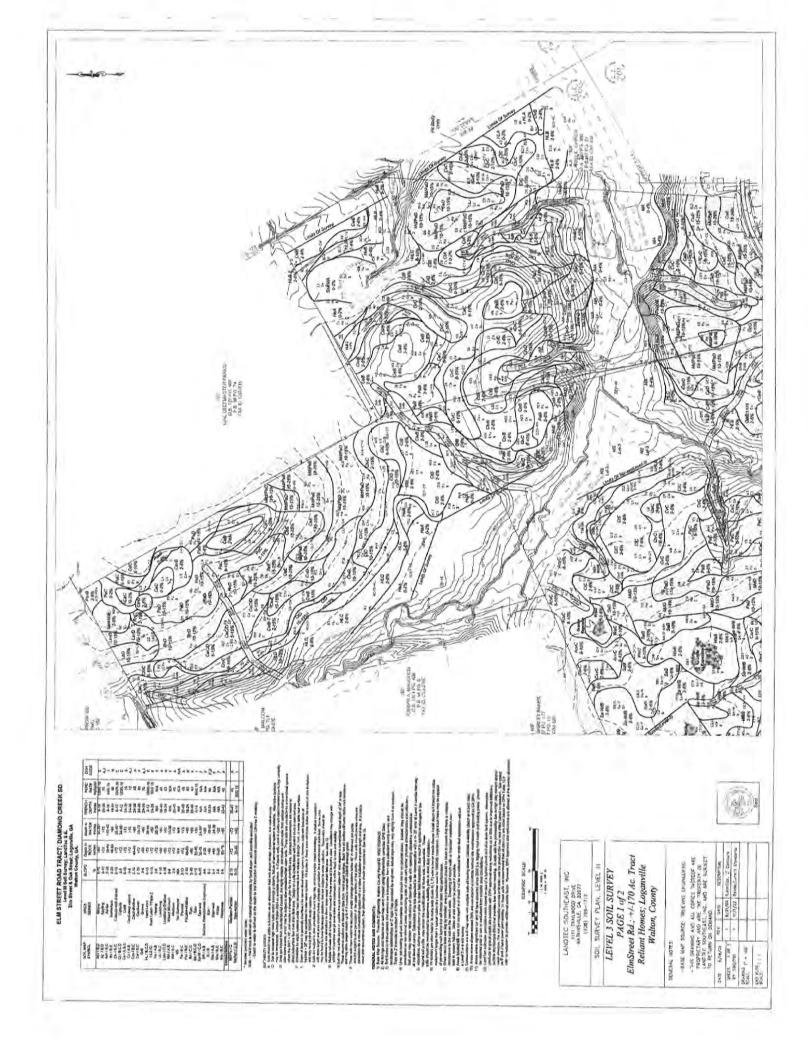
Letter of Intent Exhibit "E" 2023 City Budget

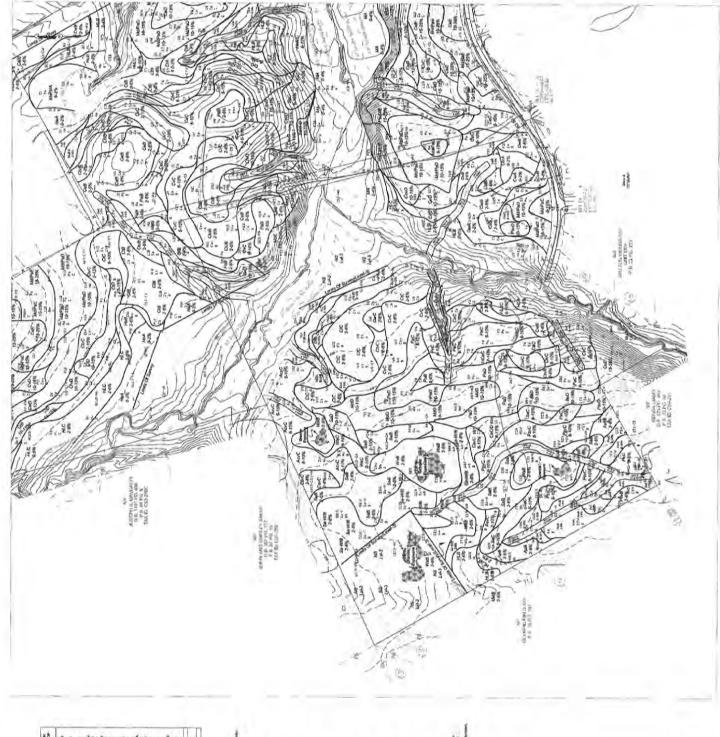
City of Walnut Grove FY 2022-2023 GENERAL FUND BUDGET July 2022 - June 2023

Internal	1101 - Legislative 1401 - Electrons 1501 - Ad	ministration	2651 - Municipal Court 4201 -	4201 - Public Works 4300 - Wastewater Treatment	nent 4501 - Solid Waste	6101 - Parks & Recreation	6501 - Library 74	7451 - Code Enforcement	Total
31,1906 Property Taxes		\$ 210,000,00							\$ 210,000,00
31.1310 Title Ad Valorem - TAVT									
31,1315 Motor Vehicle Tax		2,500.00							2,500.00
31.1340 Intangible Tax		6,000,00							6,000.00
31.1600 Real Estate Transfer Tax		1,250,00							1,250.00
31.1716 Franchise Tax - Electric		60,000,00							60,000,00
31.1738 Franchise Tax - Gas		3,000.00							3,000,00
31,1750 Franchise Tax - Cable		9,000.00							9,000.00
31,1760 Franchise Tax - Telephone		2,500,00							2,500.00
31.3100 Local Option Sales Tax		220,000,00							220,000,00
31.4200 Alcohol Excise Tax		90,000,00							80,000,00
31.6200 Insurance Premium Tax		105,000,00							105,000,00
31.8000 Other Taxes		200,000							200.00
31.9606 Penalties and Interest on Delinquent Taxes		000							00'0
32.1110 Alcohol Licenses - Beer		1,250,00	4						1,250,00
32.1126 Alcohof Licenses - Wine		1,000,00							1,000.00
32.1136 Alcohol Licenses - Liquor		3,400,00							3,400.00
32,1200 Business License		10,000.00							10,000.00
32.2200 Building Permits and inspections		00'000'05						0.00	50,000.00
32.2990 Other Permits		500.00							506.00
34.1910 Election Qualifying Fee		00'0							d,50
34,7000 Recreation Income		0.00				5,000,00			5,000.00
34.9999 Other Charges		0,00	850.00			000			850,00
35.1000 Fines and Forfeltures		0,00	35,000.00						35,000,00
35,1026 Court Fees - Other		00'0	1,500.00						1,500.00
36,1000 Interest Revenue		000	200.000						200.00
36.9999 Miscellanecus Revenue		00'0		000		000			00'0
37,100 Contribution Bacteris Eural Balancia		000	1	0.00		1,000,00			1,000,00
AND DESCRIPTION OF THE PROPERTY OF THE PROPERT		locupor on	_	_,					100,000,00
Total Income	\$ 000 \$	0.00 \$, 905,900,00 \$	17,650,00 \$	0.06 5	0,00 \$ 0.00	5 6,090,00	\$ 6.00 \$	0.00	\$ 949,750,00
Expenses				-					
51.1100 Salaries and Wages	00'000'9	62,500,00	000	106,000,00				0.00	196,900.00
51,2100 Group Insurance	00'0	8,450,00		12,690.00					21,000,00
51.2280 Payroll Taxes - Social Security	200'00	200003		2,000.00				0,00	11,500.00
51.2210 Payroll Taxes - Medicare	150.00	1,500.00		1,500.00					3,150.00
51,2215 Paymill Taxes - Federal Unemployment	100.00	100,00		100.00					300.00
51,2220 Payroll Taxes - State Unemployment	250.00	2,000.00		2,000 00					4,250.00
51.2400 Retrement Contributions		000	2000.00						2,000,000
S2 1310 II Sandow		7 000 000	og temte	to the c			1		00 000 00
52 2110 Solid Waste Collection		000		90.0	95,000,00			000	85,000,00
52.2200 Repairs and Maintenance		2,000.00		10,000,00		000	000	000	15,000,00
\$2 2210 Repairs and Maintenance - Vehicles		00'0		15,000,00				00'0	15,000,00
52,2220 Repairs and Maintenance - Streets, Roads and Bridges		000		10,000,00					10,000.00
52,2240 Professional Services	000	15,000.00	00'005	2000				35,000.00	50,500.00
S2 2241 Professional Services - Engineering		29,000.00		25,000.00	000	10,000.01		00'0	95,000.00
52.2242 Professional Services - Accounting		35,000.00	000						35,000.00
52.2243 Professional Services - Légal		46,000.00	11,000.00						51,000.00
S2.7244 Professional Services - Security		1,500,00		200,000					2,000.00
52.2250 Facility and Grounds Maintenance		1,000,00		8,500.00		2,590.00	2,000,00		15,000.00
Sea makes and a feet of									

52.3200 Communications - Telephone			8,800.00		1,500.00				200,000	20,000,00
S2.3200 Communications - TelephoneWire			200.00		200.00					1,000.00
52,3300 Advertising		00'0	2,500.00		00'0			2,500.00		5,000.00
\$2,3500 Travel	1,000.00		200.00							1,500.00
S2.3800 Dues and Ites	2,000.00		1,000,00							3,000.00
52,3610 Bank Charges			750.00	1						750.00
52.3760 Training and Education	00 005/\$1		3,000.00		1,500.00				0,00	20,000.00
52,3859 Confract Labor			5,000.00							5,000.00
52,3900 Other Expenses			1,000.00	2,500.00			2.1		00'0	3,500.00
53.1100 Cleaning Supplies			450.00		20.00					200,00
53.1110 Office Supplies			3,600,00		000					3,800.00
S1.1115 Pavillon Rental Expenses			0.00		00'005			150.00		920,00
53.1126 Postage			1.000.90							1,000.00
53,1130 General Supplies - Other			1,500.00		1,000.00			500.00		3,000.00
53, 1140 Community Support Events			1,000,00		000			4,000,00		5,000.00
S3.1210 UNINIes - Water			900,000		750.00			250,00		1,500.00
53.1229 USIRies - Ges			1,000.00							1,000.00
53,1230 Utilifies - Electricity			25,000,00	000	5,000.00		00'0	5,000,00		35,000.00
S3.1270 Gas, Oil, Diesal			000		10,000.00				0.00	10,000.00
53,9999 Miscellaneous Expenditures			1,000.00		1,500.00					2,500.00
S4.1000 Property			00'9		090					0.00
54.1400 Capital outlay - Roads Streets and Bridges			000		13,000.00					13,000,00
54,2500 Equipment			500.00		3,000.00					3,500,00
54.2600 New Construction			000		70,000.00					70,000.00
57,1000 Other Business Expenses			500.00							200,000
57,3000 Library								50,000,00	00	60,000,00
57.3306 Peace Officer Annuity/Benefit Fund				2,590.00						2,500,00
57,332¢ Crime Lab Fees				20,00						50,00
57.3340 Drivers Edifraining Fund				80.00						50.00
57.3376 Drug Abuse Treatment and Education				1,750.00						1,750.00
57.3375 County Juli Fund				2,000,00						2,000,00
57.3380 Peace Officer - Prosecutor's Fund				1,500.00						1,500.00
57.3385 Local Victim Assist. Fund				1,500,00						1,500.00
57,3396 GA Crime Victims Assist. Program				200.00						500.00
57.3391 Peace Officer - Prosecution Indigent Fund				3,500.00						3,500,00
57 1192 Shariff's Refinement Fund of GA				200.00						500.00
57.3393 GSCCCA Payouts				6,000.00			200			6,000,00
57.4000 Walton County Board of Commissioners				00'0						00'0
58.1000 Debt Service - Principal (Library and Sewer)			0.00			24,000.00		36,000.00	00	60,000,00
58 2000 Debt Service - Inferest			00'0							0.00
Transfers In (Out)			00'0	0,00						0.00
				1 VY 950 VV	* *** ***	4 444444	-			15 con no. 1 040 350 00

Letter of Intent Exhibit "F" 2005 and 2022 Soil Reports





March 1992 September 1992 September

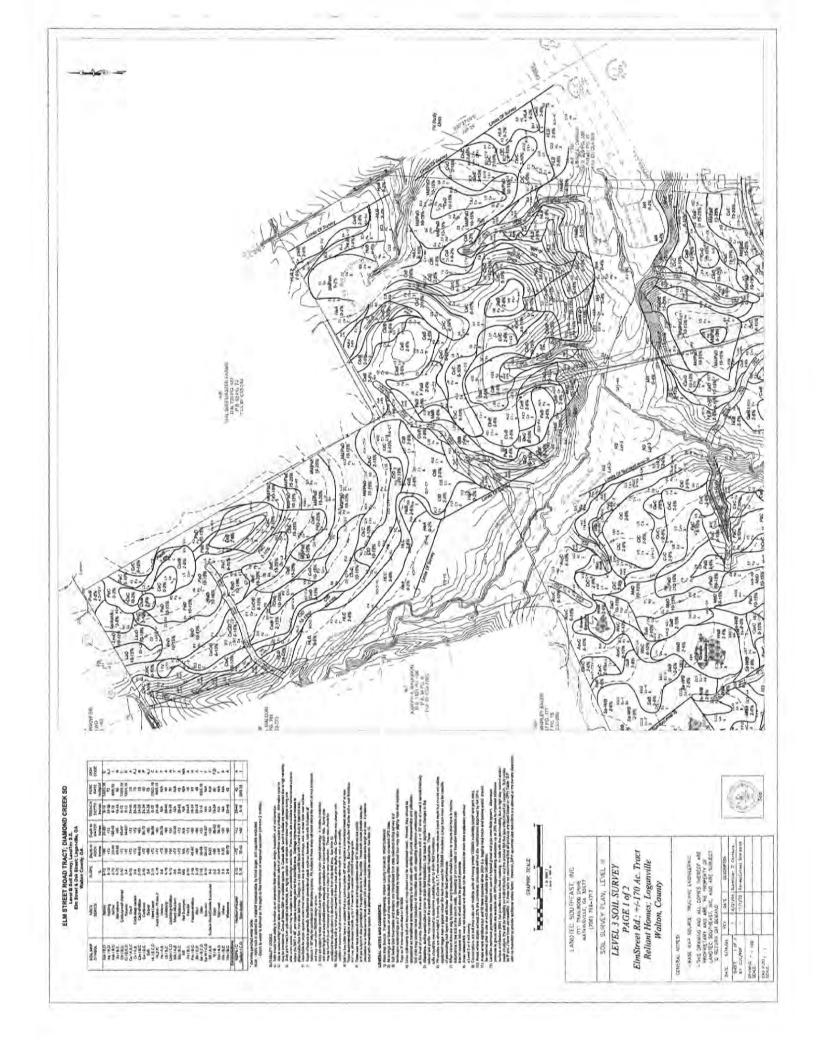
Divine Colors of the Colors of

ELM STREET ROAD TRACT; DIAMOND CREEK SD
LANEIB SOII SERVIC LONGING, QA
EIN STROIT & CAIR STRUCT LOGARMIN, QA



*	ğ	27.0	MALESCALE SAN
10	-3:	softt)s	Samuel T Comme
	-	DOM:	Some Person Transfers
3			

19 (0)	AND TEC SOUT FAST, INC. 1117 TRAINED DING AN INISHLE, GA SKITT (708) 789-1717	SOIL SURVEY PLAN, LEVEL III	LEVEL 3 SOIL SURVEY PAGE 2 of 2 ElmStreet Rd., +1.770 Ac. Tract	Reliant Homes; Loganville Walton, County		UNCE. TRUENNE ENGMEERING	PIES DRAWNG AND ALL COPES THEREOF AND TOOPHICITIES AND THE THE PROPERTY OF LAND TO SOLDHEST, INC. AND ARE SIGNED TO ATTACK OF DEMAND.	TX SAT BESTEVAN	1 sittifes Secretary T Commen	TOWN SOME STREET, THE PERSON		
	TCAN3.	US JOS	LEVEL F	Reliant	(ENERAL NOTE)	COS SALE SOUR	- PHS DRAWNG PROPECTARY LAND TC SQ. TO ACCASE OF	BATE - 5/15/19	Cart : 07.7	1	AS THE THE	COE PLAN



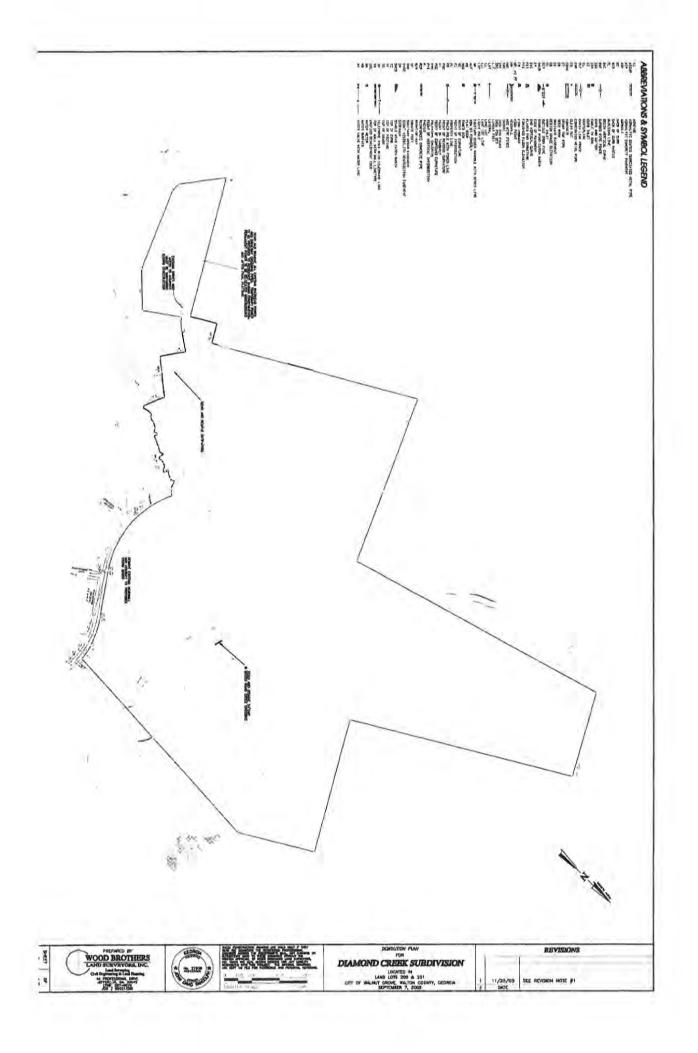
100

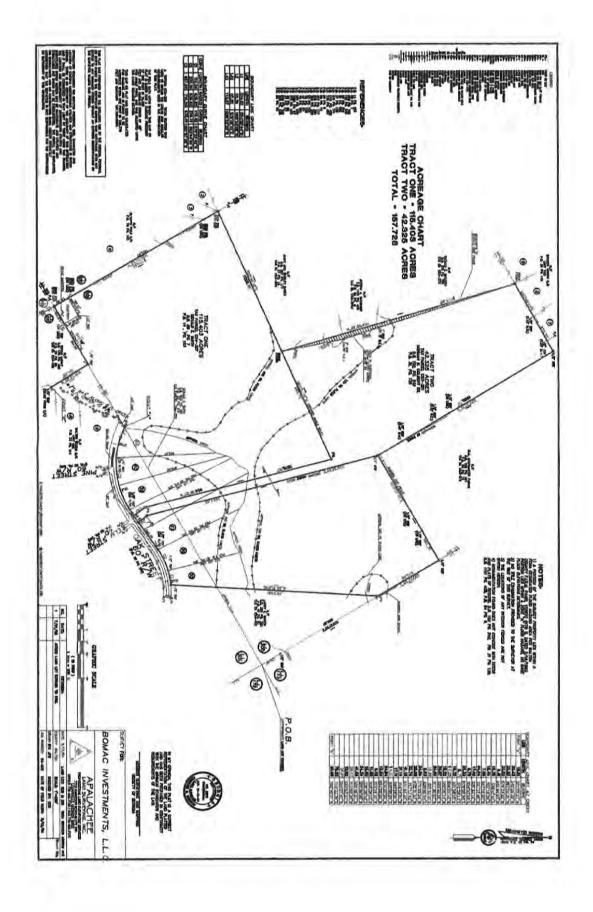
SECURIO DE CONTROL DE

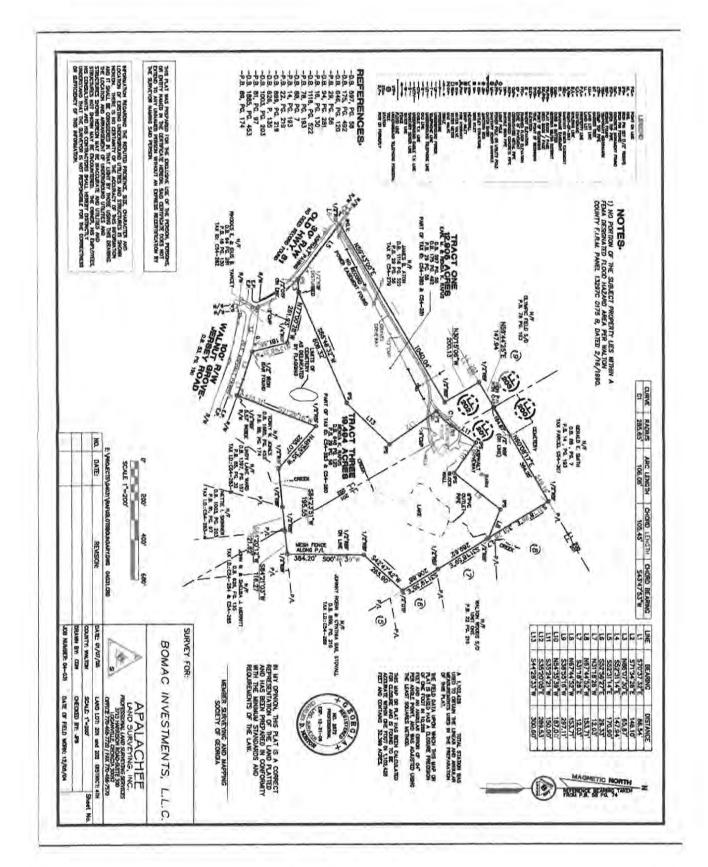
ELM STREET ROAD TRACT; DIAMOND GREEK SD.
Lavel Bod Bovey, Lagring, E.
En Street & Oak Street, Lagrings, GA

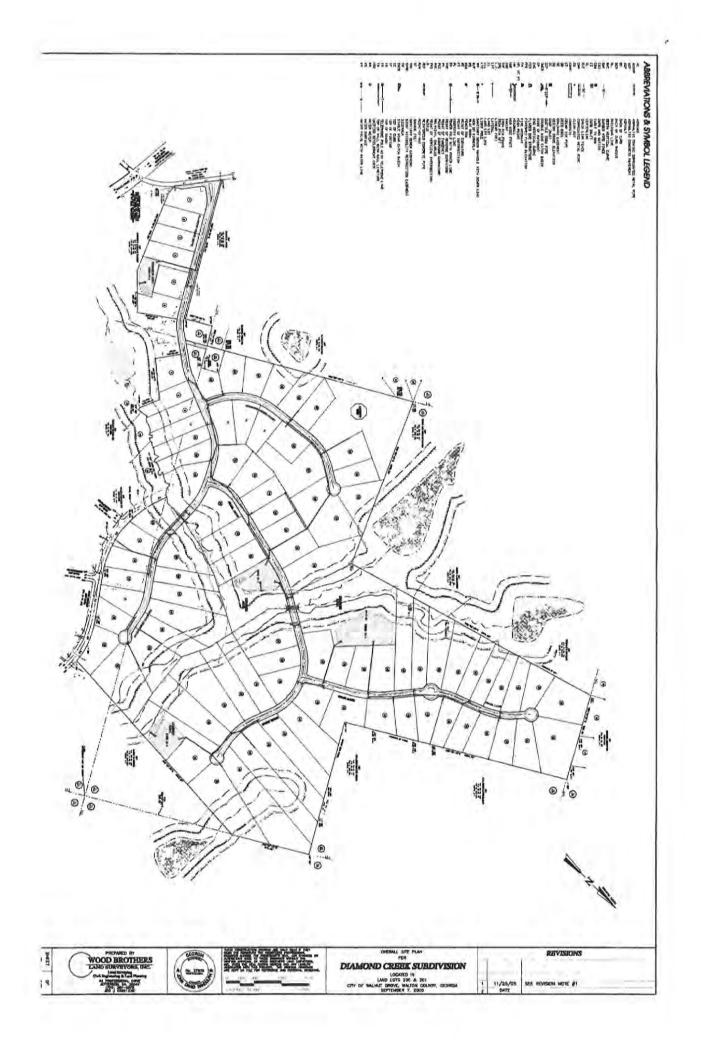


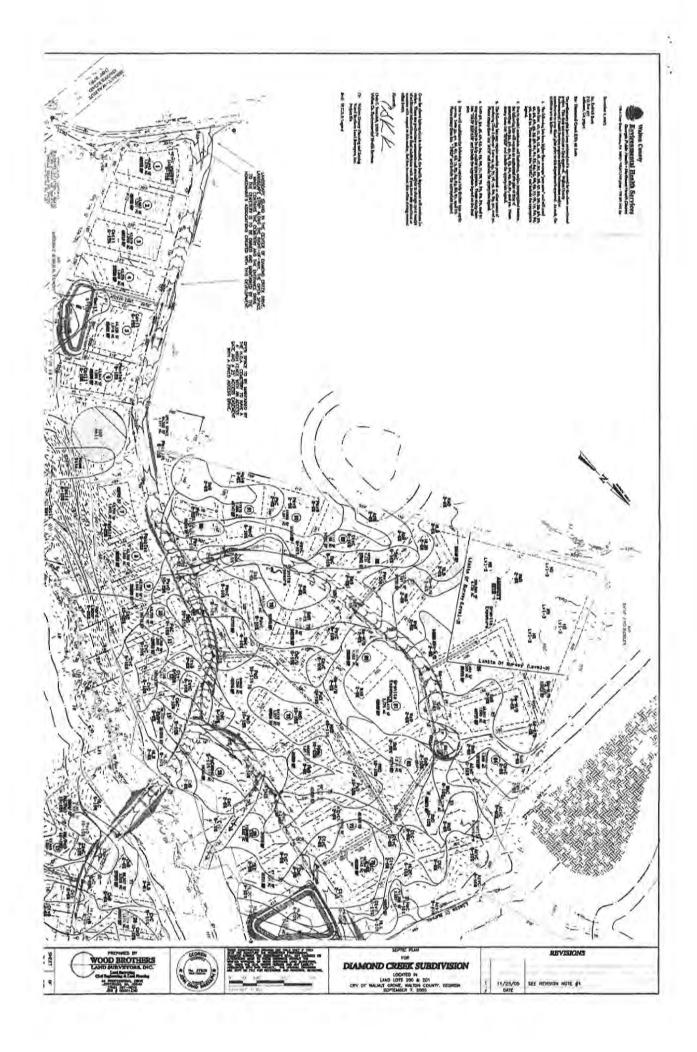
			1			1	-			1	1
7	SURVEY PLAN, LEVEL UI	LEVEL 3 SOIL SURVEY PAGE 2 of 2 ElmStreet Rd.; +(-170 Ac. Tract Reliant Homes; Loganville Walton, County		TRUENNE ENCHEENIG	ALL COPIES SHORTOF AND PET SIE PROPERTY OF INC. AND AND SUBJECT (40).	1007/86/201	HALLER SAMON & CHARGO	T/1/12 Send Green Stands			
(706) 759-1717	F PLAN	VEL 3 SOIL SUR PAGE 2 of 2 eest Rd.; +/-170 A amt Homes; Logar Walton, Coumty			32.0	242	4/2//24	2700			
(70E)	SURVE	L3S PAG Rd, Hom		SOURCE	NE AND A PY AND A POUTSEAS COLDEN	A.54	13				
The state of the s	5 705	LEVE EimStreee Reliam B	SEMERAL MOTES	-BASE NAF SOURCE	PRESPECTANT AND A CANDISC SOUTHERS OF DEBASE	ALT: 5/16/20.	1000	3	SAME P - 10c	Seat Action	

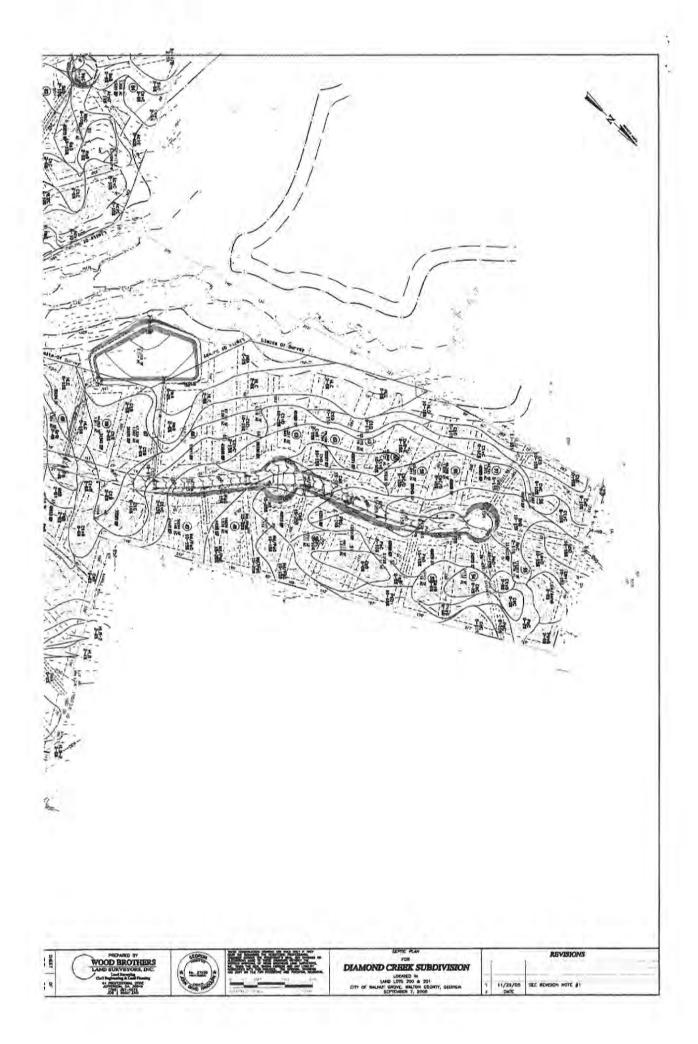


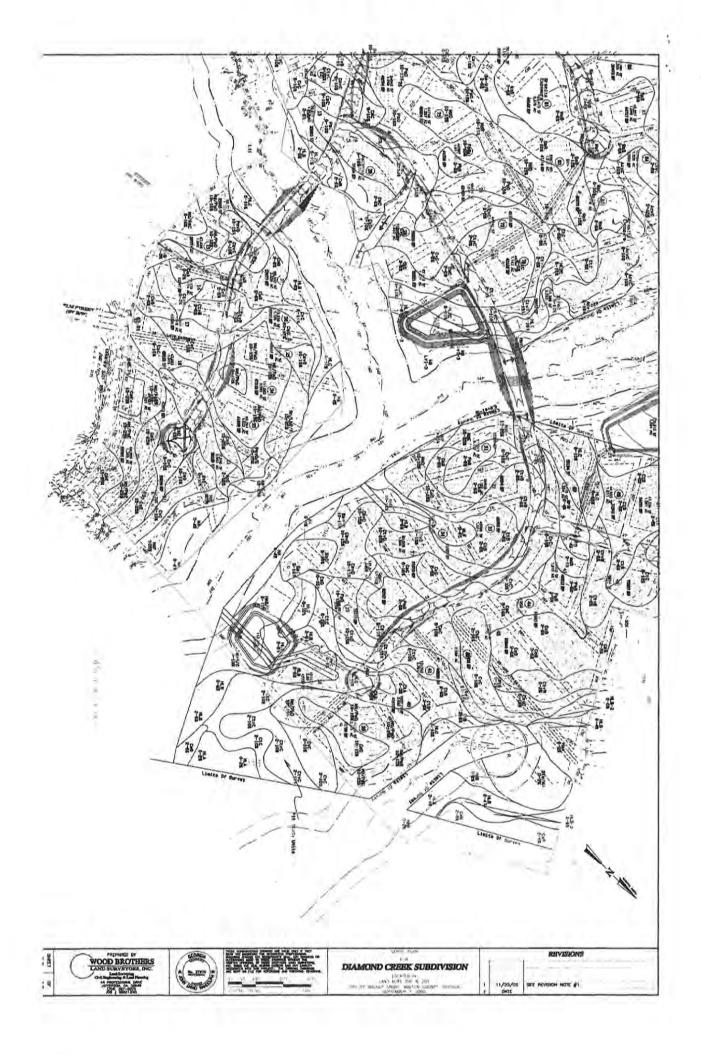


















WOOD BROTHERS
LAND BURVEYORS, INC.
Lond Burveyors,







REVISIONS

Letter of Intent Exhibit "G" December 2, 2005 Preliminary Approval letter from Walton County Enviro Health Dept



126-A Court Street * Monroe, GA 30655 * 770.267.1430 phone * 770.267.1451 (ex.

December 2, 2005

Mr. Kedrick Scott P.O. Box 477 Jefferson, GA 30549

Re: Diamond Creek S/D; 92 Lots

The preliminary plat has been reviewed and is approved for the above-mentioned project. This does not constitute a final approval. Walton County Environmental Health Services requires additional information and/or amendments to your final plat prior to this department's approval. As such, the additions are as follows.

- The following lots have higher than average "perc rates" and will need extra line: 10, 11, 12, 13, 14, 16, 17, 21, 22, 26, 27, 29, 30, 35, 36, 37, 41, 42, 46, 53, 55, 56, 60, 61, 63, 64, 65, 66, 69, 77, 78, 79, 80, 89, 90, and 91. Please stamp these lots "HPEL" and include the appropriate legend.
- 2. Due to spatial constraints, soil limitations, and/or topographical features, the following lots will require an engineered site plan at time of permitting: Lots 34, 38, 41, 64, 65, 66, 69, 80, 81, and 92. Please stamp these lots "SPHD" and include the appropriate legend.
- E. The following lots may require aerobic pretreatment or other means of producing Class I effluent: Lots 14, 53, 77, 78, 79, 80, 89, 90, and 91. Please stamp these lots "ATU" and include the appropriate legend.
- 4. Lots 30, 34, 41, 46, 63, 64, 65, 69, 77, 78, 79, 80, 82, 89, and 91 may require repairs to be drip emitter type systems. Please stamp these lots "DRIP REPAIR" and include the appropriate legend on the final plat.
- 5. Due to soil conditions the following lots require a Drip Emitter type septic system: Lots 33, 40, 66, 67, 68, 71, 83, 84, 85, 86, 87, and 88. Please stamp these lots "DRIP" and include the appropriate legend.

Once the above information is submitted, the health department will continue its review. These are preliminary comments and are subject to change upon receipt of additional information or final subdivision walk. If you have any questions or concerns with respect to this matter, feel free to contact this office during normal office hours.

Sincerely,

Chris G. Kumpick, EHS IV

Walton Co. Environmental Health Services

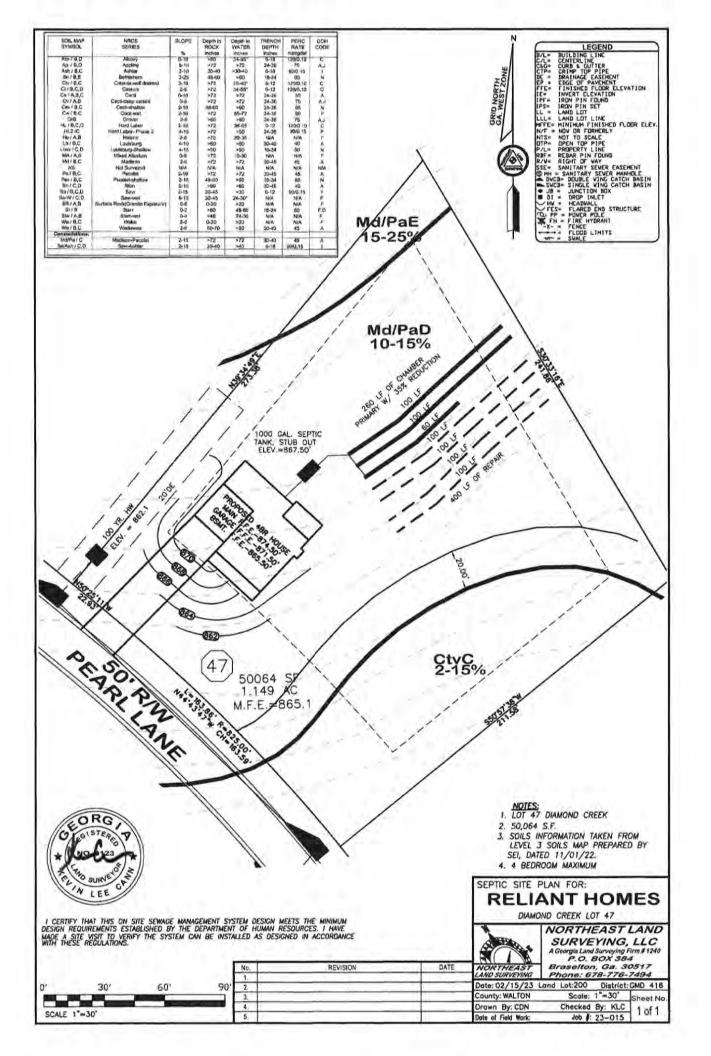
Co: Walton County Planning and Zoning

Wood Brothers Land Surveyors, Inc.

Project file

Encl; W.C.H.D Legend

Letter of Intent Exhibit "H" Representative Septic Lot Plan



From: Don Cannon
To: City Mayor

Subject: Library Trustee Appointments

Date: Friday, June 2, 2023 10:57:48 AM

The following are nominees for appointment to the Walnut Grove Library Board of Trustees, effective July 1, 2023.

Pierre Dupervil

Insurance Co. underwriter, 2 children – Son 5, daughter 4

182 Sandy Creek Dr. Covington, GA 30014-30014-8564 203-552-9195

Pamela Hobbs

Retired LPN, also experience a tape librarian for DeKalb County

2060 Emerald Dr. Loganville, GA 30052 404-863-2823

William B. Oglesby support of Library

550-Greenhill Way Loganville, GA 30052-5583 770-596-79265

Linda Pilgrim - Mayor's Designee

910 Park Street Loganville, Georgia 30052-4409

Vacancy - To Be Named

Re-Appointment: Sarah Tuchscherer

220 Cambridge Dr. Loganville, GA 30052 Retired Firefighter and long time resident of Walnut Grove and

Proposal to prepare the

Walnut Grove City Master Plan



City of Walnut Grove, Georgia March 22, 2023 Proposal Presented by:



March 22, 2023



Don Cannon
Walnut Grove Planning Commission
The City of Walnut Grove
2581 Leone Avenue
Loganville, GA 30052

Dear Mr. Cannon

Thank you for working with me to put together this scope for the Walnut Grove's Master Plan. I enjoyed talking with you and learning more about your city. I love working for communities that are close to home. I live and work up the road in Oconee County and greatly enjoy my ongoing work with the City of Monroe as they implement their ambitious work program. Our part of Georgia is experiencing considerable growth pressure and I am honored to be part of helping prepare our communities for growth. As such, I am delighted to submit this qualifications packet to complete the Master Plan for the City of Walnut Grove.

My name is Marilyn Hall. In 2005, I left a large consulting firm and started Hall Consulting, Inc. so that I could focus on planning for a small cities and rural areas. If selected I would be your project manager and primary contact. Bobby Sills, AICP, EIT is the founder of Nelsnick Enterprises, Inc. Mr. Sills specializes in Transportation Planning, Capital Improvements, Public Finance and GIS. The Hall and Nelsnick Team has more than fifteen years of working together creating great plans. In 2008, our plan for Moreland, Georgia won the American Planning Association's John Keller Award for Outstanding Planning Initiative for a Small Town or Rural Area.

We are thrilled to welcome the Maypop Collaborative (Maypop) to our planning team for the City of Walnut Grove's Master Plan. Melinda (Mel) Cochran Davis, founder of Maypop, is excited to bring her experience to the project. She brings a wealth of experience in trails and park planning and innovative public outreach to our team. Our project team offers a wide scope of planning experience in stakeholder engagement, strategic and capital planning, quantitative research and analysis, and mapping.

With the Hall-Nelsnick-Maypop Team you will be working directly with the owners of the companies, providing the highest level of efficiency and accountability. Also, because of our devotion to a smaller number of select clients, your plan would be among our highest priority. We are excited about working with you.

Sincerely,

Marilyn P. Hall President Hall Consulting, Inc.







Contents

1.QUALIFICATIONS	. 2
HALL CONSULTING, INC.	. 3
MAYPOP COLLABORATIVE	4
NELSNICK ENTERPRISES	. 5
2.KEY TEAM MEMBERS AND THEIR ROLES	6
EXPERIENCE WITH MUNICIPAL PLANS	L3
REFERENCES	L7
3. PROJECT UNDERSTANDING	18
4. PROJECT APPROACH AND PROPOSED SCOPE OF WORK	20
PHASE ONE: PROJECT KICKOFF	21
Public Engagement Philosophy	23
PHASE TWO: PLAN DEVELOPMENT	24
PHASE 3: DEVELOP IMPLEMENTATION PLAN	25
5. PROJECT SCHEDULE	
6.FEE PROPOSAL	27

1. QUALIFICATIONS

Making a plan that works for a local government requires some understanding of how a local government works and what it actually needs. Our team boasts extensive public service across an array of governmental services, including parks and recreation, planning and zoning, and public utilities. We draw upon those professional experiences as we collaborate with municipal clients, ensuring a final plan that is reflective of their unique needs and goals, and creative in its approach to solving problems with often-limited resources.

We have a wide scope of planning experience related to master planning, including stakeholder engagement, capital planning, quantitative research and analysis, policy development, and web-based interactive mapping. With the Hall, Nelsnick, and Maypop Team the City of Walnut Grove will be working directly with the owners of the companies, providing the highest level of efficiency and accountability. Also, because of our devotion to a smaller number of select clients, the City's plan would be among our highest. The combined experience of the three firms is substantial and includes dozens of Comprehensive Plans, multi-use trail network plans, parks and recreation master plans, capital improvements plans, public engagement initiatives, operational assessments, and strategic plans.

Members of the Hall, Maypop, and Nelsnick Team began developing plans together in the early 2000s. Hall and Nelsnick developed the nationally award-winning Comprehensive Plan for the City of Moreland, winning the 2008 John Keller Award for Outstanding Planning Initiative for a Small Town or Rural Area. Maypop's Mel Cochran Davis and Marilyn Hall worked together for more than a decade on capital planning, collaborative project implementation, community engagement, and SPLOST project proposal development for Athens-Clarke County.









HALL CONSULTING, INC

Ms. Marilyn Hall Owner & President 1051 Windbrooke Ct., Suite 4 Watkinsville, GA 30677 706.621.2036 Mhall@hallplanning.com

Years in business: 18

Demonstrating a commitment to a small number of select clients, Hall Consulting has helped 7 clients make great plans in the last 5 years.

SAMPLE LIST OF FORMER
AND/OR CURRENT MUNICIPAL
& COUNTY CLIENTS:

Madison County, GA
City of Monroe, GA
City of Columbus/Muscogee
County, GA
City of Albany, GA
City of Dothan, AL
Athens-Clarke County, GA
Morgan County, GA
Cities of Jefferson, Talmo, and
Arcade, GA
Ware County and the City of
Waycross, GA
City of Moreland, GA
City of Sharpsburg, GA

HALL CONSULTING, INC.

Incorporated in the State of Georgia in 2005, Hall Consulting delivers expert planning and analysis, customized strategic plans, and award-winning comprehensive plans to municipal and county leaders in search of lasting community improvements on behalf of the families they serve. Hall Consulting's experience includes working in rural, suburban, and urban settings, with single jurisdictions, consolidated governments, and multi-jurisdictional bodies.

Hall Consulting offers a variety of products and services to government and utility professionals including urban planning studies and assessments, comprehensive planning services, master planning, capital improvements planning, and expert stakeholder engagement and community involvement activities. Our consulting engagements have included comprehensive plans, housing studies, expert witness testimony, annexation studies, conservation subdivision policies, strategic plans, and ordinance review designed to guide local jurisdictions with decision making.

Hall Consulting has a track record of building successful consulting teams. Team-members are specifically selected to meet the needs of individual clients. The team will be expertly managed. About our team one of our clients proclaimed, "This was the best handled and managed project the Town has contracted for the five years I have been here." (Robin Spradlin, Town of Sharpsburg, GA)

KEY LEADERSHIP:

Marilyn P. Hall, AICP

Ms. Hall has worked in comprehensive and environmental planning since 1997. She developed the award-winning Comprehensive Plan for the City of Moreland, GA. and has been recognized by the American Planning Association as an expert in drought planning and management. Her recent efforts have focused on project management, Comprehensive Planning, capital improvements, ensuring local policies and ordinances are consistent with State and federal requirements, and public engagement and outreach.

As Water Resources Planner for Athens-Clarke County, GA she created and implemented a new innovative water reuse program and helped negotiate the purchase of the Rock Hill Quarry as a future water storage reservoir. She also prepared the utility's long-term capital improvements program totaling \$400M.



CONTACT:

Maypop Collaborative Mel Cochran Davis PO Box 1453 Commerce, GA 706-658-7778

mel@Maypopcollaborative Maypopcollaborative.com





PROJECT HIGHLIGHTS

Athens-Clarke County Leisure Services 2021-2025 Strategic Plan

Leisure Services Listens – A comprehensive online engagement tool.

Developed Athens-Community Corps job readiness program

Secured over \$675,000 in grant funds from state and foundation based grant agencies

MAYPOP COLLABORATIVE

Maypop Collaborative is committed to serving local governments. Our team consists of talented local government veterans who understand its day-to-day challenges: staffing shortages, tough decisions, budget constraints, public outcries, operational challenges, and whatever other obstacles the day brings. In addition, we realize how much influence consultants hold over long-term community decisions, and we are here to make sure you and your community are heard. We approach projects with flexibility and adaptability. We have been there, we understand the value of a community-informed product with longevity, and we are eager to put our knowledge into service. Together, we can do better.

As a boutique consulting firm, we build customized project teams to fit the needs of the work at hand. Our principal and founder, Mel C. Davis has an established reputation for building "dream teams" of high achievers driven by strong public service motivation and long histories of community engagement, collaboration, and problem solving. The Maypop model allows each member to work to their strengths and provide superior deliverables to our clients. As others that have collaborated with us in the past have said "Where there's a Mel, there's a way."

KEY LEADERSHIP:

Melinda Cochran Davis is a "Double Dawg" with a bachelor's degree in Landscape Architecture and a master's degree in Public Administration from the University of Georgia. While a part of the Athens-Clarke County Unified Government (ACCGov), Melinda directed the Planning, Project Management, Budgeting, Maintenance, Marketing, and Development functions of the Leisure Services Department, a multiyear winner of Georgia Recreation and Park Association's Agency of the Year award. During her tenure with Leisure Services, she led multiple planning efforts, including the department's first Strategic Plan, Greenway Network Plan, Park Improvements Plan, and multiple Park Master Plans. She also led the development of new enhanced digital an in person community engagement initiatives that became the model for the rest of ACCGov. Her leadership and collaboration with community members and local appointed boards resulted in Leisure Services securing over \$69 Million of SPLOST funds for improvements and expansion of parks, facilities, and multi-use trails.



NELSNICK ENTERPRISES Mr. Robert Sills, AICP 196 Alps Road, Suite 2-232 Athens, GA 30606 706.340.5479 (p)

<u>bsills@nelsnick.com</u> www.nelsnick.com

Years in business: 18

SAMPLE LIST OF FORMER AND/OR CURRENT MUNICIPAL CLIENTS:

City of Gainesville, GA Roane County, TN Athens-Clarke County, GA City of Winder, GA

Collaborative work with Hall Consulting:

City of Monroe, GA
Madison County, GA
Morgan County and the
Cities of Buckhead, Bostwick,
and Rutledge, GA
State of Texas General Land
Office
Ware County and the City of
Waycross, GA
Cities of Talmo, Arcade and
Jefferson in Jackson County, GA
City of Moreland, GA
City of Sharpsburg, GA
Sandy Springs, GA

NELSNICK ENTERPRISES

Incorporated in the State of Georgia in 2003, Nelsnick Enterprises is a woman-owned small business that provides planning services and instructional solutions for local governments and educational institutions. Nelsnick Enterprises provides consultation services for comprehensive, capital improvement, and financial planning; specific products include comprehensive plans, cost of service and connection fee studies, and cost allocation and rate studies. Nelsnick Enterprises also offers services related to instructional design and is adept at developing public participation plans that educate the community about the comprehensive planning process while gathering meaningful input from residents. It is headquartered in Athens, Georgia and there are no regional offices. Nelsnick Enterprises is comprised of two full time employees, Mr. Robert W. Sills, AICP and Ms. Natasha Barreto, both located in Athens, Georgia and a part-time engineer who works out of a home office in Gainesville.

KEY LEADERSHIP:

Ms. Natasha Barreto, President

Ms. Barreto has served as the President of Nelsnick Enterprises since 2009. Ms. Barreto has extensive experience in analysis of learning needs and systematic development of instruction. She has developed over 100 courses in the areas of criminal justice, healthcare, college accounting, business, psychology, and general education. Ms. Barreto has a strong background in Web-based instructional delivery. Ms. Barreto is the majority owner of the firm and has a master's degree in Instructional Design from the University of Georgia.

Mr. Robert W. Sills, AICP, Principal Planning Consultant

Mr. Sills has 26 years of professional planning experience, which includes collection and analysis of data for various city and public utility planning studies. These include comprehensive plans, storm water, water and sewer rate studies, capital improvements planning, impact fees calculations, revenue sufficiency analysis, water system business plans, connection fee calculations and development of financial planning models. Mr. Sills is a minority owner of the firm, is a certified planner from the American Institute of Certified Planners (AICP) with a master's degree from the School of Architecture and a master's degree from the School of Civil Engineering both from the Georgia Institute of Technology.

2. KEY TEAM MEMBERS AND THEIR ROLES

The Consulting Team consists of three firms that have successfully worked together on a variety of plans in Georgia. Marilyn Hall, AICP of Hall Consulting, Inc. would serve as the team's primary point of contact and project manager. She has more than 20 years of planning and utilities experience throughout Georgia. Bobby Sills, AICP, EIT is the founder of Nelsnick Enterprises, Inc. Bobby specializes in transportation planning, capital improvements, public finance, and GIS. Mel Cochran Davis, with the Maypop Collaborative rounds out the team, bringing experience in planning and digital transformation.

With the Hall, Nelsnick, & Maypop Team we will provide a balanced, focused approach to delivering an implementable Master Plan to Walnut Grove. Our experts will review current conditions in Walnut Grove, Walton County, and the region utilizing their individual professional expertise to recommend strategies, policies, and implementation measures. Their expertise and expected roles are shown below.

CITY OF WALNUT GROVE, GA **Project Oversight** MARILYN HALL, AICP Community Engagement Plan & Strategy Needs & Opportunities Vision & Goals Population and Housing **BOBBY SILLS. AICP** MEL COCHRAN DAVIS **Nelsnick Enterprises** Maypop Collaborative Land Use & Development Engagement & Online Resources Visioning/Community Outreach **Economic Development** Parks, Recreation, Open Space, & Trails Transportation Schools Community Facilities & Infrastructure Intergovernmental Coordination Strategies, policies, & implementation Strategies, policies, & implementation



MARILYN P. HALL, AICP

Owner and Principal, Hall Consulting, Inc.

marilynphall@hallplanning.com

NATIONAL AWARDS

Comprehensive Plan for Moreland, GA won the John Keller Award for Outstanding Planning Initiative for a Small Town or Rural Area (American Planning Association, 2008)

US EPA WaterSense Program 2013-2020 Sustained Excellence Award

City-County Communications & Marketing Association, 3CMA Savvy Awards in 2018 & 2019

EDUCATION

Master of City Planning with emphasis in Environmental Planning Georgia Institute of Technology, Atlanta, Georgia, 1997

Bachelor of Arts in Economics Northwestern University, Evanston, Illinois, 1991 Ms. Hall will serve as project manager for Walnut Grove's Master Plan. She has worked in city and environmental planning since 1997. She is passionate about helping small cities and rural areas maintain their unique charm as they prepare for regional change and growth. Her recent efforts have focused on project management, comprehensive planning, environmental compliance, capital improvements, and public information and engagement. The following is a sampling of projects she has completed that demonstrate her planning expertise.

Projects

- o Historic Overlay District Plan, City if Bainbridge, GA
- Parks and Recreation Master Plan, Dublin, GA
- Principal consultant and project manager working on the Joint Comprehensive Plan for Madison County and the cities of Carlton, Colber, Comer, Danielsville, Hull, and Ila, Georgia.
- o Form Based Codes Education, Monroe, GA
- Principal consultant and project manager working the Comprehensive Plan Monroe, GA.
- o Completed \$400M Capital Improvements Plan for Athens, GA.
- Collaborated with Nelsnick Enterprises on the Comprehensive Plans for Morgan County and the cities of Bostwick, Buckhead, and Rutledge, Georgia.
- Completed the East Albany Neighborhood Revitalization Strategy Area Plan for the City of Albany, GA.
- Principal consultant and project manager working on the Comprehensive Plans for the Cities of Arcade, Jefferson, and Talmo in Jackson County, Georgia.
- Completed the South Columbus Revitalization Strategy for the City of Columbus, GA.
- Principal consultant and project manager for the Comprehensive Plans for the City of Waycross and Ware County, Georgia.
- Responsible for the Community Facilities Element of the Comprehensive Plan for the City of Columbus/Muscogee County, Georgia, and facilitation of several components of the Community Participation Program. (Under subcontract with another firm)
- Served as principal consultant and project manager for the Comprehensive Plan and Capital Improvements Program for the Sharpsburg, Georgia.

Marilyn P. Hall, AICP (cont.)

- Served as principal consultant and project manager for the Comprehensive Plan for the Town of Moreland, Georgia.
- Worked with Jordan, Jones, and Goulding, Inc. on the Comprehensive Plans for Newton County, Georgia and the Cities of Covington, Buford, and Snellville, Georgia.
- Worked with Jordan, Jones, and Goulding, Inc. to assist with the One Henry Comprehensive Plan in Henry County, Georgia. Responsible for writing population, community facilities, and natural and cultural resources components of Community Assessment. Also assisted with visioning and other elements of the Community Participation Program.



HALL CONSULTING, INC., Watkinsville, GA

Owner and principal planner. Planning project management, City master plans, comprehensive planning, urban and utility plans, housing studies, watershed planning, ordinance writing, demographic analysis, environmental program development and management, and outreach and public involvement. (2005 – Present)

UNIFIED GOVERNMENT OF ATHENS-CLARKE COUNTY

Senior Water Resources Planner. Long-term strategist ensuring adequate water supplies: create and manage ACC's innovative, new water reuse program, guide the utility's long term capital improvements program, manage research projects, assist with negotiations, manage the Water Conservation Office team, coordinate interdepartmental efforts, and implement special projects. (2017 – 2021)

UNIFIED GOVERNMENT OF ATHENS-CLARKE COUNTY

Water Conservation Coordinator. Developed the nationally recognized ACC Water Conservation Office team. Created the WCO Internship Program. Planned and evaluated conservation programs. Coordinated efficiency efforts within the Utility and responsible for the Water Loss Program, the Watershed Protection Plan, and special projects. (2009 – 2017)

JORDAN, JONES, & GOULDING

City Planner and Water Utility Consultant Athens, GA (1997-2004)



LEADERSHIP
BOARD MEMBER | GA Planning
Association | 2014 - Present

CLIMATE CHAMPION | American Planning Association | 2020 - Present

CHAIR | Integrated Master Planning Committee | Georgia Association of Water Professionals | July 2020 - Present

BOARD MEMBER | National Water Reuse Association | 2018 -2021

FEATURE PUBLICATIONS

"Promoting Drought Resilience Through Plans and Codes", Zoning Practice, American Planning Association April 2014

Planning and Drought (PAS 547) American Planning Association (contributor) October 2013

"The Cost of Apathy"
The Georgia Operator,
GAWP, Winter 2019, pg. 24-28



MELINDA (MEL) COCHRAN DAVIS

Principal and Founder, MayPop Collaborative mel@Maypopcollaborative.com



YEARS OF EXPERIENCE 19

EDUCATION Master of Public Administration University of Georgia Athens, Georgia, 2018

Bachelor of Landscape Architecture University of Georgia Athens, Georgia, 2003

CERTIFICATIONS
Registered Landscape Architect
Georgia LA 001541

Certified Inclusivity Assessor Inclusive Recreation Resource Center

Strategy Expert Engaging Local Government Leaders

COMMUNITY LEADERSHIP City of Commerce Planning Commission, Member 2017-Present

Cubmaster, Pack 35 2020 -Present

Chair, Commerce Middle School Parent Teacher Organization 2022-2023 Mel is an accomplished executive level leader, with extensive local government knowledge and experience. She will utilize her strong expertise in navigating government processes to help strategize a Master Plan that is implementable. She leads multi-disciplinary teams made up of government officials, residents, and stakeholders to positive outcomes. Highly organized and skilled at developing strategic approaches to resolving challenges to local governments with transparency and in a streamlined fashion. A proven relationship builder across diverse groups of public and private entities, establishing trust through collaboration.

Principal, Maypop Collaborative, Commerce, GA June 2022-Present

Leading project teams for community planning and engagement efforts, including strategic plans master plans, accessibility transition plans, parks and recreation plans, digital transformation, and inclusive community engagement.

Assistant Director, Athens Clarke County Unified Government, Athens, GA, 2018-2022

Leading a department of 74 full time, 95 part time, 147 seasonal, and 103 contract staff with a focus on leading administrative functions of the department with a team of 24 staff covering software administration, project management, planning, maintenance, safety and risk, contracts, management analysis, budgeting, community outreach, public relations, and marketing.

Division Administrator, Athens Clarke County Unified Government, Athens, GA, 2013-2018

Leading the Park Services Division, including planning, maintenance, and project management. Responsible for streamlining operations, increasing transparency, and leading change while maintaining the foundation of department functions and operations.

Facility Supervisor, Athens-Clarke County Unified Government, Athens, GA 2008-2013

Leading daily operations and guiding future development of Greenways and Riverside Parks within the Athens-Clarke County Leisure Services Department. Ensuring proper management and safety of trail and park facilities through collaboration with Athens-Clarke County agencies and community non-profits

Mel Cochran Davis (cont.)

Planner II, Athens Clarke County Unified Government, Athens, GA 2006-2008

Guiding architects, engineers, developers, and residents of Athens-Clarke County through plans review and permitting processes. Reviewing design

submittals for conformance with zoning codes and ordinances. Providing written commentary and reports related to planning issues. Assisted Comprehensive Plan updates and zoning code revisions.

Landscape Architect, USDA Forest Service, Gainesville, GA 2003-2006

Developing and implementing professional designs for recreation areas and trails, including bid packages, construction observation, and final inspections. Assisted with development of the Forest Comprehensive Plan for health, accessibility, and recreation chapters. Served as a Type II Wildland Firefighter

Developed and implemented ACCGov public engagement processes and tools for the SPLOST and TSPLOST programs

Responsible for Online **Engagement for Leisure Services** activities for ACCgov. See example below.

























Leisure Services Listens is a web based communications hub for the Athens-Clarke County Leisure Services Department. Maypop principal, Mel led the team that brought her vision to life. Project pages share information like project descriptions, timelines, budgets, and input opportunities. Storymaps, surveys, and other online engagement tools are available as they go live. Mel has brought this information sharing model to Maypop's community engagement toolbox.

Project Overview:

Momoral Plant is one of Affenter most beloved parks and requires necessary stormwarter infrastructure undetes to ensure faunce generations are sale to anythin community park. A most engineering report on the state of the stormwarter system in the park indicates the fall establish the park foreign the case. The increases in development around the park has resulted with increased stormwarter flow in other park, overloading the point's capacity. The point are foreign are now in a critical situation that requires readiging, are engineering, and significant repairs in order to prevent failure of these stormwarter mitigation components. The ancillary stormwarter pieck junites, basin, and other features are either sitted in, washed out, or have completely failed. As part of the improvements these annotation stormwarter practices and supplied to the proplement of the prop Memorial Park is one of Athens' most beloved parks and re

Athens-Clarke County residents are invited to be part of the process. Stay connected and fearn about project updates, p nput opportunities, and timelines.

What's Next for the Project?

Public input will be received from June 13 - July 10, 2022 to prioritize funding for these proposed projects.

- Saturday, June 18, 2022 11am 2pm at West Broad Farmers Market
- Saturday, June 10, 2002 Final Topin and 19th is the Novel Howert at Holland Youth Sports Complex
 Thursday, June 23, 2022 6:00 7:30 pm at Memorial Park Picnic Stellur #2
 Saturday, June 25, 2022 40em 44:90 em 11:00 a.m. to 12:30 p.m. at At-Fest

LEISURE SERVICES LISTENS : 1/25



ROBERT W. SILLS, AICP Principal Planner, Nelsnick Enterprises bsills@nelsnick.com



EDUCATION

Master of Science School of Civil Engineering Georgia Institute of Technology Atlanta, Georgia, 1995

Master of City Planning School of Architecture Georgia Institute of Technology Atlanta, Georgia, 1995

Bachelor of Arts – Geography Minor Computer Science Rutgers College New Brunswick, New Jersey, 1987

CERTIFICATIONS/ AFFILIATIONS

- American Institute of Certified Planners
- Engineer-in-Training,
- American Planning Association,
- Georgia Planning Association,
- Georgia Association of Water Professionals

Mr. Sills has 26 years of professional experience, which includes collection and analysis of data for various city and public utility planning studies. He will lead the Capital Improvements and Infrastructure aspects of the Master Plan. These include comprehensive plans, storm water, water and sewer rate studies, capital improvements planning, impact fees calculations, revenue sufficiency analysis, water system business plans, connection fee calculations and development of financial planning models.

Employment History

Nelsnick Enterprises Incorporated Senior Planner September 2003 - Present

Jordan, Jones & Goulding Inc.
Urban Planner/Engineer/Project Manager
July 1995 – September 2003

Relevant Projects

- Comprehensive Plan for Monroe, Georgia Project include attending public meetings, development of plan elements per DCA specifications and relevant mapping.
- Comprehensive Plan for Morgan County, Georgia Project include separate stand-alone plans for the City of Rutledge, Bostwick and Buckhead. Project included complete planning process from Community Participation Program to adoption of plans.
- Developed Comprehensive Plans for the Quad City Planning Authority which included City of Talmo, City of Jefferson and City of Arcade, Georgia. Project included complete planning process from Community Participation Program to adoption of plans.
- Prepared Comprehensive Plan for the Town of Sharpsburg, Georgia and the Town of Moreland, Georgia.
- Developed a methodology for calculating school, water and sewer, and road impact fees, York County, South Carolina.

Bobby Sills - Continued

- Prepared population projections, water and sewer consumption projections, and cost estimates for various water supply options for the Long-Term Water Resource Plan, Glynn County, Georgia.
- o Completed a Concept Report for the City of Cartersville,
- o Georgia Main Street Transportation Enhancement.
- Updated the Land Use element of the Cartersville Comprehensive Plan for the City of Cartersville, Georgia.
- Wrote ordinances and created a Land Use Plan for Roane County, Tennessee.
- Managed the data entry of over 50 miles of surveyed sewer trunk line. Developed data entry forms in Microsoft Access, converted data, created scripts in ArcView GIS Avenue for manipulation of graphic and attribute data, and provided reports and maps. Survey included a surface reconnaissance for delineating wetlands, stream crossing, general conditions of manholes, clearing requirements, and manhole raising requirements, Fulton County, Georgia.

CONFERENCE/WORKSHOP SESSIONS

"Water Stewardship Act," Valdosta, Georgia

"Rural Highway Bypass: Impacts and Mediation," Savannah, Georgia

"Water Conservation Pricing," Gwinnett County, Georgia

"Righteous Rate Making," Tifton and Savannah, Georgia

"Water and Sewer Rate Setting," Marietta, Georgia

"Capital Improvements Planning," Madison, Wisconsin



EXPERIENCE WITH MUNICIPAL PLANS

Comprehensive Plan for the City of Monroe, GA, Adopted June 2022

Contact: Logan Propes, City Administrator

Phone: 770-267-7536

Email: lpropes@monroega.gov

The Hall and Nelsnick team recently completed the Comprehensive Plan for the City of Monroe, GA. The City of Monroe is located in Walton County, approximately 40 miles east of Atlanta along US 78. Walton County is a historically rural area that has experienced significant growth pressure from metropolitan Atlanta in recent years. As its county seat and its largest city, these pressures have begun to be felt in Monroe, especially along the city's western side. Over the last decade the City of Monroe has developed and implemented a variety of plans. This Comprehensive Plan Update built upon those plans. Many of the plans being implemented by the city focus on downtown and adjacent areas. The *Town Center LCI* is perhaps the most important. It serves as the starting point for most of the City's efforts to preserve and redevelop its central business district.

Public engagement and input were the cornerstone of the successful comprehensive planning process in Monroe. The City kicked off the process by laying out the foundation in a Community Engagement Plan. The plan was introduced to the City Council at a work session on December 7, 2021. The project website was launched at the project kick off and provided meeting content and planning documents to the public throughout the life of the project. The website housed the online survey, visual preference survey, and meeting materials. The online survey asked a series of questions about the community and the vision for the future. Almost 300 people completed the online survey. The Steering Committee distributed flyers for public meetings and the Consultant team provided social media content for the City to utilize.



Oconee Rivers Greenway Network Plan Athens-Clarke County, GA (2013-2022)

Following years of incremental planning of segments of the Oconee Rivers Greenway system, Maypop's Mel Cochran Davis initiated a comprehensive update to those plans, drawing them together into a single vision for the county's trail system. The new plan resulted in a consistent approach to identifying corridors of interest in the watershed and prioritizing land acquisition and multi-use trail development. This framework has informed the construction of several miles of new trails, establishment of the first water trails on the Middle and North Oconee Rivers. To date, the plan has generated over \$45 million in SPLOST and TSPLOST funding as well as over \$300,000 in operational funds.

As Greenway Coordinator, and later Administrator for the Leisure Service Department's Park Services Division, Mel Cochran Davis led public engagement for the effort, which involved numerous public engagement sessions with citizens and landowners throughout the county, and consultation with local interest groups. The team also provided project management and design guidance on detailed development of various elements of the trail system and supporting park spaces.



Madison County Joint Comprehensive Plan with the Cities of Carlton, Colbert, Danielsville, and Ila, Transmitted January, 2023

Contact: Todd Higdon, County Chairman

Phone: 706-795-6300

Email: thigdon@madisonco.us

In January of this year, the Hall Consulting Team completed the Joint Comprehensive Plan for Madison County and four of its cities. Madison County is experiencing considerable growth pressure from Athens to the south and from I-85 to the west. In addition to this pressure, the county is struggling to balance the needs of agriculture, multi-generational landowners, business owners, environmentalists, and new residents. The Hall team addressed these challenges through robust public engagement that included more than a dozen public engagement opportunities, a website, surveys, a citizen stakeholder committee, a dozen stakeholder interviews, presentations at public events, and civic group engagements.



Comprehensive Plan for

Morgan County and the Cities of Buckhead, Bostwick, and Rutledge, adopted July 2017

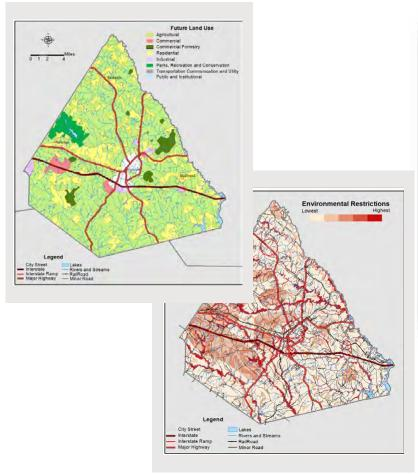
Contact: Chuck Jarrell, Planning & Development Director

Phone: 706-342-4373

Email address: cjarrell@morganga.org

Hall Consulting, Nelsnick Enterprises, and another firm collaborated to produce the Comprehensive Plan for Morgan County, Georgia, including the Cities of Rutledge, Bostwick, and Buckhead. The team developed a community participation plan that included four public kickoff meetings (one per jurisdiction), four visioning workshops, public presentations of drafts, a community-wide survey, stakeholder interviews and informal interviews with the public, steering committee meetings, and assistance with the adoption process in each jurisdiction.

The Consultant Team took an innovative approach for this Comprehensive Plan. Rather than look at the functions, the Plan evaluates the issues. Thus, when the citizens provide concern for retaining the rural beauty of the County or the small-town character of their city, the plan addressed solutions based on land use, community facilities, housing, and intergovernmental cooperation.



The Hall Team goes to where the people are. This photo is of Marilyn Hall gathering public input at a 4th of July event in Madison, GA.

RFFFRFNCFS

Reference 1

Name: City of Monroe, GA

Website: https://www.monroega.com/ Client contact person and title: Logan Propes

Phone: 770-267-7536

Email address: lpropes@monroega.gov

Reference 2

Name: Cities of Jefferson, Arcade, and Talmo, Georgia

Website: https://www.cityofjeffersonga.com/

Client contact person and title: John Ward, Former City Manager for the City of Jefferson, GA

Phone: 828-268-6200

Email address: John.ward@townofboone.net

Reference 3

Name: City of Albany, Georgia

Website: https://www.albanyga.gov/

Client contact person and title: Paul Forgey, Director of Planning & Development Services

Phone: 229-302-1848

Email address: pforgey@albanyga.gov

Reference 4

Name: Columbus/Muscogee County, Georgia Website: https://www.columbusga.gov/planning/

Client contact person and title: Rick Jones, Planning Director

Phone: 706-225-3936

Email address: rjones@columbusga.org

Reference 5

Name: Morgan County, Georgia

Website: https://www.morganga.org/413/Comprehensive-Plan

Client contact person and title: Chuck Jarrell, Planning & Development Director

Phone: 706-342-4373

Email address: cjarrell@morganga.org

3. PROJECT UNDERSTANDING

The City of Walnut Grove is a small town located in Walton Count with a population of around 1,500 people, covering an area of approximately 1.5 square miles. It lies at the crossroads of State Routes 138 and 81. There is significant development pressure for a variety of reasons and there are many changes in the works. The purpose of the Master Plan is to help the city prepare for these changes. The following are three examples of upcoming changes that the plan must address.

First, the Georgia Department of Transportation is expected to install a roundabout aimed at improving traffic flow, reducing congestion, and enhancing safety in the area. Roundabouts are becoming more common in Georgia as a way to manage traffic and reduce the severity of accidents. The roundabout will displace several businesses that provide a significant tax base for the city.



Second, Walton County is building a very large park adjacent to to the City. The new park includes plans for a senior center, community center, tennis courts, skate park, etc. It will draw families from through Walton County.

Thirdly, the city has plans to develop a Town Center on some large parcels of land in the northeast corner of the Route 138 and 81 intersection. This is planned to be a new downtown with a mix of commercial uses and retail with multifamily residential and offices. Plans for the Town Center are being refined by the Northeast Georgia Regional Commission.



The new planned downtown, roundabout, and mega park will have a significant impact on the overall development and growth of the city. To prepare for the impact the Master Plan should address the following:

Land Use: The Master Plan must identify areas for residential, commercial, industrial, and recreational use. The DDA and city can work with developers to ensure that the land is used optimally and in accordance with the city's goals.

Transportation: The Georgia Department of Transportation has plans that will dramatically impact the city. The Master Plan will need to work with the GDOT changes and strive to improve mobility, reduce congestion and pollution, and enhance safety. The Plan could include improving public transportation in partnership with Walton County, pedestrian and bike paths, and roads.

Housing: Housing needs should be determined during the public engagement process. The Downtown Walnut Grove Concept Plan (2006) includes more than a thousand residential units. If the public engagement process calls for it, the Master Plan could focus on creating affordable housing options for low and middle-income residents. The DDA could work with developers to incentivize the construction of such housing.

Economic Development: The Plan must identify economic development opportunities, such as attracting new businesses, encouraging entrepreneurship, and creating jobs. The City and DDA can offer incentives to businesses that contribute to the city's growth and development.

Infrastructure: Walnut Grove must have the infrastructure to support the upcoming changes in land use and population growth. A primary purpose of this Master Plan is to prioritize capital improvements to accommodate change. The master plan can identify areas that require infrastructure improvements, such as water and sewage systems, public facilities, and green spaces.

Community Engagement: Engaging the community in the planning process is essential to ensure that their needs and priorities are addressed and the plan is implemented. The draft scope presented in the following pages elaborates the community engagement process.





4. PROJECT APPROACH AND PROPOSED SCOPE OF WORK

The Walnut Grove City Master Plan must be a partnership with Planning Commission, City Council, Downtown Development Authority (DDA), residents, business owners and other stakeholders. The most important aspect of a community vision is that it originates from the residents, business owners and elected leaders of the community. The consultant team's role is to listen, provide educational opportunities of the process, listen more, present what we hear, and listen again. It is an extremely iterative process requiring significant public participation.

Hall Consulting helped us achieve our goal of making our Comprehensive Plan viable and informative to our citizens. The professionalism of the planning team provided the confidence our plan needed for formulating future goals for our community."

Rick Jones, Planning Director,
 Columbus, Georgia

The final approach and scope of work will be created in collaboration with the City of Walnut Grove. The proposed approach and scope of work on the following pages should be considered a recommended or draft scope.



PHASE ONE: PROJECT KICKOFF

Task 1.1 Initial Meeting:

The Hall team will meet with the local project team, including staff from the City of Walnut Grove, to finalize project expectations, scope of work, and timeline. During this meeting, we will also review and finalize the list of data needs.

Task 1.1 Deliverables: 1) Final Data Needs List

2) Final Scope of Work and Timeline

Task 1.2 Community Tour:

The Hall team will tour the City with a local host to get further acquainted with the city and the local planning environment. This will include discussion with planning staff regarding existing local plans for the city, Walton County, and other entities, institutions, regional agencies, and significant public and private authorities with an impact on the larger planning effort.

Task 1.2 Deliverables:
1) Final Stakeholder List & Contact Information developed in collaboration with the city

Task 1.3 Community Engagement Plan:

The consulting team will develop a Community Engagement Plan (CEP) that outlines techniques and processes that will be used to gather public input. The CEP will include development of a visioning committee, key stakeholders to be contacted, number and schedule for community meetings/public hearings, and other key components for outreach throughout the project. The CEP will include a detailed schedule that includes dates, times, and locations for all participation opportunities, notification methods for outreach, engagement methods to reach diverse constituency, staffing plan, information collection and coordination methodology, steering committee role and strategy, and draft marketing and public presentation materials.



Although the Hall Consulting Team prefers to meet stakeholders in person, meetings can be virtual if needed. (Photo: Marilyn Hall hosts a virtual steering committee meeting in Atlanta, *GA*)

While specific elements of the CEP will be developed in coordination with the client, the consulting team anticipates a plan that includes the following public engagement opportunities:

- One (1) public project kick-off meeting/event outlining public engagement process;
- Two (2) public workshops to include identification of community vision, reformulation of community character area map and narrative, and strategic framework for implementation;
- Three (3) Visioning Committee meetings to be held early the project;
- One (1) Final presentation to the City Planning Commissioners
- One (1) Final presentation to City Council
- o Virtual online engagement opportunities, and

To maximize the effect of public engagement we will combine innovative, industry-leading techniques from multiple disciplines into a methodology uniquely suited to the master planning process in Walnut Grove. The details of the public engagement strategy will be developed in collaboration with city staff. The CEP will be developed according to the principles of our Public Engagement Philosophy outlined on the following page.

Task 1.3 Deliverables

1) Community Engagement Plan that includes education strategies, outreach strategies, workshop details, and timeline of all workshops and meetings.



Public Engagement Philosophy

Identify the Stakeholders

For a successful plan, one must have the right stakeholders at the table from the start, which is why one of our first steps in any client engagement is the identification of stakeholder groups. The stakeholders identified through this exercise are categorized as either primary, secondary, or general, which then determines their level of participation and the means used to reach out to them.

Primary Stakeholders – Essentially the project's steering committee, this group includes all key decision-makers

Secondary Stakeholders – Persons or organizations with experience or perspectives that will provide crucial input into or feedback on the plans

General Stakeholders – Members of the public with a general interest in the project



Public Participation

We understands some stakeholders may need education and other support to be able to participate fully and in a meaningful way. We tailor our public outreach and engagement in a way that facilitates informed discussion and that allows all voices to be heard. Because our process uses three feedback loops, there are opportunities for refinement and course correction throughout the process, rather than a single opening during the public comment period.



Active Listening

When interacting with the public, our team employs active listening techniques to ensure greater accuracy and accountability in the collection of residents' perceptions and comments. Active listening techniques also hold potential for conflict resolution and consensus-building.

Collaborative Review

Before a draft is published for public comment, it is internally reviewed in a collaborative process involving certain key stakeholders. Verification of facts and research ensures the legitimacy of conclusions and findings and provides opportunities for corrections prior to public review.

PHASE TWO: PLAN DEVELOPMENT

<u>Task 2.1 Community Engagement Process:</u> Based on the Community Engagement Plan, the consulting team will gather public input through in person workshops and online. Additional engagement opportunities may include written surveys administered online or in hard copy, focus groups, one-on-one interviews, and any other forms of outreach identified in the CEP. The consulting team will also hold Visioning Committee meetings as part of this Task. The Hall Team will prepare all materials for these meetings, including notices, flyers, and other advertisements, facilitate the meeting process and compile a written summary of each meeting for submission to the City.

Task 2.1 Deliverables:

- 1) All materials used in meetings
- 2) Detailed notes from all meetings

<u>Task 2.2 Current Conditions and Analysis and FLU Update:</u> Concurrently with Task 2.1, the consulting team will undertake a technical review of existing plans including the city's Comprehensive Plan, water and sewer master plans, transportation plans, park plans, other local plans, and other relevant national, regional, and local data sources. This information will provide a background for the community visioning workshops and other public outreach efforts and may consider the following:

- Population and Demographics
- Land Use and Development Character
- Parks & Recreation, including trails
- Community Facilities and Services
- Health and Wellness
- Schools
- Economic Development
- Transportation
- Historic Preservation
- Intergovernmental Coordination
- o Broadband Service
- Water and Sewer Service
- Housing



This was the best handled and managed project the Town has contracted for the five years I have been here."

- Hall and Nelsnick Planning Team Client

An important part of this task will be to update the Future Land Use Map (FLU) so it is consistent with the plans for the new roundabout and other recent changes. The FLU update will be based on public engagement results, input from the Visioning Committee, review of current conditions, and future projections.

Task 2.3 Needs Analysis

The consultant will combine the needs and concerns identified during the public engagement program and the results of Task 2.2. The Visioning Committee, the City, DDA, and others will assist the consultant in prioritizing the needs and concerns based on the vision and values articulated during the public engagement process. From this task, goals and strategies will be developed in Phase 3.

Task 2.3 Deliverable: Community Snapshot and Context of Change Presentation

Analysis of data and information

- Summary of relevant existing plans
- Prioritization needs to be addressed

PHASE 3: DEVELOP IMPLEMENTATION PLAN

Strategies, initiatives, and performance metrics for the goals articulated thus far will be developed in this task as defined below.

Task 3.1 Strategic Goal Setting

The consulting team will develop *Strategic Goals* for the community based on the needs prioritized in Task 2.3, community input, tours and site visits, quantitative research, and other findings. Evaluating and developing these goals will be an important assignment of the Visioning Committee.

Strategic Goals are results oriented, focused on desired outcomes, quantitative with numbers and percentages, easy to interpret, and credible.

Task 3.2 Initiatives and performance measures

The consultant will develop action statements that allocate resources to address goals and strategies from Task 3.1. Initiatives will include a scope, budget, timeline, and *Performance Metrics*. Performance metrics are quantitative indicators put in place to track the progress against stated strategies and initiatives. They are a useful tool for evaluating the success and effectiveness of the city's master plan. The specific measures that Walnut Grove will use will depend on the goals and objectives outlined in previous tasks. (See sidebar for examples)

Task 3.2 Deliverables: Draft documentation of goals, initiatives, and performance metrics.

<u>Task 3.3 Draft Master Plan:</u> The consulting team will hold a public workshop or event and will provide identical content online to present the content of the Draft Plan to residents, business owners, Planning Commission, City Council, and other stakeholders and solicit comments and feedback.

Task 3.3 Deliverables: 1) PPT of Draft Plan Presentation 2) All meeting materials

EXAMPLES OF COMMON PERFORMANCE METRICS

Economic indicators

job growth, business retention, and new business development

Environmental indicators
air quality, water quality, and
the amount of open space or
green infrastructure

Social indicators
public safety, health outcomes,
and access to affordable
housing

Transportation indicators
traffic congestion, public transit
ridership, and the number of
bike lanes or pedestrian paths.

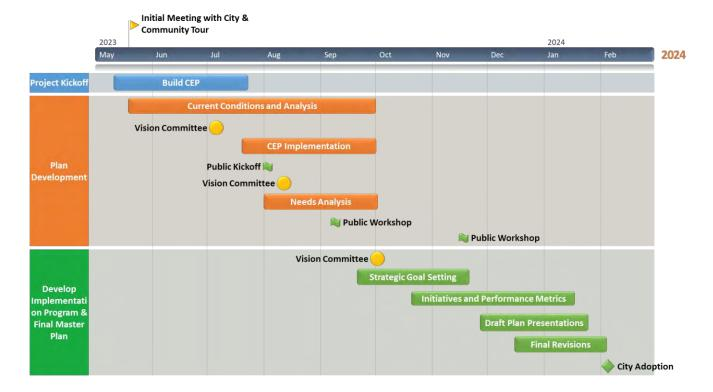
Land use indicators
amount of land used for
residential, commercial, or
industrial purposes, as well as
the availability of affordable
housing.

Civic engagement indicators
voter turnout, participation in
public meetings and forums,
and the amount of community
input gathered during the
planning process.

<u>Task 3.4 Approval and Adoption:</u> After revising the Plan per the input received in Task 3.2, the consulting team will attend a meeting of the Walnut Grove City Council to present the final plan and respond to any questions.

<u>Task 3.5 Submission of Documents:</u> The consulting team will provide digital copies, in both editable format and pdf, and one loose reproducible original of the final plan and all other final printed materials including maps, charts, tables, and photographs.

5. PROJECT SCHEDULE



6. FEE PROPOSAL

The Hall Team proposes to complete the tasks presented above for a total of \$39,551. We propose two Add-Ons to the master plan. The first is a full update to the *Downtown Walnut Grove Master Concept Plan*. The second are detailed, small area character plans that include drawings and descriptions. These would help answer questions like, "What should the entrances to our new downtown look like?" and "How should we transition from the County's mega park to our town?" The Add-On fees assume utilization of the public engagement efforts from Phases 1 and 2 of the Master Plan.

Phase 1	Project Kickoff	\$6,980
Phase 2	Plan Development	\$24,290
Phase 3	Implementation Plan	\$5,700
	Project Management	\$2,081
	Printing and Meeting Supplies	\$500
	Total	\$39,551
	Add-Ons	
	Full update to 2006 Walnut Grove	\$6,000
	Downtown Concept Plan	
	Detail Character Studies with drawings	\$2,000 each